

Final Report v2.0

Biodiversity Assessment for the proposed Delburn Wind Farm, Gippsland, Victoria

Prepared for

Delburn Wind Farm Pty Ltd (OSMI Australia Pty Ltd) March 2020



Ecology and Heritage Partners Pty Ltd

MELBOURNE: 292 Mt Alexander Road, Ascot Vale VIC 3032 GEELONG: 230 Latrobe Terrace, Geelong West Vic 3218 BRISBANE: Level 22, 127 Creek Street, Brisbane QLD 4000 ADELAIDE: 22 Greenhill Road, Wayville SA 5034 CANBERRA: PO Box 6067, O'Connor ACT 2602 SYDNEY: Level 5, 616 Harris Street, Ultimo, NSW, 2007 www.ehpartners.com.au | (03) 9377 0100



DOCUMENT CONTROL

Assessment	Detailed Ecological Investigations for the proposed Delburn Wind Farm	
Address	Strzelecki Ranges	
Project number	10745	
Project manager	Aaron Organ (Director / Principal Ecologist)	
Report reviewer	Andrew Hill (Director / Principal Ecologist)	
Other EHP Staff	Jared McGuiness (Consultant Botanist); Kyra Evanochko (Botanist); Callum Luke (Zoologist); Jack Pascoe (Botanist); Alex Wilkinson (Research Assistant)	
Mapping	Monique Elsley (GIS Officer)	
File name	10745_EHP_Delburn_BA_FINALv2.0_27032020	
Client	Delburn Wind Farm Pty Ltd (Delburn Wind Farm Pty Ltd)	
Bioregion	Strzelecki Ranges and Gippsland Plain	
СМА	CMA West Gippsland	
Council	Baw Baw Shire, South Gippsland Shire and Latrobe City Council	

Report versions	Comments	Comments updated by	Date submitted
Draft 1.0	Draft submitted to Delburn Wind Farm Pty Ltd	-	24/01/2020
Final 1.0	Addressed comments from Delburn Wind Farm Pty Ltd	AF	21/02/2020
Final 2.0	Addressed comments from Delburn Wind Farm Pty Ltd	JM, AO	27/03/2020

Acknowledgements

We thank the following people for their contribution to the project:

- Peter Marriott and Ruth Harper (Delburn Wind Farm Pty Ltd) for project information.
- Simon Heislers, Travis Healy, Chris Barclay (HVP Plantations) for information regarding the study area and past flora and fauna observations.
- Rolf Willig (Ecologist Tree Frog Environmental Services) for information relating to the results of the previous targeted forest owl surveys throughout the region.
- Various residents surrounding the study area for information regarding local flora and fauna observations and species information.

Copyright © Ecology and Heritage Partners Pty Ltd

This document is subject to copyright and may only be used for the purposes for which it was commissioned. The use or copying of this document in whole or part without the permission of Ecology and Heritage Partners Pty Ltd is an infringement of copyright.

Disclaimer

Although Ecology and Heritage Partners Pty Ltd have taken all the necessary steps to ensure that an accurate document has been prepared, the company accepts no liability for any damages or loss incurred as a result of reliance placed upon the report and its contents.



Acronym	Description
CaLP	Catchment and Land Protection Act 1994
СМА	Catchment Management Authority
DBH	Diameter at Breast Height
DELWP	Victorian Department of Environment, Land, Water and Planning
DEPI	(former) Victorian Department of Environment and Primary Industries
DAWE	Commonwealth Department of Agriculture, Water and the Environment
EES	Environment Effects Statement
EPBC Act	Environment Protection and Biodiversity Conservation Act 1999
EVC	Ecological Vegetation Class
FFG Act	Flora and Fauna Guarantee Act 1988
FIS	Flora Information System
LT	Large Tree
NES	National Environmental Significance
NVIM Tool	Native Vegetation Information Management Tool (DELWP)
PMST	Protected Matters Search Tool (DAWE)
ST	Small Tree
TPZ	Tree Protection Zone
VBA	Victorian Biodiversity Atlas (DELWP)



Introduction

Ecology and Heritage Partners Pty Ltd were commissioned by Delburn Wind Farm Pty Ltd (OSMI Australia Pty Ltd) to prepare a Biodiversity Assessment report for the proposed Delburn Wind Farm in the Strzelecki Ranges, Gippsland, Victoria (the study area). The proposed Delburn Wind Farm will involve the installation of up to 35 turbines and associated infrastructure, primarily the wind turbine hardstands, expansion of existing roads and access tracks, creation of new access tracks, installation of underground cabling, electrical substation(s), battery storage facility, operations and maintenance centre, meteorological masts, and temporary construction hardstands and facilities throughout the study area.

The original infrastructure layout was 53 turbines, which has since been revised down to 35 turbines (Layout 2.1) (11 Jul 2019). The current assessment of native vegetation impacts and offset calculations is based a revised infrastructure layout (Layout v2.2) (12 September 2019). It is understood that the infrastructure layout has been revised again and the future planning permit application for the project, including the proposed vegetation impacts and offset calculations, will be updated to reflect the final layout.

Several ecological investigations associated with the proposed development have been undertaken between 2018 and 2020. The purpose of the investigations was to determine the ecological values, including the extent and quality of native vegetation, the known or potential presence of significant flora and fauna species, and/or ecological communities within the study area. An assessment of the likely or potential impacts to ecological values, and the provision of avoidance and mitigation measures undertaken, or that will be undertaken as part of the proposed development, are provided.

In addition, an assessment of native vegetation within the study area has been undertaken to determine the biodiversity offsets required for any permitted removal of native vegetation as part of the project (i.e. under Clause 52.17 of the Latrobe and South Gippsland Planning Schemes). The report also discusses any additional ecological and legislative implications/considerations associated with the project, and provides recommendations to address or further reduce impacts to ecological values associated with the proposed development.

Study area and Impact Area

The study area is located in the Strzelecki Ranges, Central Gippsland region and is approximately 4,985 hectares in area (Figure 1). It is located south of Moe and the Princess Freeway and north of Boolarra-Mirboo North Road, and within the plantation land centred in the Delburn area, covering the HVP Plantations Thorpdale Tree Farm. The impact area (which is based on the infrastructure layout) is within the study area, and includes the actual extent of proposed disturbance (infrastructure layout, v2.2). Given the size of the study area and the type and extent of the proposed development (i.e. only a very small proportion of the study area is proposed to be disturbed), vegetation assessments and targeted surveys primarily focused in areas within or adjacent to the infrastructure layout. However, surveyors also undertook a broad ecological assessment (i.e. not detailed vegetation mapping or habitat hectares assessments) outside of the infrastructure layout.

Methods

Relevant literature, online-resources and databases were reviewed to provide an assessment of flora and fauna values associated with the study area. Detailed field assessments were undertaken between 17 July 2018 and 20 February 2020 have been undertaken over multiple survey periods, and during different seasons and conditions were undertaken to determine the extent and quality of native vegetation (including mapping of large trees), to record flora and fauna species, and to assess fauna habitats within the study area. Targeted



surveys for significant species such as Strzelecki Gum, Growling Grass Frog and forest owls were also undertaken in known or potentially suitable habitats.

Bird utilisation surveys (point counts and incidental observation) were conducted over Winter (4-6 June and 11-13 June 2019) and Spring (2-4 October 2019, 30 and 31 October 2019, 1 November 2019, and 6-8 November 2019) to document the species composition of birds, the frequency with which each of those species use the study area, bird height and the distribution of these species across the landscape.

Bat surveys were undertaken in accordance with Commonwealth *Survey Guidelines for Australia's threatened bats* (DEWHA 2010b). To detect the presence of microbat species bat detectors (Songmeter SM4BAT FS) were deployed across three days in October (2-4 October 2019) and retrieved on 1 November 2019 (i.e. left out for 29 days).

All fieldwork was carried out under the appropriate licences, including a Research Permit (10008283) and Scientific Procedures Fieldwork Licence (SPFL 20005) issued by DELWP under the *Wildlife Act 1975*, and an Animal Research permit issued by the Wildlife and Small Institutions Animal Ethics Committee (22.13).

Results

Flora

The desktop and field assessments identified key ecological features within the study area and surrounding landscape (Table S1). Surveys of the study area recorded 65 species of flora (including 51 native species and 14 introduced species), and 77 species of fauna (70 native species and seven introduced species).

The study area intersects two bioregions: the Gippsland Plain and Strzelecki Ranges. However, the native vegetation identified and geographic context of the study area, provided justification to map all EVCs according to the Strzelecki Ranges bioregion. The native vegetation assessment identified seven EVCs, including Aquatic Herbland (EVC 653), Damp Forest (EVC 29), Herb-rich Foothill Forest (EVC 23), Lowland Forest (EVC 16), Swamp Scrub (EVC 53), Swampy Woodland (EVC 937) and Tall Marsh (EVC 821). Most mapped patches of native vegetation within or adjacent to the impact area were of moderate to high quality, based on the habitat condition score for each habitat zone using the Vegetation Quality Assessment method.

The VBA contains records of four nationally significant and 35 state significant flora species previously recorded within 10 kilometres of the study area. The majority of these species are located in areas of relatively high quality, undisturbed habitat (i.e. Morwell National Park) or waterways and roadsides. The Commonwealth Protected Matters Search Tool (PMST) predicted an additional five nationally significant species which have not been recorded in the locality but have the potential to occur. Of the nine nationally significant flora species that are known to, or are predicted to occur within the locality, four were considered to have a moderate or higher likelihood of occurrence within the study area (Strzelecki Gum *Eucalyptus strzeleckii*, River Swamp Wallaby-grass *Amphibromus fluitans*, Matted Flax-lily *Dianella amoena* and Dwarf Cypress-pine *Callitris oblonga* subsp. *oblonga*).

Fauna

The study area contains patches of remnant native vegetation with a high density of large trees, which provide important habitat for an array of native species. Arboreal mammals such as gliders and many species of birds (i.e. parrots, owls) utilise tree hollows for nesting and/or denning. The largest patch (320 hectares in area) adjoining the eastern boundary of the study area is referred to as the Darlimurla Forest Block. Sayers Trig Bushland Reserve (north) and Mirboo North Regional Park (south) are also directly adjacent to the study area and combined with remnant vegetation in road reserves (e.g. large trees), act as dispersal corridors for fauna. While the native vegetation within the study area is patchy, much of it is connected along road reserves, to riparian corridors or the surrounding vegetation within reserves or regional/state parks bordering the study area.



The VBA contains records of six nationally significant, 35 state significant and nine regionally significant fauna species previously recorded within 10 kilometres of the study area. The PMST nominated an additional 11 nationally significant species which have not been previously recorded but have the potential to occur in the locality. The majority of these species are located in areas of relatively high quality, undisturbed habitat (i.e. Morwell National Park and Mirboo North Regional Park) or waterways and roadsides.

One nationally significant fauna species (Growling Grass Frog *Litoria raniformis*) was recorded within the study area during the targeted surveys. This species is listed as vulnerable under the EPBC Act, threatened under the FFG Act and vulnerable on the Victorian Advisory List.

Of the 18 nationally significant fauna species that are known to, or are predicted to occur within the locality, two additional species have a high (Grey-headed Flying-fox) or moderate likelihood (Greater Glider) of occurring / using habitat resources within the study area.

Ecological communities

One EPBC Act-listed ecological community: Gippsland Red Gum (*Eucalyptus tereticornis* subsp. *mediana*) Grassy Woodland and Associated Native Grassland, predicted to potentially occur within the study area. Due to the absence of Gippsland Red-gum (Plains Grassy Woodland EVC) and other key indicator species, Gippsland Red Gum Grassy Woodland and Associated Native Grassland is not present within the study area.

The native vegetation within and adjacent to the impact area did not meet the descriptive characteristics of Herb-rich Plains Grassy Wetland (West Gippsland) Community, which is an FFG Act-listed ecological community. As such, this listed FFG Act-listed ecological community, or any other listed communities do not occur within the study area (DELWP 2019a).

Table S1. Summar	y of the ecological values th	at occur in or adjacent to the impact area.

Species Diversity	A diverse assemblage of plants and animals, with 58 flora species and 77 fauna species recorded during 2018- 2020 surveys conducted by Ecology and Heritage Partners.
Remnant Vegetation	 Over 200 hectares of mapped native vegetation (excludes scattered trees and modelled Current Wetlands). Mapped native vegetation is represented by seven EVCs of the Strzelecki Ranges bioregion: Aquatic Herbland (EVC 653) Damp Forest (EVC 29) Herb-rich Foothill Forest (EVC 23) Lowland Forest (EVC 16) Swamp Scrub (EVC 53) Swampy Woodland (EVC 937) Tall Marsh (EVC 821) 379 large trees in patches (excluding Strzelecki Gum) were recorded in or adjacent to the impact area (A.1.3). 81 large scattered trees and 41 small scattered trees (excluding Strzelecki Gums) were recorded. A total of 146 Strzelecki Gums (including 14 large scattered trees) were identified (Plate 13). All impacts to Strzelecki Gum have been avoided through design refinements. The area of native vegetation likely to be impacted by the proposed wind farm is between 15.604 hectares (impact area only) and 41.412 hectares (i.e. including the impact area and within 17 metres either side of the impact area). When no buffer is applied to the impact area, 96 large trees are impacted.
Wetlands	The Corner Inlet Ramsar site is located approximately 20 kilometres south of the study area (downstream). The Gippsland Lakes Ramsar site is located approximately 80 kilometres east of the study area (downstream).





Significant Ecological Communities	No national or State significant ecological communities occur within the study area.
Significant Flora Species	 The known occurrence of one nationally significant flora species within the study area: Strzelecki Gum <i>Eucalyptus strzeleckii</i> No additional state significant flora species were recorded FFG Act Protected Flora: Acacia species, including <i>Acacia mearnsii</i> were recorded in the study area
Significant Fauna Species	 The known occurrence of one nationally significant fauna species recorded within the study area: Growling Grass Frog Non-threatened species of community interest within the study area include: Koala <i>Phascolarctos cinereus</i>; Wedge-tailed Eagle <i>Aquila audax</i>; and; Yellow-tailed Black-Cockatoo <i>Calyptorhynchus funereus</i>.

Relevant Legislation and Policy

Environment Protection and Biodiversity Conservation Act 1999 (EPBC Act)

Given the presence of EPBC Act-listed species (Growling Grass Frog and Strzelecki Gum) identified within the study area, an EPBC Act referral has been submitted to the Commonwealth (2020/8612). The Minister will decide whether the proposed action is a 'controlled action', and if so, will require further assessment to determine whether approval will be granted under the EPBC Act. However, given that it is anticipated that the proposed development will not impact these species or associated habitats, or any other matters of NES, it is unlikely that the proposed development would result in a significant impact under the EPBC Act.

Environment Effects Act 1978 (EE Act)

The criteria for an EES referral are outlined in the *Ministerial guidelines for assessment of environmental effects under the Environment Effects Act 1978.* The project impacts have been considered against these referral criteria and an EES referral is deemed required for this project. A referral under the EE Act will be submitted to determine whether the proposed development will trigger the requirement for an Environmental Effects Statement. Based on the nature of the project and the localised extent of proposed impacts, from an ecological perspective, is it unlikely that the project would need to be assessed through an EES.

Flora and Fauna Guarantee Act 1988 (FFG Act)

There is suitable habitat within the study area for several species listed and protected under the FFG Act. Any native vegetation on private land does not require a permit under the FFG Act. However, the proposed development will impact native vegetation within publicly owned road reserves, in which case, an FFG Act permit is required.

Planning and Environment Act 1987

Under the *Planning and Environment Act 1987*, Clause 52.17 of the respective Planning Scheme requires a planning permit from the Baw Baw, Latrobe and Gippsland South Councils to remove native vegetation. The assessment process for the clearing of vegetation follows the '*Guidelines for the removal, destruction or lopping of native vegetation*' (Guidelines).

Two native vegetation removal scenarios are provided and these are based on Layout v2.2 (12 September 2019. It is understood that the infrastructure layout has been revised again and the future planning permit application for the project, including the proposed vegetation impacts and offset calculations, will be updated to reflect the final layout. It is assumed all vegetation within the impact area will be removed and offsets are required to compensate for this removal. Further details regarding offset obligations associated with this assessment are provided in Section 4.3.2. The Native Vegetation Removal Report is provided in Appendix 4.



Due to the linear nature of the impact area, large scale of the study area and high density of large trees within patches, two native vegetation removal scenarios (lower and upper estimates) are provided below:

1) <u>Scenario 1</u>: Is the proposed area of direct native vegetation removal and does not account for the Tree Protection Zone (TPZs) for large trees in patches. The total calculated area of native vegetation loss is 15.604 hectares.

The offset requirement under the scenario for native vegetation removal is 0.517 General Habitat Units (GHUs), 10.995 Species Habitat Units (SHUs) for Strzelecki Gum and 96 Large Trees.

 Scenario 2: Accounts for direct native vegetation loss and a 17-metre buffer to accommodate the TPZs for large trees in patches. The total impacted area of native vegetation under this scenario is 41.412 hectares. However, this is likely an over-estimate as not all patches of impacted native vegetation contain large trees, in which case no buffer is required.

The offset requirement under the scenario for native vegetation removal is 0.517 General Habitat Units (GHUs), 10.995 Species Habitat Units (SHUs) for Strzelecki Gum and 96 Large Trees.

A permit is required under Clause 52.32 of the Baw Baw Shire, South Gippsland Shire and Latrobe City Council Planning Schemes to use and develop a wind energy facility. A planning permit for the proposed removal of native vegetation is also required.

Potential Impacts

The majority of the study area has been cleared of native vegetation and little of the pre-1750 extent of EVCs remain within the study area and immediate surrounds. Potential impacts to flora and fauna associated with the proposed development include the removal of remnant native vegetation and fauna habitat, decreases in population sizes of local flora species as a consequence of habitat loss, further spread of noxious and environmental weeds from on-site activities and subsequent degradation of remaining native vegetation, an increase in sedimentation and deterioration in water quality as a result of water runoff during construction, and direct mortality of fauna species during construction.

Based on the site conditions and the results of the desktop analysis and detailed field surveys, there is a low likelihood that the proposed wind farm development will impact any significant bird and bat species.

In addition, there are no other projects have been identified within the broader region which are likely to lead to significant cumulative impacts on the species and communities identified in this assessment.

Avoidance and mitigation measures

Under the original infrastructure layout (Layout v1.5) that comprised 53 turbines, a total of 64.455 hectares of native vegetation (including 201 large trees) was calculated as potentially been impacted. The infrastructure layout has been adjusted to reduce impacts to ecological values (particularly areas of native vegetation) across the study area. Following a review of the infrastructure layout and projected impacts to native vegetation, the number of turbines was reduced to 35.

Additionally, while Strzelecki Gum is present throughout the project area, potential impacts from works associated with the construction of the windfarm (including road widening and underground cable installation) have been managed by design changes to completely avoid both direct and indirect impacts to trees (e.g. impacts to the root zone).

Except for the road widening at Nursery Track where there is proposed to be localised disturbance that will be managed, the infrastructure layout (Layout v2.2) avoids all known and potential Growling Grass Frog habitat. This has been achieved by altering the development footprint to avoid road crossings that are in close proximity to Growling Grass Frog habitat.



It is understood that the infrastructure layout will continue to be refined, and once finalised, the extent of impacts to ecological values (including native vegetation) will be determined together with the biodiversity offsets requirements for the project. After the finalisation of the infrastructure layout a detailed EMP (or similar document/s) relating to the construction and operational phases of the project should be prepared for the project. This should be a requirement of a planning permit condition.

A Weed Management Plan and a Bat and Avifauna Management Plan (BAM Plan) should also be prepared fro the project. The Plan would need to be prepared to the satisfaction of the Responsible Authority, in consultation with the DELWP. When approved, the BAM Plan would be endorsed by the Responsible Authority.



1	INT	RODUCTION	13
	1.1	Background	13
	1.2	Study Area	13
	1.3	Impact Area	14
2	ME	THODS	15
	2.1	Desktop Assessment	15
	2.2	Consultation	16
	2.3	Summary of Field Surveys	16
	2.4	Removal, Destruction or Lopping of Native Vegetation (the Guidelines)	17
	2.5	Targeted Flora Surveys	19
	2.6	Terrestrial Fauna Surveys	19
	2.7	Avifauna and Bat Surveys	22
	2.7.2	1 Bird Utilisation	22
	2.7.2	2 Bat Surveys	24
	2.7.3	3 Forest Owls	24
3	RES	ULTS	25
	3.1	Vegetation Condition	25
	3.1.2	1 Patches of Native Vegetation	25
	3.1.2	2 Large Trees and Scattered Trees	30
	3.1.3	3 Introduced and Planted Vegetation	31
	3.1.4	4 Fauna Habitat	31
	3.2	Avifauna and Bat Surveys	32
	3.2.2	1 Bird Utilisation	32
	3.2.2	2 Bat Surveys	32
	3.2.3	3 Forest Owls	33
	3.3	Terrestrial Fauna Surveys	33
	3.3.2	1 Habitat Connectivity	33
	3.3.2	2 Ground-dwelling Fauna and Arboreal Mammals	34
	3.3.3	3 Growling Grass Frog Surveys	34
	3.3.4	4 Aquatic Fauna Habitat	35
	3.4	Nationally Significant Values	35
	3.4.2	1 Flora	35
	3.4.2	2 Fauna	36
	3.4.3	3 Communities	39
	3.4.4	4 Other Matters of NES	39



	parti		
		e Significant Values	
	3.5.1	Flora	
	3.5.2	Fauna	39
	3.5.3	Communities	
	3.6 Reg	ionally Significant Values	
4	REMOV	AL OF NATIVE VEGETATION (THE GUIDELINES)	42
	4.1 Sce	nario 1: Native Vegetation proposed to be removed	
	4.1.1	Offset Targets	43
	4.2 Sce	nario 2: Native Vegetation proposed to be removed	
	4.2.1	Offset Targets	43
5	LEGISLA	ATIVE AND POLICY IMPLICATIONS	45
	5.1 Env	ironment Protection and Biodiversity Conservation Act 1999 (Commonwealth)	
	5.1.1	Implications	45
	5.2 Env	ironment Effects Act 1978 (Victoria)	45
	5.2.1	Implications	
	5.3 Flor	a and Fauna Guarantee Act 1988 (Victoria)	
	5.3.1	Implications	
	5.4 Plar	nning and Environment Act 1987 (Victoria)	
	5.4.1	Local Planning Schemes	
	5.4.2	The Guidelines	
	5.4.3	Implications	
	5.5 <i>Wile</i>	dlife Act 1975 and Wildlife Regulations 2013 (Victoria)	
	5.5.1	Implications	
	5.6 Wa	ter Act 1989 (Victoria)	
	5.6.1	Implications	
	5.7 Cat	chment and Land Protection Act 1994 (Victoria)	
	5.7.1	Implications	
	5.8 Poli	cy and Planning Guidelines – Development of Wind Energy Facilities in Victoria	
	5.8.1	Implications	
6	POTEN	TIAL IMPACTS	49
	6.1 Veg	etation and Habitat Removal	49
	6.2 Imp	acts to Significant Flora, Fauna and Ecological Communities	
	6.2.1	Flora	49
	6.2.2	Fauna	50
	6.2.3	Ecological Communities	50
	6.2.4	EPBC Act Migratory Species	50
	6.3 Dire	ect Fauna Mortality	

ecology & heritage

www.ehpartners.com.au

partners	
6.4 Loss of Hollow-bearing Trees	51
6.5 Birds	51
6.6 Bats	52
6.6.1 Bat Species in the Study Area	53
6.7 Cumulative Biodiversity Impacts	54
7 IMPACT AVOIDANCE AND MINIMISATION	55
7.1 Avoidance	55
7.2 Minimisation Mitigation Measures	56
7.2.1 Best Practice Mitigation Measures	56
7.3 Recommendations	57
8 ADDITIONAL REQUIREMENTS	59
REFERENCES	60
FIGURES	66
APPENDICES	82
APPENDIX 1	83
Appendix 1.1 – Rare or Threatened Categories for Listed Victorian Taxa	83
Appendix 1.2 – Defining Ecological Significance	84
Appendix 1.3 – Vegetation Condition and Habitat Quality	85
APPENDIX 2 - FLORA	86
Appendix 2.1 – Flora Species	86
Appendix 2.2 – Habitat Hectare Assessment	88
Appendix 2.3 – Scattered Trees and Large Trees in Patches	89
Appendix 2.4 – Significant Flora Species	105
APPENDIX 3 – FAUNA	109
Appendix 3.1 – Fauna Species	109
Appendix 3.2 – Significant Fauna Species	126
APPENDIX 4 - NATIVE VEGETATION REMOVAL REPORTS	131
Appendix 4.1 – Scenario 1: Native Vegetation Removal Report	132
Appendix 4.2 – Scenario 2: Native Vegetation Removal Report	133



1 INTRODUCTION

1.1 Background

Ecology and Heritage Partners Pty Ltd were commissioned by Delburn Wind Farm Pty Ltd (OSMI Australia Pty Ltd) to prepare a Biodiversity Assessment report for the proposed Delburn Wind Farm in the Strzelecki Ranges, Gippsland, Victoria (the study area). The proposed Delburn Wind Farm will involve the installation of 35 turbines and associated infrastructure, primarily the wind turbine hardstands, expansion of existing roads and access tracks, creation of new access tracks, installation of underground cabling, electrical substation(s), battery storage facility, operations and maintenance centre, meteorological masts, and temporary construction hardstands and facilities throughout the study area.

The original infrastructure layout was 53 turbines, which was revised down to 35 turbines (Layout v2.1) (11 Jul 2019). The infrastructure layout was revised again (i.e. same number of turbines with minor adjustments to roads and cables) (Layout v2.2) (12 September 2019), and the current assessment of native vegetation impacts and offset calculations outlined in this report is based on this Layout (i.e. Layout v2.2). It is understood that the infrastructure layout has been revised again and the future planning permit application for the project, including the proposed vegetation impacts and offset calculations, will be updated to reflect the final layout.

Several ecological investigations associated with the proposed development have been undertaken between 2018 and 2020 (Ecology and Heritage Partners 2020). The purpose of the investigations was to determine the ecological values, including the extent and quality of native vegetation, the known or potential presence of significant flora and fauna species, and/or ecological communities within the study area. An assessment of the likely or potential impacts to ecological values, and the provision of avoidance and mitigation measures undertaken, or that will be undertaken as part of the proposed development, are provided.

In addition, an assessment of native vegetation within the study area has been undertaken to determine the biodiversity offsets required for any permitted removal of native vegetation as part of the project (i.e. under Clause 52.17 of the Latrobe and South Gippsland Planning Schemes). The report also discusses any additional ecological and legislative implications / considerations associated with the project, and provides recommendations to address or further reduce impacts to ecological values associated with the proposed development.

Targeted surveys were also undertaken in 2018-2019 for significant flora and fauna species known to, or considered likely to occur within the study area (Ecology and Heritage Partners 2020). The project was referred to the Commonwealth Minister for the Environment under the *Environment Protection and Biodiversity Conservation Act 1999* (EPBC Act) on 10 January 2020. A Matters of National Environmental Significance report accompanied the referral (Ecology and Heritage Partners 2019). The Minister is yet to decide on whether the proposed action will result in a significant impact on any matters of National Environmental Significance (NES).

1.2 Study Area

The study area is located in the Strzelecki Ranges, Central Gippsland region and is approximately 4,985 hectares in area. It is located south of Moe and the Princess Freeway and north of Boolarra-Mirboo North Road, and within the plantation land centred in the Delburn area, covering the HVP Plantations Thorpdale Tree Farm. The study area is bound by Hearnes Oak to the north, Coalville, Narracan and Thorpdale to the west, Darlimurla to the south, and Driffield, Boolarra and Yinnar to the east. It is approximately 144 kilometres east of Melbourne's CBD (Figure 1) and intersects the Gippsland Plain and Strzelecki bioregions and is applicable to the West Gippsland Catchment Management Authority (CMA).



The study area comprises a mosaic of native vegetation, pine and Blue Gum plantations. Private agricultural land surrounds the study and project areas. The mapped native vegetation within the study area represents seven Ecological Vegetation Classes (EVCs) from two bioregions. Patches of native vegetation adjacent to the study area includes Sayers Trig Bushland Reserve (north), Darlimurla Forest Block (east), and Mirboo North Regional Park (west). Darlimurla Forest Block (340 hectares) supports high quality vegetation and fauna habitat represented by seven EVCs, including Herb Rich Foothill Forest, Lowland Forest, Dry Valley Forest, Heathy Woodland, Riparian Forest, Swampy Riparian Complex and Swamp Scrub (Biosis 1998). Tributaries of the Morwell River, Ten Mile Creek, and associated wetlands intersect the study area, while artificial waterbodies (e.g. farm dams, fire dams) are scattered throughout.

1.3 Impact Area

The proposed Delburn Wind Farm involves the installation of 35 turbines and associated infrastructure: primarily the expansion of existing roads and access tracks, throughout the study area (Figure 1). The infrastructure layout (impact area) is approximately 210 hectares in size (Layout v2.2). Of this, between 15.604 – 41.412 hectares of native vegetation is proposed to be impacted by the development (Section 2.3). Given the size of the study area, the native vegetation assessment (including the detailed habitat hectares assessment) was undertaken within or directly adjacent to the impact area.



2 METHODS

2.1 Desktop Assessment

Relevant literature, online-resources and databases were reviewed to provide an assessment of flora and fauna values associated with the study area. The following information sources were reviewed:

- The DELWP NVIM Tool (DELWP 2020a) and NatureKit Map (DELWP 2020b) for:
 - Modelled data for location risk, remnant vegetation patches, scattered trees and habitat for rare or threatened species;
 - o The extent of historic and current Ecological Vegetation Classes (EVCs);
 - o Previously documented flora and fauna records within the project locality
- EVC benchmarks (DELWP 2020c) for descriptions of EVCs within the Highland Southern Fall bioregion;
- The Victorian Biodiversity Atlas (VBA) for previously documented flora and fauna records within the project locality (DELWP 2018a);
- Birdline Victoria archives (multiple dates) for previous documented records of birds within the local area, including significant species (e.g. White-bellied Sea-eagle, Freckled Duck and Australasian Bittern);
- The Commonwealth Department of Agriculture, Water and the Environment (DAWE) Protected Matters Search Tool (PMST) for matters of National Environmental Significance (NES) protected under the *Environment Protection and Biodiversity Conservation Act 1999* (EPBC Act) (DAWE 2020);
- Relevant listings under the *Flora and Fauna Guarantee Act 1988* (FFG Act), including the latest Threatened and Protected listings (DSE 2009, 2013a; DEPI 2014; DELWP 2019a, 2019b);
- VicPlan (DELWP 2020d) and Planning Schemes Online (DELWP 2020e) to ascertain current zoning and environmental overlays in the project area;
- Aerial photography of the study area; and,
- Previous ecological assessments relevant to the study area and other relevant documents, including:
 - o Existing conditions report (Ecology and Heritage Partners 2020);
 - o Matters of National Environmental Significance report (Ecology and Heritage Partners 2019);
 - o Flora and Fauna Assessment of Darlimurla Forest Block (Biosis 1998);
 - o Development of Wind Energy Facilities in Victoria: Policy and Planning Guidelines (DELWP 2017a); and,
 - Developing a science-based approach to defining key species of birds and bats of concern for wind farm developments in Victoria. Arthur Rylah Institute for Environmental Research Technical Report Series No. 301. Department of Environment, Land, Water and Planning, Heidelberg, Victoria (Lumsden *et al.* 2019).



The ecological assessments also involved consultation with relevant Government agencies, stakeholders, landowners and species experts, including, but not limited to:

- DELWP Traralgon regarding key ecological values and relevant legislation and Government policy that need to be considered as part of the project; and,
- Two community open days (1, 2 and 3 August 2019, and 13 and 14 March 2020) where there was an opportunity to meet members of the local community, and discuss the project and how ecological values have been assessed and considered as part of the design and assessment of the project. Valuable information was obtained from several local residents who have an interest in the project and the ecology within the study area and throughout the local area; and,
- The Delburn Wind Farm has a shop/information centre where community members have provided useful information regarding the local flora and fauna species in the region, and this information has been used as part of the project planning and assessment.

2.3 Summary of Field Surveys

Detailed field assessments over multiple survey periods, and during different seasons and conditions (note: different survey types were undertaken concurrently) were undertaken to determine the extent and quality of native vegetation (including mapping of large trees), to record flora and fauna species, and to assess fauna habitats within the study area. A summary of the field surveys is provided (Table 1).

Category	Survey dates	Number of survey days and approximate hours
Native vegetation and Large Tree assessments, general fauna assessments	 17-19 July 2018 18-20 March 2019 5-7 August 2019 19-20 February 2020 	11 survey days (2 surveyors), 176 hours (average 8 hour day)
Significant flora species surveys	 12-16 November 2018 (Strzelecki Gum <i>Eucalyptus strzeleckii</i>, Matted Flax-lily <i>Dianella</i> <i>amoena</i> and other significant species) 18-20 March 2019 5-7 August 2019 19-20 February 2020 (Strzelecki Gum) 	13 survey days (2 surveyors), 208 hours (average 8 hour day)
Arboreal Mammals and Forest Owl surveys	 12-16 November 2018 2-4 October 2019 30-31 October 2019 and 1 November 2019 	8 nights (2 surveyors), 144 hours (average 9 hour day)
Ground-dwelling mammal surveys	 12-16 November 2018 Between 2 October 2019 and 1 November 2019 	29 days cameras were recording (15 hours to set up and pick up camera traps)
Targeted Growling Grass Frog <i>Litoria raniformis</i> surveys	12-16 November 20182-4 October 2019	8 days and 6 nights (2 surveyors), 144 hours (average 9 hour day)
Bird Utilisation Surveys (winter and spring)	 4-6 June 2019 11-13 June 2019 2-4 October 2019 	15 survey days (2 surveyors), 540 hours (average 9 hour day)

Table 1. Summary of field surveys completed within the study area as part of the detailed ecological investigations.





Category	Survey dates	Number of survey days and approximate hours
	30-31 October 2019 and 1 November 20196-8 November 2019	
Bats surveys	- 2 October 2019 to 1 November 2019	29 days (15 hours Anabat set up and pick up)

<u>Note</u>: Some of the field surveys for each category were undertaken concurrently (e.g. targeted forest owl surveys and Growling Grass Frog surveys).

Given the size of the study area and the type and extent of the proposed development (i.e. only a very small proportion of the study area is proposed to be disturbed), vegetation surveys and targeted surveys primarily focused in areas within or adjacent to the infrastructure layout. However, surveyors also undertook a broad ecological assessment (i.e. not detailed vegetation mapping or habitat hectares assessments) outside of the infrastructure layout (Figure 2).

The study area was walked and/or driven, with all observed vascular flora and fauna species within or adjacent to the impact area recorded, and any observations of significant species were mapped and the overall condition of vegetation and habitats noted. Ecological Vegetation Classes were determined with reference to DELWP pre-1750 and extant EVC mapping and their published descriptions (DELWP 2020c).

Where remnant vegetation was identified within the revised infrastructure layout (Layout v2.2) (and also the former layout – Layout 1.5) a habitat hectare assessment was undertaken following methodology described in the Vegetation Quality Assessment Manual (DSE 2004) (see Habitat Zones in Figure 2). Native vegetation was classified in accordance with the definitions provided in Table 2, as defined in the 'Guidelines for the removal, destruction or lopping of native vegetation' (the Guidelines) (DELWP 2017b).

All fieldwork was carried out under the appropriate licences, including a Research Permit (10008283) and Scientific Procedures Fieldwork Licence (SPFL 20005) issued by DELWP under the *Wildlife Act 1975*, and an Animal Research permit issued by the Wildlife and Small Institutions Animal Ethics Committee (05.17).

2.4 Removal, Destruction or Lopping of Native Vegetation (the Guidelines)

Under the *Planning and Environment Act 1987*, Clause 52.17 of the respective Planning Scheme requires a planning permit from the Baw Baw Shire, Latrobe and Gippsland South Councils to remove native vegetation. The assessment process for the clearing of vegetation follows the 'Guidelines for the removal, destruction or lopping of native vegetation' (Guidelines) (DELWP 2017b). The 'Assessor's handbook – applications to remove, destroy or lop native vegetation' (Assessor's handbook) (DELWP 2018b) provides clarification regarding the application of the Guidelines.

Two Native Vegetation Removal (NVR) report scenarios have been prepared. Scenario 1 is the proposed area of direct native vegetation removal and does not account for the Tree Protection Zone (TPZs) for large trees in patches.

Scenario 2 accounts for direct native vegetation loss and a 17-metre buffer to accommodate the Tree Protection Zones for large trees in patches. The Native Vegetation Removal Reports for the two scenarios are provided below (Appendix 4.1 and 4.2).

2.4.1.1 Assessment Pathway

The Guidelines manage the impacts on biodiversity from native vegetation removal using an assessment-based approach. Two factors – extent and location – are used to determine the assessment pathway associated with an application for a permit to remove native vegetation. The location category (1, 2 or 3) has been determined



for all areas in Victoria and is available on DELWP's Native Vegetation Information Management (NVIM) Tool (DELWP 2020a). Determination of the assessment pathway is summarised below (Table 2).

Table 2.	Assessment pathway	s for applications to remove na	ative vegetation (DELWP 2017b).

	Extent		Location		
Extent		1	2	3	
Native Vegetation	< 0.5 hectares, and not including any large trees	Basic	Intermediate	Detailed	
	Less than 0.5 hectares, and including one or more large trees	Intermediate	Intermediate	Detailed	
	0.5 hectares or more	Detailed	Detailed	Detailed	

Notes: For the purpose of determining the assessment pathway of an application to remove native vegetation the extent includes any other native vegetation that was permitted to be removed on the same contiguous parcel of land with the same ownership as the native vegetation to be removed, where the removal occurred in the five year period before an application to remove native vegetation is lodged.

2.4.1.2 Vegetation Assessment

Native vegetation (as defined in Table 3) is assessed using two key parameters: extent (in hectares) and condition. For the purposes of this assessment, both condition and extent were determined as part of the habitat hectare assessment (Appendix 1.3).

In addition, all mapped wetlands (based on the DELWP 'Current Wetlands' layer) was included as native vegetation, with the modelled condition score assigned to them (DELWP 2017b).

 Table 3. Determination of remnant native vegetation (DELWP 2017b).

Category	Definition	Extent	Condition
Remnant patch of native vegetation	An area of vegetation where at least 25 per cent of the total perennial understorey plant cover is native. OR An area with three or more native canopy trees where the drip line of each tree touches the drip line of at least one other tree, forming a continuous canopy. OR Any mapped wetland included in the <i>Current wetlands map</i> , available in DELWP systems and tools.	Measured in hectares. Based on hectare area of the remnant patch.	Vegetation Quality Assessment Manual (DSE 2004) OR Modelled condition for <i>Current</i> <i>Wetlands</i> .
Scattered tree	A native canopy tree that does not form part of a remnant patch.	Measured in hectares. Each Large scattered tree is assigned an extent of 0.071 hectares (30m diameter). Each Small scattered tree is assigned a default extent of 0.31 hectares (10 metre diameter).	Scattered trees are assigned a default condition score of 0.2 (outside a patch).

Notes: Native vegetation is defined in the Victoria Planning Provisions as 'plants that are indigenous to Victoria, including trees, shrubs, herbs and grasses'.



2.5 Targeted Flora Surveys

Based on the outcomes of the desktop assessment, targeted surveys for significant flora species (principally Strzelecki Gum and Matted Flax-lily), including species listed as threatened under the EPBC Act and/or FFG Act were undertaken during the vegetation assessments to determine their presence or absence within the study area. To maximise the likelihood of detecting significant flora species identified as having the potential to occur within or directly adjacent to the impact area, incidental records of the target species were undertaken during the initial vegetation and Large tree assessments and bird utilisation surveys.

Targeted surveys were undertaken by a team of Ecologists and involved systematically walking road reserves and tracks in areas where significant species (e.g. Strzelecki Gum and Matted Flax-lily) had the highest potential to occur within the impact area. Handheld GPS units were used to record the location of any significant flora species encountered.

2.6 Terrestrial Fauna Surveys

Fauna surveys were undertaken concurrently with the vegetation assessment undertaken concurrently with the native vegetation and Large Tree assessments between 17 July 2018 and 20 February 2020, as well as during the bird utilisation surveys (Table 1). The study area was visually assessed and active searching under and around ground debris for reptiles, frogs and small mammals was undertaken. Binoculars were also used to scan the area for birds, and observers listened for calls and searched for other signs of fauna such as nests, remains of dead animals, droppings and footprints. Potential habitat for fauna was assessed, with a particular emphasis on waterbodies and other habitats that may provide shelter, food or other resources for significant species.

At most locations, assessment was made on foot by walking into the areas considered likely to support the highest-quality and representative habitat (judgement based on aerial imagery and prior field experience). Zoologists remained adaptable in the field, and opportunistically included other nearby areas in the investigation if those areas were thought to provide higher quality habitat or help provide information on fauna that might use the project boundary. Observations of threatened species were recorded at locations if seen/heard.

A summary of the fauna survey techniques and a description of the survey methods is provided below (Table 4). Targeted surveys for significant fauna were undertaken in November 2018 and October - November 2019 to maximise the likelihood of detecting significant fauna identified as having the potential to occur within the impact area.



Table 4. Summary of fauna survey techniques and total survey effort.

Survey technique	Target species	Sites	Survey effort
Habitat assessments and incidental observations of fauna	Southern Brown Bandicoot Isoodon obesulus obesulus, Greater Glider Petauroides Volans, Powerful Owl, Sooty Owl Masked Owl and Growling Grass Frog.	Within suitable habitats across the entire the study area.	Eight separate survey periods between 17 July 2018 and 20 February 2020.
Spotlighting – arboreal mammals and forest owls	Greater Glider, Koala Phascolarctos cinereus, Powerful Owl, Sooty Owl and Masked Owl.	Spotlighting transects undertaken in suitable forested habitats across the study area.	Four nights of spotlighting (12-16 November 2018). Two nights of surveys (2-4 October 2019). Two nights spotlighting (30-31 October 2019 and 1 November 2019).
Nocturnal call playback	Koala, Powerful Owl, Sooty Owl and Masked Owl.	Call playback occurred at beginning of spotlighting transects in suitable forested habitats across the study area.	Four nights of spotlighting (12-16 November 2018). Two nights of surveys (2-4 October 2019). Two nights spotlighting (30-31 October 2019 and 1 November 2019).
Bat detectors	Common Bent-wing Bat	Four sites (three within and one outside the study area) in a selection of habitat types.	Bat detectors deployed 2-4 October 2019 and retrieved 1 November 2019.
Motion detecting cameras to detect ground-dwelling mammals	Significant mammal species principally Southern Brown Bandicoot.	Five sites at selected native vegetation remnants within the study area. 12 sites in total (11 within the study area and one south of the study area.	Four nights of motion detecting camera surveys (12-16 November 2018). Cameras deployed 2-4 October 2019 and retrieved 1 November 2019.
Targeted Growling Grass Frog surveys - Diurnal and nocturnal call playback and active searching. Spotlighting at potentially suitable waterbodies	Growling Grass Frog	At least 13 waterbodies across the study area that are known to (e.g. Luxford Pond), or that have potential to support Growling Grass Frog.	Four nights of survey (12-16 November 2018). Two nights of surveys (2-4 October 2019).

2.6.1.1 Arboreal Mammals

Survey methods (i.e. spotlighting and active searching for den trees) for arboreal mammals followed the Commonwealth *Survey Guidelines for Threatened Mammals* (SEWPaC 2011a) and targeted surveys for Greater Glider *Petauroides Volans* (DSE 2011a). Targeted surveys were undertaken over eight nights 12-16 November 2018, 2-4 October 2019, and 30-31 October 2019. Although, surveys targeted arboreal mammals and forest owls, observers also opportunistically recorded other fauna species, including any significant species such as Southern Brown Bandicoot *Isoodon obesulus obesulus*.

Greater Glider is Australia's largest gliding marsupial and inhabits forested areas of eastern Victoria, including the Strzelecki Ranges, and the species is known to be present in suitable forest habitat south and south west of the study area (DELWP 2018a, 2019c) (Figure 4). Greater Gliders are dependent on forested habitat where they forage on eucalypt leaves, with large trees that provide hollows for shelter and nesting (Lindenmayer *et al.* 1990).



Spotlight transects (200-500 metres) were undertaken within remnant native vegetation and along roadsides adjacent to patches of potentially suitable forest habitat in the study area (DSE 2011a). Surveys were conducted well after dark, as Greater Gliders may not emerge from their hollows as early as some other species. Stag watching, to identify arboreal mammals emerging from tree stag hollows at dusk, was also conducted at selected sites.

Field personnel used LED hand-held spotlights (up to 1020 lumens/8.4 volts) and traversed the spotlighting transects on foot to increase the detection of animals in closed or thick vegetation. As well as direct observation, other signs of site use were also noted, such as scratch marks on tree trunks or around hollows, audible calls or scats on the ground.

Koala, although not a significant species (i.e. not listed as threatened under the EPBC Act, FFG Act or on DELWP's threatened fauna advisory list), was also targeted during spotlighting surveys given the importance of the population (i.e. likely to be genetically distinct from all other populations across Victoria) throughout the Strzelecki Ranges bioregion.

2.6.1.2 Ground-dwelling Mammals

Mammal surveys were undertaken in accordance with Commonwealth *Survey Guidelines for Australia's threatened mammals* (SEWPaC 2011a) and the *Survey Guidelines for* endangered Southern Brown Bandicoot (eastern), *Isoodon obesulus obesulus* (SEWPaC 2011b). Daytime searches for the presence of potentially suitable habitat resources for nests or burrows such as boulders, crevices in the ground or between rocks, as well as signs of the species' presence such as tracks, nests, burrows or scats were undertaken.

Surveys for ground-dwelling mammals were undertaken using motion detecting cameras, which is one of the most effective methods of detecting species at low or moderate densities (Vine *et al.* 2009). Initial surveys were undertaken across four consecutive nights between 12 and 16 November 2018 to determine mammal activity across native forest remnants within the study area. Cameras were positioned within suitable habitat with the focal points aimed at bait stations. Motion detecting cameras were also deployed 2-4 October 2019 and retrieved 1 November 2019 (29 days of survey), to target significant species such as Southern Brown Bandicoot (SEWPaC 2011b). Once the cameras were collected the images were download onto a computer and then analysed.

2.6.1.3 Growling Grass Frog Surveys

Targeted surveys for the nationally significant Growling Grass Frog were undertaken over six nights in Spring (12-16 November 2018, and 2-4 October 2019), when Growling Grass Frog is most active. The survey was conducted with reference to the prescribed methods detailed in the following guidelines:

- Significant Impact Guidelines for the Vulnerable Growling Grass Frog (Litoria raniformis) EPBC Act Policy Statement 3.14 (DEWHA 2009a); and
- Commonwealth Survey Guidelines for Australia's Threatened Frogs (DEWHA 2010a).

Survey methodology is outlined below:

- Nocturnal surveys (spotlighting, active searching, call play-back) was undertaken by two qualified zoologists visiting each site on three occasions, targeting both adults and metamorphs;
- Nocturnal surveys were conducted on still nights when air temperatures were above 15°C, and within 24 hours of rain;
- An initial period of five minutes was spent recording any calling frogs (all species) in and adjacent to wetlands;



- The advertisement call was broadcast to elicit a response from any adult males present;
- Experienced personnel used "Olight" LED hand-held spotlights (up to 1020 lumens/8.4 volts) to locate any calling males on floating vegetation in the waterbody and around the perimeter of wetlands; and,
- Surveyors actively searched ground-level habitat including surface rocks, underneath hard litter, and at the base of vegetation for frogs.

2.7 Avifauna and Bat Surveys

2.7.1 Bird Utilisation

Bird utilisation surveys are the most commonly used method for generating quantitative data on bird use of a potential wind farm site. Bird utilisation surveys were conducted over Winter (4-6 June and 11-13 June 2019) and Spring (2-4 October 2019, 30 and 31 October 2019, 1 November 2019, and 6-8 November 2019).

The bird utilisation surveys were designed to comply with the guidelines described in *AusWEA – Wind Farms and Birds: Interim Standards for Risk Assessment* (2005). According to these guidelines, bird utilisation surveys are undertaken to ascertain:

- The species composition of birds that use the study area;
- The frequency with which each of those species use the study area;
- The height at which each of these species fly in the study area; and,
- The distribution of these species across the landscape.

Bird utilisation surveys are a minimum requirement for proposed wind farm sites and are used to inform the design of higher-level investigations, if required. The total number of point counts was determined based on both the habitat conditions of the study area and the number of turbines proposed, in addition to any existing data that has already been collected (e.g. detailed significant species data).

2.5.1.1 AusWEA Wind Farms and Birds: Interim Standards for Risk Assessment

The Australian Wind Energy Association (AusWEA 2005) has developed interim standards for risk assessment of birds for wind farm developments in Australia. This document outlines the type of investigations required, the order in which they should be undertaken and a systematic approach for assessing risk of bird impact at wind farms. This process allows for more detailed studies should a potentially significant risk be identified during preliminary studies.

The AusWEA (2005) interim standards recommend three levels of investigations, with each level involving increasing levels of detail. These levels include:

- Level 1 investigations provide an initial assessment of the risk of significant bird impacts from the operation of the proposed wind farm; Level One investigations involve a regional overview, review of existing data, an indicative bird utilisation survey and roaming surveys.
- Level 2 investigations refine the risk assessment from the Level One investigation, using more intensive methods. Level Two investigations involve roaming surveys and risk modelling.
- Level 3 investigations are initiated if the results of the Level Two investigations indicate a greater than low level of residual risk of significant bird impacts from the operation of the proposed wind farm. Level Three investigations involve population assessment and population viability analysis.



For the proposed wind farm development a Level One investigation was undertaken.

The interim standards also recommend consultation with the wind farm developer and key representatives of agencies that assess and approve development to:

- Agree on the issues, questions and objectives of bird impact risk assessment studies;
- Agree on the consequence and, where relevant, likelihood criteria that apply to the results of the studies; and,
- Where required, agree on the nature and effectiveness of mitigation measures.

2.5.2.1 Fixed Point Bird Counts

Zoologists, experienced in bird identification, undertook the fixed-point count surveys to the specifications outlined below. 10×42 binoculars were used to identify the bird to species, or for some species, generic level (e.g. non-calling Raven species).

The following was undertaken as part of the fixed-point bird counts:

- Eight locations were established at which to undertake fixed point counts. The locations chosen were to ensure that a range of habitat types were represented in the sample, including two outside of the study area near waterbodies (Figure 5);
- The search radius from the point was at least 100 metres for small birds and up to 800 metres for large birds (e.g. birds of prey, waterbirds), or further, if accurate identification to species level was achievable, using prominent landmarks;
- The duration of each fixed-point count was 20 minutes;
- The height at which each bird flew through the survey area was estimated to the nearest 10 metres;
- The direction of flight of each bird was recorded to the nearest 45 degrees of the compass;
- Each point was surveyed at different times of day (e.g. early morning, late morning, early afternoon and late afternoon) to account for diurnal differences in bird activity; and,
- Each point was surveyed eight times over the course of the survey period.

In addition to bird species recorded during the fixed-point count surveys, incidental observations of bird species were recorded while travelling between point counts and during other field-based activities. Birds seen adjacent to the study area were also recorded. Where suitable habitat for wading birds (principally Chradriiformes) and other waterbirds (ducks and herons) was observed, this habitat was surveyed for these species as per the 'Industry guidelines for avoiding, assessing and mitigating impacts on EPBC Act listed migratory shorebird species' (DoEE 2017).

Two fixed-point bird counts were taken outside of the study area (Figure 5). Site X was located north of the study area, along Narracan Creek. Site Z was located south of the Darlimurla Forest Block to the south-east of the study area, adjacent to a wetland. Both sites were selected, to detect the presence of water-dependent species, including the potential for migratory birds. This approach was also taken to detect 'Species of Concern', including significant species and/or species with specialised habitat requirements (Lumsden *et al.* 2019).

To detect the presence of Wedge-tailed Eagles *Aquila audax* in the study area, searches for nests were undertaken during bird utilisation surveys.



2.7.2 Bat Surveys

Bat surveys were undertaken in accordance with Commonwealth *Survey Guidelines for Australia's threatened bats* (DEWHA 2010b). To detect the presence of microbat species bat detectors (Songmeter SM4BAT FS) were deployed across three days in October (2-4 October 2019) and retrieved on 1 November 2019 (i.e. left out for 29 days). Bat detector locations were chosen, based on geography and habitat type to capture a representative sample of the study area. Weller and Zabel (2002 found detectors placed at a height of 1.4 metres recorded 30% more calls than those placed on the ground. This method will be adopted, at selected locations within the study area.

Targeted Grey-headed Flying-fox surveys were also conducted at dusk during the Spring bird utilisation surveys.

2.7.3 Forest Owls

Nocturnal surveys were undertaken in accordance with Commonwealth *Survey Guidelines for Australia's threatened birds* (DEWHA 2010c), the survey standards for Powerful Owl, Sooty Owl and Masked Owl (DSE 2011b, 2011c, 2011d), and broadly in accordance with Wintle *et al.* (2005). Target species included Powerful Owl *Ninox strenua*, Masked Owl *Tyto novaehollandiae*, Barking Owl *Ninox connivens* and Sooty Owl *Tyto tenebricosa*. Sites were selected based on the presence of remnant vegetation and/or hollow-bearing trees, and the location of previous records (Figure 2c, 2p and 2q). Survey involved call playback, spotlighting and active searching for nest and roosting trees.

The calls of each species were broadcast through a hand-held speaker to attract them to the survey site or to elicit a response. This was followed by listening and spotlighting in the immediate area to locate any owls attracted to the site. This technique relies on the fact that most species of owl are territorial and use calls as a method of defending their territory from individuals of their own species. Call-playback for owls was undertaken over eight nights of spotlighting (12-16 November 2018, 2-4 October 2019 and 30-31 October 2019), during a suitable season and weather conditions conducive to detect the targeted species. Survey methods are outlined below:

- Nocturnal call playback surveys were conducted under clear and still weather conditions (avoiding windy, rainy conditions);
- Call-play back was undertaken in areas of potentially suitable habitat for forest owls to maximise detection. Approximately 20 minutes of call-playback was undertaken at each site as follows:
 - o 5 minutes initial passive listening;
 - o 2-minutes of call playback;
 - o 2-minutes of listening;
 - o Repeat method for each species

Note: if a bird responded to call-playback, call-playback for that species was ceased to avoid disturbance; and

• Owl calls were broadcast in the following sequence: Powerful Owl, Sooty Owl, Barking Owl and Masked Owl.



3 RESULTS

A total of 65 flora species (including 51 native species and 14 introduced species), and 78 fauna species (71 native species and seven introduced species) were recorded during the detailed field surveys (Appendix 2.2 and 3.1).

3.1 Vegetation Condition

3.1.1 Patches of Native Vegetation

Two modelled bioregions intersect the study area: Gippsland Plain and Strzelecki Ranges. However, considering the geographic context of the study area and following native vegetation assessments, there is a high level of confidence that all EVCs surveyed are representative of the Strzelecki Ranges bioregion. A defining characteristic of the Strzelecki Ranges bioregion is that the locality is within the Strzelecki Ranges themselves. The geography of the study area consists of moderate to steep slopes with sandstone, siltstone, shales and swampy alluvial fans in the depressions. The mapped native vegetation includes Damp Forest and Lowland Forest, which are dominant EVCs for this bioregion. In contrast, the Gippsland Plain is comprised of flat low lying coastal and alluvial plains with undulating terrain which is not representative of the study area.

Native vegetation within the study area is representative of seven EVCs, including Aquatic Herbland (EVC 653), Damp Forest (EVC 29), Herb-rich Foothill Forest (EVC 23), Lowland Forest (EVC 16), Swamp Scrub (EVC 53), Swampy Woodland (EVC 937) and Tall Marsh (EVC 821).

This assessment is broadly consistent with (Pre-1750s) DELWP modelled EVCs for the locality, with four modelled EVCs aligning with vegetation mapping: Damp Forest, Herb-rich Foothill Forest, Lowland Forest, Swamp Scrub (Figure 2).

A total of 241.04 hectares of mapped native vegetation (excluding scattered trees) was mapped within the study area. In addition, 46.96 hectares of modelled Current Wetland is also within the study area. Specific details relating to mapped EVCs identified in or adjacent to the impact area during 2018-20 surveys and their Biodiversity Conservation Status (BCS) are provided below, with a summary of the extent of each vegetation type provided below (Table 5).

Bioregion	EVC	BCS	Mapped Area (ha)	
	Aquatic Herbland (EVC 653)	Not specified	0.69	
Strzelecki Ranges	Damp Forest (EVC 29)	Endangered	65.62	
	Herb-rich Foothill Forest (EVC 23) Endangered		115.00	
	Lowland Forest (EVC 16)	Vulnerable	44.53	
	Swamp Scrub (EVC 53)	Endangered	0.11	
	Swampy Woodland (EVC 937)	Endangered	14.34	
	Tall Marsh (EVC 821)	Not specified	0.75	

 Table 5. Extent of mapped vegetation type (EVC) and BCS within the surveyed area.



3.1.1.1 Aquatic Herbland

Aquatic Herbland is typically a permanent to semi-permanent wetland dominated by submerged or floating to emergent aquatic herbs and sedges. It generally occurs within continuously inundated wetlands and floodplains where creeks and rivers broaden and decrease in flow (Oates and Taranto 2001).

Aquatic Herbland is present within some permanent waterbodies (dams) in the study area, with most patches dominated by one of, or a combination of Tall Spike-sedge *Eleocharis sphacelata*, Common Reed *Phragmites australis* or Rush *Juncus* spp. Although these wetlands have previously been modified and do not constitute natural wetlands, they support a range of indigenous aquatic herbs, sedges and rushes with eucalypts often along the fringes.

Tall aquatic species present in low densities, included Tall Rush *Juncus procerus*. Submerged and floating aquatic species include Ferny Azolla *Azolla pinnata*, Round Water-starwort *Callitriche muelleri* and Slender Knotweed *Persicaria decipiens*. Species present along the fringes of the waterbodies include Common Spike-sedge *Eleocharis acuta*, Swamp Club-sedge *Isolepis inundata* and Billabong Rush *Juncus usitatus* (Plate 1 and 2).



Plate 1. Aquatic Herbland within the study area (Ecology and Heritage Partners Pty Ltd 22/03/2019).



Plate 2. Juncus sp. within the study area (Ecology and Heritage Partners Pty Ltd 22/03/2019).

3.1.1.2 Damp Forest

Damp Forest grows on a wide range of geologies on well-developed generally colluvial soils on a variety of aspects, from sea level to montane elevations. Dominated by a tall eucalypt tree layer to 30m tall over a medium to tall dense shrub layer of broad-leaved species typical of wet forest mixed with elements from dry forest types. The ground layer includes herbs and grasses as well as a variety of moisture-dependent ferns (DELWP 2020c).

Canopy trees observed included Swamp Gum *Eucalyptus ovata* and Mountain Grey Gum *Eucalyptus cypellocarpa* along with midstorey species such as Blackwood *Acacia melanoxylon*, Prickly Moses *Acacia verticillata* and Blanket Leaf *Bedfordia arborescens*. Patches composed of only understorey species were typically dominated by Bracken *Pteridium esculentum*, Common Bulrush *Typha domingensis* and Common Reed *Phragmites australis* (Plate 3 and 4).





Plate 3. Damp Forest within the study area (Ecology and Heritage Partners Pty Ltd 21/03/2019).



Plate 4. Damp Forest within the study area (Ecology and Heritage Partners Pty Ltd 21/03/2019).

3.1.1.3 Herb-rich Foothill Forest

Herb-rich Foothill Forest is typically an open forest with an understorey supporting shrubs and bracken with a diversity of grasses and herbs. The overstorey is typically dominated by Messmate Stringybark *Eucalyptus obliqua* and Narrow-leaf Peppermint *Eucalyptus radiata*, however several other eucalypt species can also occur. It generally occurs on relatively fertile, well-drained soils in foothill areas with moderate rainfall (Oates and Taranto 2001).

Herb-rich Foothill Forest is the dominant EVC within the study area and generally occurs south of the ridge line on the south-facing slopes (Figure 2). Although Messmate Stringybark and Narrow-leaf Peppermint are present, the dominant overstorey species is Mountain Grey-gum *Eucalyptus cypellocarpa*. The understorey component ranges from dominance by shrubs, herbs and native grasses to introduced pasture grasses.

Typical native species present in the understory include Austral Bracken, Hop Goodenia *Goodenia ovata*, Prickly Moses, Weeping Grass *Microlaena stipoides var. stipoides*, Wattle Mat Rush *Lomandra filiformis*, Common Heath *Epacris impressa*, Thatch Saw-sedge *Gahnia radula*, and Dusty Miller *Spyridium parvifolium*.





Plate 5. Herb-rich Foothills Forest within the study area (Ecology and Heritage Partners Pty Ltd 22/03/2019).



Plate 6. Herb-rich Foothills Forest within the study area (Ecology and Heritage Partners Pty Ltd 14/11/2018).

3.1.1.4 Lowland Forest

Lowland Forest is typically an open forest dominated by Messmate Stringybark and Narrow-leaf Peppermint with an understorey of shrubby ericoid species, saw-sedges and wire-grasses. It generally occurs within lowland plains and lower foothill slopes on moderately fertile soils (Oates and Taranto 2001).

Lowland Forest generally occurs within the drier areas on north and east-facing slopes within the far eastern and far western portion of the study area (Figure 2). It is generally dominated by Messmate Stringybark, Narrow-leaf Peppermint and Silverleaf Stringybark *Eucalyptus cephalocarpa*. However, Lowland Forest also supports Mountain Grey-gum *Eucalyptus cypellocarpa* and Manna Gum *Eucalyptus viminalis* subsp. *viminalis* (Plate 7 and Plate 8). In most cases, areas containing Lowland Forest vegetation are contiguous with remnant vegetation in adjoining properties to the east and west of the study area (Figure 2).

The understorey within Lowland Forest mapped within the study area is generally of high quality, supporting a high cover of indigenous shrubs, sedges, herbs and grasses including Blackwood Wattle, Prickly Tea-tree *Leptospermum continentale*, Trailing Ground-berry *Acrotriche prostrata*, Tall Sundew *Drosera auriculata*, Common Raspwort *Gonocarpus tetragynus*, Shining Pennywort *Hydrocotyle sibthorpiodes*, Common Heath, and Weeping Grass.



Plate 7. Lowland Forest within the study area (Ecology and Heritage Partners Pty Ltd 22/03/2019).



Plate 8. Lowland within the study area (Ecology and Heritage Partners Pty Ltd 13/11/2018).

3.1.1.5 Swamp Scrub

Swamp Scrub typically occurs at low elevations along nutrient rich streams or on poorly drained sites. It is generally dominated by thickets of Swamp Paperbark *Melaleuca ericifolia* which out-compete other species. Ground cover often consists of herbaceous species and moss/lichen/liverworts. Swamp Scrub occurs as small pockets in gullies and natural depressions within the study area.

3.1.1.6 Swampy Woodland

Swampy Woodland generally occupies streambanks within the foothills and plains, and typically comprised of a combination of shrubs and tussock grasses underneath a eucalypt canopy (DELWP 2020c).

Swampy Riparian Woodland is located throughout the impact area in association with creeklines (Figure 2). A total of five habitat zones are present, with most zones supporting a Swamp Gum overstorey, with Woolly Teatree *Leptospermum lanigerum* and Prickly Teatree *Leptospermum continentale* dominating the shrub layer. Tussock grasses and other graminoids were typically absent from this EVC (Plate 9 and 10).





Plate 9. Swampy Woodland within the study area (Ecology and Heritage Partners Pty Ltd 22/03/2019).



Plate 10. Swampy Woodland within the study area (Ecology and Heritage Partners Pty Ltd 21/03/2019).

3.1.1.7 Tall Marsh

Tall Marsh (EVC 821) occurs primarily on estuarine sands, peaty soils and silty clays in areas with an average rainfall of approximately 600mm. Occurring close to open grasslands, Tall Marsh is generally dominated by Common Reed *Phragmites australis* and Cumbungi *Typha* spp.

Small patches of native vegetation identified as Tall Marsh were identified across the study area in both the northern and southern sections (Plate 11 and 12).



Plate 11. Tall Marsh within the study area (Ecology and Heritage Partners Pty Ltd 22/03/2019).



Plate 12. Tall Marsh within the study area (Ecology and Heritage Partners Pty Ltd 22/03/2019).

3.1.2 Large Trees and Scattered Trees

A total of 379 large trees in patches (not including Strzelecki Gums) were recorded adjacent to the impact area, however the majority will be retained. 96 large trees are proposed to be directly impacted. When a 17-metre buffer is applied to the impact area, the number of large trees directly and indirectly impacted is 154 large trees. The most common species recorded were Mountain Grey Gum, Messmate and Manna Gum.

Eighty-two large scattered trees and 41 small scattered trees (not including Strzelecki Gums) were recorded in or adjacent to the impact area. In addition, a total of 146 Strzelecki Gums (including 14 large scattered



trees) were recorded (Plate 13). Strzelecki Gum will not be impacted by the proposed development, as the infrastructure layout has been modified to avoid this species (i.e. based on the revised Layout v2.2).



Plate 13. Strzelecki Gum scattered tree (Ecology and Plate 14. Large tree within patch in study area (Ecology Heritage Partners Pty Ltd o6/08/2019).



and Heritage Partners Pty Ltd 22/03/2019).

3.1.3 Introduced and Planted Vegetation

3.1.3.1 Introduced Vegetation

Current land uses such as forestry operations and agriculture, have resulted in the introduction of non-native vegetation, particularly in road reserves. Disturbed areas are dominated by environmental weeds such as Cocksfoot Dactylis glomerata and Paspalum Paspalum spp.

Noxious weeds are present throughout the study area, with scattered occurrences of Soursob Oxalis pescaprae and Spear Thistle Cirsium vulgare, along with the Weeds of National Significance (WONS): African Boxthorn Lycium ferocissimum and Blackberry Rubus fruticosus spp. agg.

3.1.3.2 Planted Vegetation

Planted vegetation within the study area is dominated by Pine Pinus radiata plantation coupes. Tasmanian Blue gum *Eucalyptus globulus* plantations are also present.

3.1.4 Fauna Habitat

The study area contains patches of remnant native vegetation with a high density of large trees, which provide important habitat for an array of native species. Arboreal mammals such as gliders and many species of birds (i.e. parrots, owls) utilise tree hollows for nesting and/or denning. The largest patch (320 hectares in area) adjoining the eastern boundary of the study area is referred to as the Darlimurla Forest Block (Biosis 1998). Sayers Trig Bushland Reserve (north) and Mirboo North Regional Park (south) are also directly adjacent to the study area and combined with remnant vegetation in road reserves (e.g. large trees), enhance connectivity and act as dispersal corridors for fauna. While the native vegetation within the study area is patchy, there is connectivity along road reserves, to riparian corridors or to larger patches of native vegetation within reserves or regional/state parks bordering the study area.



Riparian habitat acts as important dispersal corridors for native flora and fauna. The Morwell River to the east connects with Stony Creek which passes through the study area. Such connectivity is important in a landscape that has largely been cleared for agricultural purposes. Wildlife corridors and 'stepping stones' of vegetation have numerous benefits to native flora and fauna populations, particularly in modified landscapes where much of the surrounding vegetation is restricted to linear strips along roadsides.

Fauna of interest (non-threatened) recorded in the study area during the site surveys include Wedge-tailed Eagle *Aquila audax*, Koala and Yellow-tailed Black-Cockatoo *Calyptorhynchus funereus*. Koala was observed in remnant forest patches within the study area during nocturnal spotlighting surveys (Figure 2c). It was also heard during nocturnal surveys. It is not expected that the proposed wind farm will have an impact on the local Koala population(s), as the area of native vegetation proposed to be removed is primarily restricted to existing tracks or cleared areas (i.e. pine plantations) and does not intersect any larger forest patches. It is understood that the *National Koala Conservation and Management Strategy 2009 – 2014* (DEWHA 2009b) will be referred to during the final planning stages of the proposed wind farm.

3.2 Avifauna and Bat Surveys

3.2.1 Bird Utilisation

Fifty-five native species of birds were recorded, comprising 1,285 individual birds, during the 64 fixed-point bird counts and incidental surveys. Four bird species were recorded 50% or more of the time during the survey period: Australian Magpie *Gymnorhina tibicen* 78%, Crimson Rosella *Platycercus elegans* 97%, Superb Lyrebird *Menura novaehollandiae* 59% and Yellow-tailed Black Cockatoo *Calyptorhynchus funereus* 67%. No significant bird species were observed during the fixed-point count surveys.

A total of 64% (289 of 449) of bird observations made during the point counts were of individuals that were either on the ground or flying at or below the Rotor Swept Area. Birds observed flying at Rotor Swept Area include Yellow-tailed Black Cockatoo, Little or Australian Raven and Australian Magpie. All species observed within the Rotor Swept Area were common birds and not listed as threatened on DELWP's Advisory list, or listed under the EPBC Act or FFG Act. No birds recorded during the bird utilisation surveys, or recorded during the detailed field surveys are defined as 'species or interest' as outlined in Lumsden *et al.* (2019) (see Section 6.5).

3.2.2 Bat Surveys

Five native bat species (all common in the local area) were detected during the Anabat surveys, including White-striped Freetail Bat *Tadarida australis*, Eastern False Pipistrelle *Falsistrellus tasmaniensis*, Gould's Wattled Bat *Chalinolobus gouldi*, Chocolate Wattled Bat *Chalinolobus morio* and Little Forest Bat *Vespadelus vulturnus* (Table 6). With the exception of White-striped Freetail Bat, which is known to regularly fly within Rotor Swept Area, the remainder are expected to forage at lower heights around vegetation and waterbodies. Although nocturnal and Anabat surveys were undertaken across the study area over several nights, no significant species (e.g. Grey-headed Flying-fox, Common Bent-wing Bat or Yellow-bellied Sheathtail-bat) were detected within, or adjacent to the study area.



partners

 Table 6. Bat species detected across the study area during Anabat surveys.

Site	BS-01	BS-02	BS-05	BS-o6
Number of Detections	330	11,277	16,496	14,052
Species				
White-striped Freetail Bat Tadarida australis	✓	✓	✓	-
Eastern False Pipistrelle Falsistrellus tasmaniensis	-	✓	✓	~
Gould's Wattled Bat Chalinolobus gouldi	✓	✓	1	~
Chocolate Wattled Bat Chalinolobus morio	-	-	✓	✓
Little Forest Bat Vespadelus vulturnus	✓	✓	✓	✓
Not identified to species level				
White-striped Freetail Bat or Yellow-bellied Sheath-tail Bat Tadarida australis / Saccolaimus flaviventris	-	-	~	-
Nyctophilus spp. Nyctophilus geoffroyi / Nyctophilus gouldi	-	✓	✓	-
Forest Bat spp. Vespadelus darlingtoni / V. Regulus	✓	✓	✓	1
Eastern False Pipistrelle or Eastern Broad-nosed Bat		-	√	✓

3.2.3 Forest Owls

Although nocturnal surveys and active searching for evidence of the targeted forest owl species (i.e. pallets, white-wash, prey remains and/or use of hollows) in suitable habitats was undertaken across suitable habitats within the study area none of the targeted owls were detected. There is a moderate to high likelihood that Powerful Owl uses native vegetation within the study area for foraging and roosting activities, although the other owl species are less likely to occupy habitat within the study area.

3.3 Terrestrial Fauna Surveys

3.3.1 Habitat Connectivity

Adjoining the eastern boundary of the study area is approximately 320 hectares of remnant vegetation, referred to as the Darlimurla Forest Block. Sayers Trig Bushland Reserve (north), Mirboo North Regional Park (south west) and Mount Worth State Park (west) are also located several kilometres outside of the study area. Although these areas are not directly connected to the study area, there is a potential for more mobile fauna (e.g. birds and mammals) to move between these larger consolidated areas of habitat and the study area (e.g. through remnant native vegetation along roadsides). While the native vegetation within the study area largely occurs as isolated patches, some are connected to riparian corridors or vegetation within road reserves (e.g. Strzelecki Highway) or larger areas of forest adjoining the study area.

Riparian habitat acts as important dispersal corridors for native flora and fauna. The Morwell River to the east connects with Stony Creek which passes through the study area. Such connectivity is important in a landscape that has largely been cleared for agricultural purposes. Wildlife corridors and 'stepping stones' of vegetation have numerous benefits to native flora and fauna populations, particularly in modified landscapes where much of the surrounding vegetation is restricted to linear strips along roadsides. Some of the key benefits of habitat patches and wildlife corridors associated with the maintenance of biodiversity on a local and landscape level include:

• Protection and ongoing maintenance of ecosystem functionality through the reduction of threatening processes (erosion, weed spread, hydrological alterations);



- Protection for populations of threatened species, or disturbance sensitive species (e.g. orchids) that may have been lost from the surrounding landscape;
- Provision of habitat (refuge, shelter, breeding opportunities) for a range of fauna either residing within corridors, or moving through the landscape;
- Maintenance of species richness and diversity;
- A source of seed dispersal for flora species sensitive to moderate levels of disturbance;
- Immigration of animals to supplement declining populations, thus reducing the likelihood of local extinctions;
- Availability of habitat for reintroduction following extinction events;
- Prevent demographic changes occurring in populations that may result from prolonged isolation from other populations of the same species by aiding gene flow, thus enhancement of genetic variation and prevention of inbreeding; and,
- Facilitating fauna movement through modified landscapes to more optimal habitats.

3.3.2 Ground-dwelling Fauna and Arboreal Mammals

Incidental records of common bird and mammal species were recorded during field assessments (Appendix 3.1). Species include Swamp Wallaby *Wallabia bicolor* and Short-beaked Echidna *Tachyglossus aculeatus* and Crimson Rosella *Platycercus elegans*. A variety of common ground-dwelling species, including Common Wombat *Vombatus ursinus* and Common Brushtail Possum *Trichosurus vulpecula* were detected during camera trapping, while arboreal mammals (Sugar Glider *Petaurus breviceps*, Common Brushtail Possum and Common Ring-tailed Possum *Pseudocheirus peregrinus*) were also detected during spotlighting surveys.

While targeted surveys for Greater Glider were undertaken in potentially suitable habitat, under suitable survey conditions (warm, still nights, with no rain, fog or bright moonlight), the species was not recorded within the study area.

3.3.3 Growling Grass Frog Surveys

Two Growling Grass Frogs were observed during nocturnal surveys on the 14 November 2018 near a small pool/creekline in the centre of the study area (Plate 15) (Figure 2j - 2m). They were recorded on either side of an existing dirt track, on the grassy banks of a small pool with fringing vegetation during call playback and spotlighting surveys. On the night when Growling Grass Frog was detected, it was a clear sky, ambient air temperature of 20.3°C, slight wind (25.9 kph), 55% relative humidity and no rainfall. A large chorus of Growling Grass Frog was also heard on 2 October 2019 at Luxford Pond (Figure 2I).

Other common species, including Common Froglet *Crinea signifera*, Striped Marsh Frog *Limnodynastes peronii*, Peron's Tree Frog *Litoria peronii* and Eastern Banjo Frog *Limondynastes dumerilii* (Plate 16) were recorded at several survey locations (e.g. wetlands, depressions, dams, creeklines) within the study area during site surveys (Plate 16).





Plate 15. Growling Grass Frog within the study area (Ecology and Heritage Partners Pty Ltd 14/11/2018).



Plate 16. Eastern Banjo Frog within the study area (Ecology and Heritage Partners Pty Ltd 15/11/2018).

3.3.4 Aquatic Fauna Habitat

Natural creeklines and pools exist throughout the study area. Artificial wetlands are also present and have been created by either being dug out or by damming a section of the catchment. The majority of dams provide moderate to high quality habitat to a diversity of aquatic fauna, including common native fish species. Artificial dams within and adjacent to the study area support a varying cover of aquatic habitat features (i.e. aquatic vegetation and good water quality), and have limited connectivity to downstream waterways which is likely to restrict the movement of aquatic species. The Morwell River flows north-south to the east of the study area and a number of wetlands, formed from natural depressions are present within and surrounding the study area.

3.4 Nationally Significant Values

Matters of National Environmental Significance (NES) are listed and protected under the EPBC Act. Matters of NES relating to biodiversity are discussed below and are based on the results of the PMST (DAWE 2020), the review of literature and the results of field surveys.

3.4.1 Flora

The VBA contains records of four nationally significant species previously recorded within 10 kilometres of the study area (DELWP 2018a) (Appendix 2.4) (Figure 3). The PMST nominated an additional five nationally significant species which have not been recorded in the locality but have the potential to occur (DAWE 2020; Appendix 2.4). Strzelecki Gum was recorded at multiple locations throughout the study area (Figure 2h, 2j, 2l, 2m). All records were associated with Herb-rich Foothill Forest and Swampy Woodland. As part of the design phase of the project, all Strzelecki Gums and their Tree Protection Zones (TPZs) have been avoided through the adjustment of the development footprint.

Of the nine nationally significant flora species that are known to, or that are predicted to occur within the locality, four were considered to have a low to moderate likelihood of occurrence within the study area (Appendix 2.4) (Table 7).



 Table 7. Nationally significant flora within the study area.

Species	Suitable habitat within the study area	Known records
Strzelecki Gum Eucalyptus strzeleckii	Targeted surveys recorded the species along watercourses and wetter areas of Swampy Woodland and Herb-rich Foothill Forest (Ecology and Heritage Partners 2019, 2020).	A large number of records are located along roadsides and watercourses in the centre of the study area (Figure 2). The impact area avoids areas containing Strzelecki Gum (i.e. no trees are proposed to be impacted).
River Swamp Wallaby- grass Amphibromus fluitans	The species is associated with wetland, and low- lying swampy habitat. There is potentially suitable habitat for this species in very small areas within the impact area (i.e. low-lying drainage lines and waterbodies.	Not recorded within the study area during recent surveys. There have been recent records (dated 2003) of this species approximately 750 metres to the north east of Turbine 25 and south of Stocks Road (DELWP 2018a) (Figure 3). This species has a low-moderate likelihood of occurring within the proposed impact area.
Matted Flax-lily Dianella amoena	The species typically occurs in native grassland areas, outside of the Strzelecki Ranges (studyarea) across the low-lying grassland plains.	Not recorded within the study area during recent surveys. This species has a low-moderate likelihood of occurring within the proposed impact area.
Dwarf Cypress-pine Callitris oblonga subsp. oblonga	This species is not considered indigenous to Victoria as its natural population is limited to disjunct sites in north-eastern Tasmania and in NSW on the eastern edge of the New England Tablelands and on the Corang River near Nerriga (DEWHA 2008). As such, there is no suitable habitat for this species within the study area.	Not recorded within the study area during recent surveys. There are two previous records (dated 1998) within the study area (Figure 3). This species has a low-moderate likelihood of occurring within the proposed impact area.

3.4.2 Fauna

The VBA contains records of seven nationally significant fauna species previously recorded within 10 kilometres of the study area (DELWP 2018a) (Appendix 3.2). The PMST nominated an additional 11 nationally significant species which have not been previously recorded but have the potential to occur in the locality (DAWE 2020). The majority of these species are located in areas of relatively high quality, undisturbed habitat (i.e. Morwell National Park and Mirboo North Regional Park), or waterways and roadsides outside of the study area (Figure 4).

Of the 18 nationally significant fauna species that are known to, or are predicted to occur within the locality (DAWE 2020), a resident population of one species (Growling Grass Frog) is present within the study area (i.e. Luxford Pond and other waterbodies) (Figure 2j and 2l). Two additional species have a high (Grey-headed Flying-fox) or moderate likelihood (Greater Glider) of occurring / using habitat resources within the study area (Appendix 3.2) (Table 8). The likelihood of additional nationally significant fauna occurring within or adjacent to the impact area is considered low as a result of the field surveys and due to the absence of suitable habitat (Appendix 3.2).



partners

 Table 8. Nationally significant fauna within the study area.

Species	Suitable habitat within the study area	Known records
Growling Grass Frog Litoria raniformis	The species was recorded at a pool in the centre of the study area, just south of Clarks Road (Figure 2j).	A resident Growling Grass Frog population was recorded at multiple sites (e.g. Luxford Pond and other waterbodies) within study area during the 2019/20 breeding period (Figure 2j and 2l). The species has previously been recorded (1997) from Luxford Pond (DELWP 2018a) (Figure 4).
Greater Glider Petauroides volans	The species is not common within the Gippsland Plain and requires large hollows to nest and den (Menkhorst 1995). While stands of large trees with hollows are present, often in the form of isolated patches of forest, exist within the study area, most are part of road reserves and therefore do not provide large patches of consolidated habitat for the species.	Greater Glider was not detected during targeted surveys undertaken within the study area. There are several documented records of Greater Glider approximately 300 metres east of the study area (Figure 4). Resident populations occur to the south and south west of the study area (i.e. Mirboo North Regional Park and comparatively larger consolidated forest habitat south of Creamery Road along Stony Creek and remnants south of the creek) (DELWP 2018a). There is a potential for the species to occur in isolated, semi-connected patches of forest, although the proposed development will not result in the removal of suitable habitat (including suitable hollow- bearing trees or large mature trees that may support suitable den sites in the future).
Grey-headed Flying-fox Pteropus poliocephalus	The species was formerly an autumn-winter visitor to areas throughout Victoria; however, it has now established permanent and seasonal colonies throughout the state. The species is capable of nightly flights of up to 50 kilometres from roost sites to forage on the nectar and pollen of native and introduced plant species. Flowering eucalypts provide potentially suitable habitat for the species within the study area.	Grey-headed Flying-fox was not detected during field surveys (including nocturnal surveys that were undertaken over several nights within the study area). Although the species has not been documented as occurring within 10- kilometres of the study area, there are several records from within 20 kilometres of the study area (DELWP 2018a). There is a high likelihood that small numbers of the species would fly over the study area on an infrequent or occasional basis during dispersal between camps between Melbourne and East Gippsland.
Southern Brown Bandicoot Isoodon obesulus obesulus	Southern Brown Bandicoot occupies a variety of habitats and prefers areas with contain dense understorey vegetation (e.g. Swamp Scrub, heath, dense blackberry and/or Gorse thickets) where individuals can seek cover. There is marginal habitat for this species within the study area.	Southern Brown bandicoot was not detected during field surveys (including targeted surveys within the study area). The species has previously been recorded in the study area (1973) along Silver Creek, north of Smiths Road (Figure 4). The most recent record is from outside of the study area (VBA record in 1978). The species is considered to have a low likelihood of occurring in the study area based on the results of the site surveys (including targeted surveys) time since last record, and the lack of highly suitable habitat for the species.
Dwarf Galaxias Galaxiella pusilla	There is potential suitable habitat for this species in low-lying drainage lines and water courses. However, there is not suitable habitat within the proposed impact area.	Targeted surveys for Dwarf Galaxias were not undertaken given that species is considered to have a low likelihood of occurrence based on the lack of available habitat. The species has not previously been recorded within the study area and there is one documented record (2012) approximately 14 kilometres north-east of the study area (DELWP 2018a). While the proposed development will involve the removal of some native vegetation along existing tracks, it is unlikely to impact or disturb creeklines, swamps or riparian habitats.



3.4.2.1 Ramsar Wetlands and Migratory Species

The closest Ramsar wetland is the Corner Inlet, located approximately 35 kilometres to the south of the study area. The proposed development will not impact this Ramsar site or any other Ramsar wetlands.

Migratory species listed under the EPBC Act are those protected under international agreements to which Australia is a signatory. These include the Japan Australia Migratory Bird Agreement (JAMBA), the China Australia Migratory Bird Agreement (CAMBA), the Republic of Korea Migratory Bird Agreement (ROKAMBA), and the Bonn Convention on the Conservation of Migratory Species of Wild Animals. Migratory species are considered matters of NES under the EPBC Act.

While migratory bird species (e.g. Latham's Snipe *Gallinago hardwickii*) may occasionally inhabit the study area, the study area is not considered to be classed as an 'important habitat' as defined under the EPBC Act Policy Statement 1.1 Principal Significant Survey Guidelines (DoE 2013), in that it does not contain:

- Habitat utilised by a migratory species occasionally or periodically within a region that supports an ecologically significant proportion of the population of the species;
- Habitat utilised by a migratory species which is at the limit of the species range; or,
- Habitat within an area where the species is declining.

Several EPBC Act-listed migratory species have previously been recorded within a 10-kilometre radius of the study area (DELWP 2018a). Suitable habitat within the study area for EPBC Act migratory species is limited to the small low-lying areas (drainage lines and creeks) that would be inundated periodically, and the primary species that would use these habitats include Latham's Snipe. The main areas of suitable habitat for migratory species is several kilometres to the south the study area (i.e. in intertidal areas along the coast and throughout Corner Inlet and also Gippsland Lakes Ramsar sites).

In addition, as outlined in DoEE (2017):

'Important habitats in Australia for migratory shorebirds under the EPBC Act include those recognised as nationally or internationally important. The widely accepted and applied approach to identifying internationally important shorebird habitat throughout the world has been through the use of criteria adopted under the Ramsar Convention on Wetlands. According to this approach, wetland habitat should be considered internationally important if it regularly supports:

- 1 per cent of the individuals in a population of one species or subspecies of waterbird OR
- a total abundance of at least 20 000 waterbirds.

Nationally important habitat for migratory shorebirds can be defined using a similar approach to these international criteria, i.e. if it regularly supports:

- 0.1 per cent of the flyway population of a single species of migratory shorebird OR
- 2000 migratory shorebirds OR
- 15 migratory shorebird species'.

Based on the criteria outlined above no habitat within or immediately adjacent to the study area constitutes important habitat for migratory species. In addition, whilst individuals or small numbers of Latham's Snipe may occupy habitats on an occasional basis, there is no important or limiting habitat for this species within study area. Latham's Snipe does not commonly aggregate in large flocks or use the same habitats as many other migratory shorebird species. Consequently, habitat important to this species is not regularly identified by applying the criteria outlined above, and different criteria are applied (DoEE 2017).

While it is possible that small numbers of migratory birds could fly over the site during migration, it has been well documented that shorebirds typically fly between 0.5 and six kilometres in elevation during migration, well above the tip of the proposed turbines (Williams *et al.* 1981; Piersma *et al.* 1990; Tulp *et al.* 1994). Owing



of these factors, it is considered that the likelihood of migratory bird mortality through turbine collisions is low and that the proposed wind farm is unlikely to have a significant impact on any migratory species.

3.4.3 Communities

One nationally listed ecological community Gippsland Red Gum (*Eucalyptus tereticornis* subsp. *mediana*) Grassy Woodland and Associated Native Grassland is a listed ecological community that is predicted to potentially occur within the study area (DAWE 2020). Due to the absence of Gippsland Red-gum (Plains Grassy Woodland EVC) and other key indicator species, Gippsland Red Gum Grassy Woodland and Associated Native Grassland is not present within the study area.

3.4.4 Other Matters of NES

The study area does not support any other features corresponding with matters of NES protected under the EPBC Act (e.g. World or National Heritage Areas) (DAWE 2020). The closest Ramsar wetland is the Corner Inlet Ramsar site approximately 35 kilometres to the south of the study area.

3.5 State Significant Values

State significant matters present within the study area that are considered of significance to the State of Victoria are outlined below.

3.5.1 Flora

The VBA contains records of 35 State significant flora species within 20 kilometres of the study area (DELWP 2018a) (Appendix 2.5) (Figure 3). The majority of these species are located in areas of relatively high quality, undisturbed habitat (i.e. Morwell National Park) or waterways and roadsides (Figure 4). In addition to the nationally significant flora species (Section 3.41), there is suitable habitat for 16 species within the study area (Appendix 2.5). However, none of these species were detected within the study area despite active searching during appropriate times of the year. Based on the habitat type and vegetation quality throughout the study area there is varying degrees of likelihood for each of these species within the study area (Appendix 2.5).

Ten State-significant flora species, comprising nine 'common' FFG Act 'protected' species and Yarra Gum (listed as rare on the Advisory List of Threatened Flora in Victoria [DEPI 2014]) were recorded within the study area (Appendix 2.2). Based on the results of the targeted surveys, habitat assessments and landscape context, the remaining state significant fauna species previously recorded, or considered as having potential habitat within the project locality have been assessed as having a low likelihood of occurrence within the study area. This determination is based on the results of the targeted surveys within areas of suitable habitat conducted over multiple years.

3.5.2 Fauna

The VBA contains records of 36 State significant fauna species previously recorded within 20 kilometres of the study area (DELWP 2018a) (Figure 4) (Appendix 3.2). The majority of these species are located in areas of high quality, undisturbed habitat (i.e. Morwell National Park and Mirboo North Regional Park), or waterways and roadsides.

No state significant fauna species were identified within the study area. However, of the 36 State significant fauna species that are known to, or are predicted to occur within the locality (DELWP 2018a), a number of species have a moderate or high likelihood of occurrence within the study area (likelihood of occurrence for each species is provided in Appendix 3.2), including:



- Five waterbirds (Australasian Shoveler *Anas rhynchotis*, Blue-billed Duck *Oxyura australis*, Hardhead *Aythya australis*, Musk Duck *Biziura lobata* and Eastern Great Egret *Ardea modesta*) that are likely to visit the study area on a frequent or occasional basis (e.g. Luxford Pond and artificial waterbodies such as farm dams) for foraging or breeding on a frequent or occasional basis. However, higher quality habitat that is known to be used by these species is present at the Morwell Wetlands, located approximately 4.5 kilometres north east of the study area (Figure 4).
- Six waterbirds (Freckled Duck *Stictonetta naevosa*, Intermediate Egret *Ardea intermedia*, Lewin's Rail *Lewinia pectoralis pectoralis*, Little Bittern *Ixobrychus minutus dubius*, Gull-billed Tern *Gelochelidon nilotica macrotarsa* and Little Egret *Egretta garzetta nigripes*) that may temporarily reside within the study area (e.g. Luxford Pond and artificial waterbodies such as farm dams) on rare occasions.
- Three diurnal raptors (White-bellied Sea-eagle *Haliaeetus leucogaster*, Black Falcon *Falco subnige* and Grey Goshawk *Accipiter novaehollandiae novaehollandiae*) for which there are a small number of documented records of these three species within the local area (Figure 4). With the exception of White-bellied Sea-eagle, which is likely to fly across the study area on occasions (small numbers of individuals) between more optimal habitats (e.g. large waterbodies such as Morwell Wetlands, Lake Narracan and Hazelwood Pondage lake system several kilometres to the north and east of the study area).
- Three nocturnal raptors (Powerful Owl, Sooty Owl and Masked Owl), for which there have been several documented records of Powerful Owl [known breeding pair(s)] within the local area (DSE 2013b; Willig 2014, 2016, 2017). More recently, Powerful Owl is known to occur in larger consolidated forest habitat approximately 300 metres east of the study area (Figure 4). A breeding pair is known to occur to the south and south west of the study area (i.e. Mirboo North Regional Park and comparatively larger consolidated forest habitat south of Creamery Road along Stony Creek and remnants south of the creek) (DELWP 2018a). While the study area may form part of the home-range of at least one breeding pair, habitat use is expected to be concentrated to dense forest habitat (e.g. along gullies) where there is sufficient prey (e.g. Common Ring-tailed Possum, Common Brush-tailed Possum). Powerful Owl has been recorded adjacent to the study area in Darlimurla Forest Block (Biosis 1998), Toora-Gunyah Road to the north of the study area, and Morwell National Park to the south (Willig and Atkins 2014, 2016, 2017).

Despite extensive targeted forest owl surveys been undertaken over several years, Sooty Owl and Masked Owl have not previously been recorded within, or in close proximity to the study area (DSE 2013b; Willig 2014, 2016, 2017). Neither of these species were detected during the recent targeted surveys across the study area.

- One swift species (White-throated Needletail *Hirundapus caudacutus*) is non-breeding migrant in Australia, and flocks of birds are known to visit the local area during is migration period (i.e. spring and summer).
- Two woodland birds species (Hooded Robin *Melanodryas cucullata cucullata* and White-brown Treecreeper *Climacteris affinis*) that are unlikely to use habitat within the study area as the study area is outside the known range of both species. While Hood Robin has previously been recorded in the region this species, although with White-browed Treecreeper would only be vagrant visitors to the study area.
- Three reptile species (Lace Monitor Varanus varius, Glossy Grass Skink Pseudemoia rawlinsoni and Swamp Skink Lissolepis coventryi) where there have been a small number of documented records of these species within the local area. It is likely that Lack Monitor currently occupies remnant native vegetation within the study area, while Glossy Grass Skink and Swamp Skink may also occur around the edges of Luxford Pond and/or along or adjacent to low-lying drainage lines across the study area.



Lower quality habitat for Glossy Grass Skink and Swamp Skink occurs along the small number of drainage lines that are proposed to be disturbed by the proposed development (i.e. the upgrade and construction of existing access tracks).

- One amphibian (Southern Toadlet *Pseudophryne semimarmorata*) which could potentially occur in small numbers in low-lying ephemeral drainage lines within the study area. The species has previously been recorded (seven records) within the local area, with the nearest document record occurring adjacent the Morwell River (north of the Princes Highway), approximately 4.5 kilometres to the north east of the study area (Figure 4). There is potential habitat for this species at Luxford Pond or along drainage lines within the study area.
- Four freshwater crayfish (Gippsland Burrowing Crayfish *Engaeus hemicirratulus*, South Gippsland Spiny Crayfish *Euastacus neodiversus*, Strzelecki Burrowing Crayfish *Engaeus rostrogaleatus* and Narracan Burrowing Crayfish *Engaeus phyllocercus*). There is potentially suitable habitat in the study area for Narracan Burrowing Crayfish (DSE 2003), Strzelecki Burrowing Crayfish and Gippsland Burrowing Crayfish. These species are associated with riparian habitat where they build burrows along the banks of a river or creek.

It is highly unlikely that any other State significant spices would use habitat within the study area given the lack of suitable habitat.

3.5.3 Communities

The native vegetation within and adjacent to the impact area did not meet the descriptive characteristics of Herb-rich Plains Grassy Wetland (West Gippsland) Community, which is an FFG Act-listed ecological community. As such, this listed FFG Act-listed ecological community, or any other listed communities do not occur within the study area (DELWP 2019a).

3.6 Regionally Significant Values

The VBA contains records of an additional nine regionally significant fauna species previously recorded within the study area locality (DELWP 2018a) (Appendix 3.2). Of these species, three (Azure Kingfisher *Alcedo azurea*, Latham's Snipe and Nankeen Night Heron *Nycticorax caledonicus hillii*) are considered to have a moderate to high likelihood of occurring within the study area (Appendix 3.2). There is habitat for a small number of additional regionally significant fauna (e.g. Eastern Long-necked Turtle *Chelodina longicollisi*) within the study area.



4 REMOVAL OF NATIVE VEGETATION (THE GUIDELINES)

Two native vegetation removal scenarios are provided and these are based on the Layout v2.2 (12 September 2019). It is understood that the infrastructure layout has been revised again and the future planning permit application for the project, including the proposed vegetation impacts and offset calculations, will be updated to reflect the final layout.

It is assumed all vegetation within the impact area will be removed and offsets are required to compensate for this removal. Further details regarding offset obligations associated with this assessment are provided in Section 4.3.2. The Native Vegetation Removal Report is provided in Appendix 4.

Due to the linear nature of the impact area, large scale of the study area and high density of large trees within patches, two native vegetation removal scenarios (lower and upper estimates) are provided below:

- 3) <u>Scenario 1</u>: Is the proposed area of direct native vegetation removal and does not account for the Tree Protection Zone (TPZs) for large trees in patches. The total calculated area of native vegetation loss is 15.604 hectares.
- 4) <u>Scenario 2</u>: Accounts for direct native vegetation loss and a 17-metre buffer to accommodate the TPZs for large trees in patches. The total impacted area of native vegetation under this scenario is 41.412 hectares. However, this is likely an over-estimate as not all patches of impacted native vegetation contain large trees, in which case no buffer is required.

It is important to note that the direct impact to native vegetation is likely to be closer to the lower estimate, as the upper estimate allows for a 17-metre buffer either side of the impact area to accommodate TPZs (for large trees in patches). The detailed design process will identify potential impacts more accurately and attempt to minimise encroachment / disturbance into TPZs.

4.1 Scenario 1: Native Vegetation proposed to be removed

The study area is within Location 3 with 15.604 hectares of native vegetation and 96 Large Trees proposed to be removed. As such, the permit application falls under the Detailed Assessment Pathway (Table 9).

Given that the application falls under the Detailed Assessment Pathway, condition scores for vegetation proposed to be removed are based on a habitat hectare assessment (Appendix 2.2). The location, number, circumference and species of scattered trees are provided in Appendix 2.3.

Assessment pathway	Detailed
Total Extent (past and proposed) (ha)	15.604
Extent of past removal (ha)	0.00
Extent of proposed removal (ha)	15.604
EVC Conservation Status of vegetation to be removed	Endangered: Aquatic Herbland (653), Damp Forest (29), Herb- rich Foothill Forest (23), Tall Marsh (863), Swampy Woodland (937) Vulnerable: Lowland Forest (16),
Large Trees (no.)	96
Location Category	3

Table 9.	Scenario 1	Removal	of Native	Vegetation	(the Guidelin	nes)
Tuble 3.		. itemiovai	orreative	regetation	(the dolucin	ics,



4.1.1 Offset Targets

The offset requirement for native vegetation removal is 0.517 General Habitat Units (GHUs), 10.995 Species Habitat Units (SHUs) for Strzelecki Gum and 96 Large Trees (Table 10). A summary of proposed vegetation losses and associated offset requirements is presented in the Native Vegetation Removal report is presented in Appendix 4.1.

Table 10. Scenario 1: Offset targets

General Offsets Required	0.517 GHUs
Vicinity (catchment / LGA)	West Gippsland Catchment Management Authority or Latrobe City, South Gippsland Shire Council
Minimum Strategic Biodiversity Value*	0.259
Species Offsets Required	10.995 SHUs of habitat for Strzelecki Gum
Large Trees	96

<u>Note</u>: HU = Habitat Units; * The minimum Strategic Biodiversity Value is 80% of the weighted average score across habitat zones where a General offset is required.

4.2 Scenario 2: Native Vegetation proposed to be removed

The study area is within Location 3 with 41.412 hectares of native vegetation and 154 Large Trees proposed to be removed. As such, the permit application falls under the Detailed assessment pathway.

As the application falls under the Detailed Assessment Pathway, condition scores for vegetation proposed to be removed are based on a habitat hectare assessment (DELWP 2017b).

Table 11. Scenario 2: Removal of Native Vegetation (the Guidelines)

Assessment pathway	Detailed
Total Extent (past and proposed) (ha)	41.412
Extent of past removal (ha)	0.00
Extent of proposed removal (ha)	41.412
EVC Conservation Status of vegetation to be removed	Endangered: Aquatic Herbland (653), Damp Forest (29), Herb- rich Foothill Forest (23), Tall Marsh (863), Swampy Woodland (937) Vulnerable: Lowland Forest (16),
Large Trees (no.)	154
Location Category	3

4.2.1 Offset Targets

The offset requirement for native vegetation removal is 0.509 GHUs, 7.084 SHUs for Grey Goshawk, 32.331 SHUs for Strzelecki Gum and 154 Large Trees (Table 12). A summary of proposed vegetation losses and associated offset requirements is presented in the Native Vegetation Removal report is presented in Appendix 4.2.



Table 12. Scenario 2: Offset targets

General Offsets Required	0.509 GHUs	
Vicinity (catchment / LGA)	West Gippsland Catchment Management Authority or Latrobe City, South Gippsland Shire Council	
Minimum Strategic Biodiversity Value*	0.265	
Species Offsets Required	7.084 SHUs for Grey Goshawk <i>Accipiter novaehollandiae</i> <i>novaehollandiae</i> and 32.331 SHUs for Strzelecki Gum	
Large Trees	154	

<u>Note</u>: GHU = General Habitat Units; SHU = Species Habitat Units; * The minimum Strategic Biodiversity Value is 80% of the weighted average score across habitat zones where a General offset is required.



5 LEGISLATIVE AND POLICY IMPLICATIONS

Throughout the assessment process, consideration has been given to the following Commonwealth and Victorian environmental policy and legislation.

- Environment Protection and Biodiversity Conservation Act 1999 (EPBC Act)
- Environmental Effects Act 1978 (EE Act)
- Flora and Fauna Guarantee Act 1988 (FFG Act)
- *Planning and Environment Act 1987* (P&E Act)
 - o The Guidelines for the removal, destruction and lopping of native vegetation (DELWP 2017b)
- Policy and Planning Guidelines for Development of Wind Energy Facilities in Victoria (DELWP 2017a)
- Interim Guidelines for the Assessment, Avoidance, Mitigation and Offsetting of Potential Wind Farm Impacts on the Victorian Brolga Population (DSE 2012)
- Local Council Planning Scheme
- *Wildlife Act 1975* (Wildlife Act)
- Catchment and Land Protection Act 1994 (CaLP Act).

5.1 Environment Protection and Biodiversity Conservation Act 1999 (Commonwealth)

The EPBC Act establishes a Commonwealth process for the assessment of proposed actions (i.e. project, development, undertaking, activity, or series of activities) that are likely to have a significant impact on matters of national environmental significance (NES), or on Commonwealth land. An action, unless otherwise exempt, requires approval from the Commonwealth Environment Minister if it is considered likely to have an impact on any matters of NES.

5.1.1 Implications

Given the presence of EPBC Act-listed species (Growling Grass Frog and Strzelecki Gum) identified within the study area, an EPBC Act referral has been submitted to the Commonwealth (2020/8612). The Minister will decide whether the proposed action is a 'controlled action', and if so, will require further assessment to determine whether approval will be granted under the EPBC Act. However, given that it is anticipated that the proposed development will not impact these species or associated habitats, or any other matters of NES, it is unlikely that the proposed development would result in a significant impact under the EPBC Act.

5.2 Environment Effects Act 1978 (Victoria)

The *Environment Effects Act 1978* (EE Act) provides for assessments of proposed actions that are capable of exerting a significant impact on the environment and requires the preparation of an Environment Effects Statement (EES). A project with potential adverse environmental effects that, individually or in combination, could be significant in a regional or State context should be referred to the Victorian Minister for Planning.



5.2.1 Implications

The criteria for an EES referral are outlined in the *Ministerial guidelines for assessment of environmental effects under the Environment Effects Act 1978* (DSE 2006). The project impacts have been considered against these referral criteria and an EES referral is deemed required for this project. A referral under the EE Act will be submitted to determine whether the proposed development will trigger the requirement for an Environmental Effects Statement. Based on the nature of the project and the localised extent of proposed impacts, from an ecological perspective, is it unlikely that the project would need to be assessed through an EES.

5.3 Flora and Fauna Guarantee Act 1988 (Victoria)

The FFG Act is the primary legislation dealing with biodiversity conservation and sustainable use of native flora and fauna in Victoria. Proponents are required to apply for an FFG Act Permit to 'take' listed and/or protected¹ flora species, listed vegetation communities and listed fish species in areas of public land (i.e. within road reserves, drainage lines and public reserves). An FFG Act permit is generally not required for removal of species or communities on private land, or for the removal of habitat for a listed terrestrial fauna species.

5.3.1 Implications

There is suitable habitat within the study area for several species listed and protected under the FFG Act. Any native vegetation on private land does not require a permit under the FFG Act. However, the proposed development will impact native vegetation within publicly owned road reserves, in which case, an FFG Act permit is required.

5.4 Planning and Environment Act 1987 (Victoria)

The *Planning and Environment Act 1987* outlines the legislative framework for planning in Victoria and for the development and administration of planning schemes. All planning schemes contain native vegetation provisions at Clause 52.17 which require a planning permit from the relevant local Council to remove, destroy or lop native vegetation on a site of more than 0.4 hectares, unless an exemption under clause 52.17-7 of the Victorian Planning Schemes applies. Local planning schemes may contain other provisions in relation to the removal of native vegetation.

5.4.1 Local Planning Schemes

The study area is located within the Baw Baw Shire Council, South Gippsland Shire Council and Latrobe City Council municipalities. The following zoning and overlays apply (DELWP 2020d):

- Farming Zone (FZ)
- Road Zone Schedule 1 (RZ1)
- Special Use Zone Schedule 1 (SUZ1)
- Environmental Significance Overlay Schedule 5 (ESO5)

¹ In addition to 'listed' flora species, the FFG Act identifies 'protected' flora species. This includes any of the Asteraceae (Daisies), all orchids, ferns (excluding Pteridium esculentum) and Acacia species (excluding *Acacia dealbata, Acacia decurrens, Acacia implexa, Acacia melanoxylon* and *Acacia paradoxa*), as well as any taxa that may be a component of a listed ecological community. A species may be both listed and protected.



• Bushfire Management Overlay (BMO).

5.4.1.1 Implications

The purpose of ESO5 is to protect areas prone to erosion by minimising land disturbance and vegetation loss and to prevent increased surface runoff or concentration of surface water runoff leading to erosion or siltation of watercourses. A planning permit under Clause 42.01 will be required for works associated with the construction of the project.

A permit is required under Clause 52.32 of the Baw Baw Shire, South Gippsland Shire and Latrobe City Council Planning Schemes to use and develop a wind energy facility. A planning permit for the proposed removal of native vegetation is also required.

5.4.2 The Guidelines

The State Planning Policy Framework and the decision guidelines at Clause 52.17 (Native Vegetation) and Clause 12.01 require Planning and Responsible Authorities to have regard for 'Guidelines for the removal, destruction or lopping of native vegetation' (Guidelines) (DELWP 2017b). Where the clearing of native vegetation is permitted, the quantity and type of vegetation to be offset is determined using methodology specified in the Guidelines. The primary objective of the regulations is '*no net loss in the contribution made by native vegetation to Victoria's biodiversity'*.

A permit will be referred to DELWP as a 'recommending authority' if vegetation removal is assessed under the Detailed Assessment Pathway.

5.4.3 Implications

The study area is within Location 3 and therefore the planning permit application falls under the Detailed assessment pathway. The offset requirement for native vegetation removal under Scenario 1 is 0.517 GHUs, 10.995 SHUs for Strzelecki Gum and 96 Large Trees, while the offset requirement for native vegetation removal under Scenario 2 is 0.517 GHUs, 7.084 SHUs for Grey Goshawk, 32.331 SHUs for Strzelecki Gum and 154 Large Trees (Section 3.6.1 and 3.6.2).

A planning permit from Baw Baw Shire, South Gippsland Shire and Latrobe City Councils is required to remove, destroy or lop native vegetation under Clause 52.17 of the Planning Scheme. In this instance, the application will be referred to DELWP.

5.5 *Wildlife Act 1975* and Wildlife Regulations 2013 (Victoria)

The *Wildlife Act 1975* (and associated Wildlife Regulations 2013) is the primary legislation in Victoria providing for protection and management of wildlife. Authorisation for habitat removal may be obtained under the *Wildlife Act 1975* through a licence granted under the *Forests Act 1958*, or under any other Act such as the *Planning and Environment Act 1987*. Any persons engaged to remove, salvage, hold or relocate native fauna during construction must hold a current Management Authorisation under the *Wildlife Act 1975*, issued by DELWP.

5.5.1 Implications

Authorisation for habitat removal may be obtained under the *Wildlife Act 1975* through a licence granted under the *Forests Act 1958*, or under any other Act such as the *Planning and Environment Act 1987*. Any persons engaged to remove, salvage, hold or relocate native fauna during construction must hold a current Management Authorisation under the *Wildlife Act 1975*.



The purposes of the *Water Act 1989* are manifold but (in part) relate to the orderly, equitable, efficient and sustainable use of water resources within Victoria. This includes the provision of a formal means of protecting and enhancing environmental qualities of waterways and their in-stream uses as well as catchment conditions that may affect water quality and the ecological environments within them.

5.6.1 Implications

Several ephemeral drainage lines and streams are present throughout the study area. A 'works on waterways' permit from the West Gippsland CMA is likely to be required where any action impacts on waterways within the study area. Additionally, where structures are installed within or across waterways that potentially interfere with the passage of fish or the quality of aquatic habitat, these activities should be referred to DELWP with the West Gippsland CMA included for comment.

5.7 Catchment and Land Protection Act 1994 (Victoria)

The *Catchment and Land Protection Act 1994* (CaLP Act) contains provisions relating to catchment planning, land management, noxious weeds and pest animals. Landowners are responsible for the control of any infestation of noxious weeds and pest fauna species to minimise their spread and impact on ecological values.

5.7.1 Implications

Weeds listed as noxious under the CaLP Act were recorded during the assessment. Similarly, there is evidence that the study area is currently occupied by several pest fauna species listed under the CaLP Act. A Weed Management Plan and a pest fauna eradication plan may be required.

5.8 Policy and Planning Guidelines – Development of Wind Energy Facilities in Victoria

Wind energy facilities should not lead to unacceptable impacts on critical environmental, cultural or landscape values. These values include those protected under Commonwealth and State legislation, those recognised through planning schemes such as the State Planning Policy Framework.

Responsible authorities and applicants must consider a range of environmental values (for example: flora, vegetation and fauna) and risks when identifying suitable sites for wind energy facility development.

5.8.1 Implications

Impacts on flora and fauna species and habitats from wind energy facilities and associated infrastructure can be minimised through facility placement and design measures at the project planning stage. Avoidance of native vegetation patches, scattered trees, and significant impacts to environmental values within the study area has been achieved by focusing construction and other project activity in areas that do not support native vegetation (i.e. in plantation areas).

An Environmental Management Plan (EMP) will be required to detail how the site will be managed throughout the life of the Project, and across all environmental components. The EMP should include a Bat and Avifauna Management Plan (DELWP 2017b). The project must consider impacts on birds and bats, which are known to collide with wind turbines.



6 POTENTIAL IMPACTS

Any loss of ecological values within the study area should be viewed in the context of the overall ongoing loss, fragmentation, and deterioration in the quality of remnant vegetation throughout the Strzelecki Ranges and the broader south Gippsland region. Indeed, much of the study area has undergone dramatic change as a result of land clearing for plantations and agriculture. Consequently, incremental losses of ecological values are likely to continue across many areas throughout, and in the vicinity of the study area.

6.1 Vegetation and Habitat Removal

The majority of the study area has been cleared of native vegetation and little of the pre-1750 extent of EVCs remain within the study area and immediate surrounds. Potential impacts to flora and fauna associated with the proposed development include:

- Removal and/or disturbance to remnant native vegetation and isolated scattered trees and shrubs;
- Decreases in population sizes of local flora species as a consequence of habitat loss (forest and wetland habitat). However, there are opportunities to increase the total area of habitat via revegetation using locally indigenous species, and/or the protection and ongoing management of native vegetation in other areas across the study area (e.g. management of offset areas with the objective of enhancing the vegetation quality over time);
- Removal and/or disturbance to planted native and exotic trees and shrubs, which provide foraging, nesting and breeding habitat for fauna species (native mammals and birds);
- Potential for further spread of noxious and environmental weeds from on-site activities and subsequent degradation of remaining native vegetation;
- Removal and/or disturbance to a range of terrestrial and aquatic fauna habitats;
- Increase in sedimentation and deterioration in water quality as a result of water runoff during construction; and,
- Direct mortality of fauna species and associated habitats associated with the removal and/or disturbance to native vegetation and fauna habitats.

6.2 Impacts to Significant Flora, Fauna and Ecological Communities

6.2.1 Flora

Of the nine nationally significant and 35 State significant flora species that are known to, or that are predicted to occur within the locality, four were considered to have a low to moderate likelihood of occurrence within the study area (Appendix 2.4) (Table 7).

The proposed development could potentially result in the direct removal and/or disturbance to areas supporting known and/or potential habitat for significant flora species (e.g. Strzelecki Gum, Matted Flax-lily and River Swamp Wallaby-grass). However, based on the field results and the extent of proposed disturbance associated with the infrastructure Layout (Layout v2.2), all Strzelecki Gums are proposed to be avoided and therefore the potential for this species to be impacted is considered low.



There was no evidence of Matted Flax-lily within the study area, although should the species occur is it likely to be in very small numbers. River Swamp Wallaby-grass has previously been recorded within the study area, approximately 750 metres from the nearest area proposed to be impacted, and there is a potential (albeit low) that a small number of plants may be impacted by the proposed development (e.g. in low-lying areas). Based on the previously documented records (DELWP 2018a), the lack of suitable habitat and the results of the detailed flora surveys across the proposed infrastructure layout, there is a low likelihood that the proposed development would impact any significant species.

Given no additional significant flora species were detected through targeted surveys, any populations (if present) within the project area are expected to be very small in numbers and possibly represented by only a few individuals. No known locations of any other significant flora species will be impacted by the proposed development, and therefore no significant flora species are likely to be significantly impacted by the project.

6.2.2 Fauna

Of the 18 nationally significant fauna species that are known to, or are predicted to occur within the locality (DAWE 2020), a resident population of one species (Growling Grass Frog) is present within the study area (i.e. Luxford Pond and other waterbodies) (Figure 2j and 2l). The infrastructure layout intersects creeklines, including one location at Nursery Track which is confirmed Growling Grass Frog habitat. If appropriate mitigation measures are not adequately implemented at this location or other riparian areas, then there is a potential for indirect impacts on suitable habitat for Growling Grass Frog population and associated habitats within the study area. There is a high level of confidence that any indirect impacts (e.g. sedimentation and/or deterioration of water quality) will be managed through the implementation of a Construction Environmental Management Plan (Section 6).

Two additional species have a high (Grey-headed Flying-fox) or moderate likelihood (Greater Glider) of occurring / using habitat resources within the study area, while the likelihood of any additional significant fauna occurring within or adjacent to the impact area is considered low as a result of the field surveys and due to the absence of suitable habitat (Appendix 3.2). As such, the proposed wind farm is not expected to impact any significant fauna species listed in the table below (Appendix 3.2)

6.2.3 Ecological Communities

No national or State significant ecological communities were recorded within the study area, and as such, the proposed development is not expected to impact any listed ecological communities.

6.2.4 EPBC Act Migratory Species

The potential impact of loss of important habitat for an EPBC Migratory species is assessed here using the criteria outlined for Migratory species in the Impact Significance Guidelines 1.1 under the Commonwealth EPBC Act. The Migratory status of a species is a Commonwealth and international matter rather than a state (Victoria) matter. The consequence and severity of losing important habitat for a Migratory species would be major, because it could jeopardise the success or recovery of a species internationally. And, unless comparable habitat were replaced nearby, the duration would be long-term, because the habitat would be lost permanently. However, based on the current infrastructure layout (Layout v2.2) impacts to migratory species or important habitat for listed migratory species are not expected to occur.

ecology & heritage partners

6.3 Direct Fauna Mortality

Project construction may injure or result in fauna mortality, mainly through the removal of suitable habitat (i.e. native vegetation, drainage lines) or fauna straying into a construction area. Fauna most at risk are fauna that reside in the habitats to be removed and that have limited mobility (such as possums, reptiles and amphibians), and/or dependent young (such as young birds in a nest), or fauna that stray into a construction area during a quiet time (for example, overnight). Fauna straying into a noisy active construction site during the day is considered unlikely, and would be actively managed by the site environmental officer (via a CEMP).

Diurnal (day active) and mobile species, such as birds, are likely to move away from the path of clearing and may not be greatly affected unless they are nesting. However, other species that are less mobile (i.e. ground dwelling mammals, reptiles and amphibians), or those that are nocturnal and nest or roost in tree hollows during the day (i.e. arboreal mammals such as possums and microchiropteran bat species), may find it difficult to escape roosts and move rapidly over relatively large distances when disturbed. During clearing activities, susceptible species are at high risk of direct mortality.

Entrapment of wildlife in trenches or other excavations is another potential cause of fauna injury or death. Species most likely to become trapped in pits or other excavations are larger ground dwelling species that can move across a modified landscape in the absence of woodland or forest habitat (e.g. macropods, reptiles and frogs). There is also the potential for an increase in fauna mortality through vehicle strike during the construction and operational phases of the project.

6.4 Loss of Hollow-bearing Trees

Whilst habitat loss is recognised above (Section 5.1.1), the loss of hollow-bearing trees requires specific mention due to the important role hollows play in supporting a wide range of fauna and the difficulty associated with the replacement of this resource. Several fauna species (e.g. Powerful Owl, Greater Glider, microchiropteran bats and other arboreal mammals such as possums and gliders) that are known to, or that may occupy habitats within the study area rely on tree hollows for breeding and roosting.

The size of the hollow entrance utilised varies for many species, as entrance size is related to the body length of individuals (Goldingay 2009). Hollows less than 10 centimetres would be utilised by microchiropteran bats, hollows between 11-15 centimetres by lorikeets and parrots, and hollows 20 centimetres or larger by owls and mammals. Most hollows within the study area are between 10 and 20 centimetres. However, a high numbers of larger tree hollows were observed in the patches of more mature native vegetation. While many attributes of tree hollows may be selected by hollow using species, such as hollow depth, entrance size and hollow type, hollows are more likely to occur and be used by wildlife in large trees that are many decades or even centuries old (Goldingay 2009).

Based on the detailed site assessments and the areas where the proposed infrastructure layout intercepts native vegetation, there is a very small number of trees that are proposed to be impacted that contain tree hollows (largely small hollows). Large mature trees with hollows will be avoided as much as possible as part of the additional micrositing measures that will be implemented prior to and during construction.

6.5 Birds

The primary focus of the impacts of wind farm on birds is related to the collision with wind turbines (Kuvlesky *et al.* 2007), although collision with powerlines associated with wind farms has also been recorded (Janss and Ferrer 2000; Kuvlesky *et al.* 2007). However, wind farms have the potential to directly and indirectly impact birds and other taxa in other ways as well. For example, in Europe, displacement through habitat loss is considered the main detrimental effect of wind farms on avian abundance (Kuvlesky *et al.* 2007). This effect



has been shown to manifest itself on both grassland birds that use habitat under the wind turbines (Leddy *et al.* 1999) and birds of prey that are frequently encountered within RSA (Farfán *et al.* 2009), although it is likely to affect all bird species to some extent. This effect is likely to occur because of the noise, movement and human disturbance associated with wind turbines (Leddy *et al.* 1999).

The impact of increased bird mortality as a result of collisions with wind turbines or powerlines will affect different species in different ways. Affected species that are short-lived, with high annual reproduction rates, are likely to be able to absorb this additional mortality with little impact to their overall population size at a regional or national level (Chamberlain *et al.* 2006). By contrast, affected species that are long-lived, slowly reproducing species are more vulnerable to this type of additive mortality and may be less able to maintain viable population sizes when faced by such stresses (Sæther and Bakke 2000).

The majority of observations (i.e. 64% of observations) made during the point counts were of individuals that were either on the ground or flying below the Rotor Swept Area. All birds observed during the current point count surveys are common birds in south-eastern Australia. Further, it cannot be assumed that all the birds observed within the study area will collide with the wind turbines, as birds are known to adapt their behaviour in the presence of wind turbines to avoid an obstacle, such as a wind turbine, in their flight path (Farfán *et al.* 2009).

Moloney *et al.* (2019) provides a summary of the results of existing post-construction mortality monitoring at Victorian wind farms to assess its utility in estimating mortality rates. In this report the authors examined and analysed existing post-construction mortality monitoring data from Victorian wind farms and concluded that monitoring that has been undertaken at many wind farms was not designed or undertaken in a manner that would enable valid estimation of total mortalities (Moloney *et al.* 2019). The data available was deemed to be sufficient to enable statistical analysis to be validly applied in the estimation of total mortalities at only two of the 15 wind farms with mortality monitoring (Moloney *et al.* 2019).

However, overseas studies have shown that even collision-prone bird species avoid collisions with wind generators on most occasions (Winkelman 1992a; 1992b; Still *et al.* 1995). A range of avoidance rates of bird species from overseas studies range from 100% to 98% (Winkelman 1992; Still *et al.* 1995). In Australia, three avoidance rates are commonly used when calculating collision risk of birds at wind farms: 95%, 98% and 99%. Avoidance rates in Australia have previously been recorded at the Codrington Wind Farm in Victoria, where birds have regularly exhibited 100% avoidance of turbines.

Of importance with regards to assessing the risk of turbine collision are those birds that are threatened at a National, State or regional scale. In Lumsden *et al.* (2019), significant species and/or species with specialised habitat requirements are classified as 'species of interest'. No birds recorded during the bird utilisation surveys or during the detailed ecological investigations are defined as 'species or interest' as outlined in Lumsden *et al.* (2019). Powerful Owl is defined as a 'species of interest' (Lumsden *et al.* 2019), and individuals may occasionally fly over the study area (typically below Rotor Swept Area) between patches of forest.

Based on available information the proposed Delburn Wind Farm is unlikely to significantly impact any 'species of interest' that may occupy habitats within the study area.

6.6 Bats

Bats are susceptible to mortality caused by wind turbines (Arnett 2005; Bearwald *et al.* 2008, Kunz *et al.* 2007; Lumsden 2007). In some habitats both a high number of individuals and species are struck by wind turbines, especially those bat species that undertake large scale annual migrations (Kunz *et al.* 2007; Kuvlesky *et al.* 2007; Cryan and Barclay 2009). Furthermore, bats may be attracted to wind turbines following vortices created by the blade tips and have been observed investigating all parts of the turbine (Horn *et al.* 2008; Cryan



and Barclay 2009). There is also potential for bats to die as a result of barotrauma caused by changes in pressure produced by the rotating turbines (Bearwald *et al.* 2008, Cryan and Barclay 2009).

To date little scientific data has been published regarding the impact of existing wind farms on Australian bat species. Carcass surveys undertaken as part of the Studland Bay and Bluff Point Wind Farms in Tasmania revealed that the majority of the carcasses were Gould's Wattled Bat (a high-flying, open-air foraging species) with the remaining being *Vespadelus* spp. (Hull and Cawthen 2012). A carcass survey within the small scale (two turbines) Hepburn Wind Farm detected a single White-Striped Freetail Bat mortality (Bennett 2012) and there have been several other operating wind farms in Victoria where White-Striped Freetail Bat mortality has occurred (Ecology and Heritage Partners unpublished data).

Collisions with turbine blades are understood to be the most frequent interaction causing mortality or injury, although the cause of these collisions is poorly known. General observations to date indicate that bats do not typically collide with turbine towers, transmission structures, guy wires, or meteorological towers (i.e. stationary structures). However, current understanding of how and why bats come into contact with turbines is lacking. This is due to the limited ability to observe how bats behave at night around these structures as they move across the landscape between patches of vegetation and during foraging activities (MNR 2007; Horn *et al.* 2008a).

There are four main factors that contribute to bat mortality at wind farm sites:

- Bat species and abundance in the area;
- Season (i.e. time of year) and weather conditions (e.g. clear, warm nights with low wind). Such factors are likely to influence the level of bat activity and thus mortality at wind farms (MNR 2007);
- Habitat/landscape features in the area (e.g. migration routes, forested ridges, and hibernacula/swarming sites may be important features). High levels of bat activity have been documented in forested ridge habitats, and areas where the woodland patches have been cleared for wind turbine placement also offer attractive foraging habitat for some species of bats. Edges of remnant woodlands and scattered remnant trees in paddocks provide favourable foraging areas where bats can easily capture airborne insect prey, creating areas of concentrated bat activity (Barclay 1985; Lumsden and Bennett 2000, 2005; Kunz et al. 2007, Horn et al. 2008a); and,
- The number of turbines contained within the wind farm.

6.6.1 Bat Species in the Study Area

The VBA (DELWP 2018a) indicates that 10 bat species have been recorded within the local area (Appendix 3.1). The majority of species previously recorded or predicted to occur within the study area are likely to focus their foraging activities in forested areas, around patches of vegetation and scattered remnant trees, at or below canopy height.

Species that use more open areas, such as the Lesser Long-eared Bat <u>Nyctophilus geoffroyi</u>, generally fly close to the ground (less than five metres high) when in these areas (Churchill 1998). Bat species that typically fly high are at the highest risk of flying within the RSA and suffering mortality from barotrauma or collision. Of the species likely to occur, the White-striped Freetail Bat is known to fly at height (50 metres or above) (Churchill 1998), and therefore this species is considered to be at highest risk of blade collisions and barotrauma. The potential impacts to bats during operation of the wind farm are expected to be low due to the Rotor Swept Height and the location of turbines (i.e. in a pine plantation).



6.7 Cumulative Biodiversity Impacts

The largest impact to biodiversity in the locality and encompassing bioregions has stemmed from increased European settlement and the subsequent land clearance for agriculture. Future disturbance associated with human activities in the broader region is likely to be associated with ongoing agricultural activities and development.

The impacts from the project must be considered together with the biodiversity impacts that have resulted from historic and predicted future human disturbances. The project will contribute a further clearing of between 15.604 hectares and 41.412 hectares of native patch vegetation located within the infrastructure layout. This includes between 96 and 154 Large Trees that may be directly or indirectly impacted.

No other projects have been identified within the broader region which are likely to lead to significant cumulative impacts on the species and communities identified in this assessment.



7 IMPACT AVOIDANCE AND MINIMISATION

As outlined in the Guidelines (DELWP 2017b) a project should be designed to take into consideration the threestep approach, which is:

- Avoid environmental impacts;
- Minimise impacts; and,
- Where impacts cannot be avoided or minimised, compensate for the residual impacts using other mitigation measures such as offsets.

These principles have been followed, where possible, for the project.

7.1 Avoidance

Under the original infrastructure layout (Layout v1.5) that comprised 53 turbines, a total of 64.455 hectares of native vegetation (including 201 large trees) was calculated as potentially been impacted. The infrastructure layout has been adjusted to reduce impacts to ecological values (particularly areas of native vegetation) across the study area. Following a review of the infrastructure layout and projected impacts to native vegetation, the number of turbines was reduced to 35. Two native vegetation removal scenarios have been developed and these are based on the revised infrastructure layout (Layout v2.2) and are detailed below:

- 1) Scenario 1: Is the proposed area of direct native vegetation removal and does not account for the Tree Protection Zone (TPZs) for large trees in patches. The total calculated area of native vegetation loss is 15.604 hectares (including 96 large trees).
- 2) Scenario 2: Accounts for direct native vegetation loss and a 17-metre buffer to accommodate the Tree Protection Zones for large trees in patches. The total impacted area of native vegetation under this scenario is 41.412 hectares (including 154 large trees).

In the case of Scenario 2, this is likely an over-estimate as not all patches of impacted native vegetation contain large trees, in which case no buffer is required. Minor changes to the infrastructure layout are currently being investigated.

Additionally, while Strzelecki Gum is present throughout the project area, potential impacts from works associated with the construction of the windfarm, including road widening and underground cable installation, have been managed by design changes to completely avoid both direct and indirect impacts (e.g. Impacts to the root zone) have been avoided entirely. in the case of Strzelecki Gum

Except for the road widening at Nursery Track (Figure 2I) where there is proposed to be localised disturbance that will be managed, the infrastructure layout (Layout v2.2) avoids all known and potential Growling Grass Frog habitat. This has been achieved by altering the development footprint to avoid road crossings that are in close proximity to Growling Grass Frog habitat. The development footprint sought to widen an existing dirt road intersecting the northern reaches of Luxford Pond at one of three potential locations; Clarks Road, Nursery Track or the unnamed existing road in between these two roads (Figure 2I). Nursery Track was selected as the preferred crossing, as it completely avoids all Strzelecki Gum. Although Nursery Track crosses the creek and the northern reaches of the Luxford Pond wetland, the expansion of the existing dirt road is not likely to impact the resident population. The development footprint also includes the widening of the dirt road to the east of wetland Site E (Figure 20), although the proposed road widening will not directly impact the wetland.



7.2 Minimisation Mitigation Measures

7.2.1 Best Practice Mitigation Measures

Recommended measures to mitigate impacts upon terrestrial and aquatic values present within the study area may include:

- Minimise impacts to native vegetation and habitats through construction and micro-siting techniques, including fencing retained areas of native vegetation. If indeed necessary, trees should be lopped or trimmed rather than removed. Similarly, soil disturbance and sedimentation within wetlands should be avoided or kept to a minimum, to avoid, or minimise impacts to fauna habitats;
- All contractors should be aware of ecologically sensitive areas to minimise the likelihood of inadvertent disturbance to areas marked for retention. Habitat Zones (areas of sensitivity) should be included as a mapping overlay on any construction plans;
- Tree Retention Zones (TRZs) should be implemented to prevent indirect losses of native vegetation during construction activities (DSE 2011). A TRZ applies to a tree and is a specific area above and below the ground, with a radius 12 x the DBH. At a minimum standard a TRZ should consider the following:
 - o A TRZ of trees should be a radius no less than two metres or greater than 15 metres;
 - Construction, related activities and encroachment (i.e. earthworks such as trenching that disturb the root zone) should be excluded from the TRZ;
 - Where encroachment exceeds 10% of the total area of the TRZ, the tree should be considered as lost and offset accordingly;
 - **o** Directional drilling may be used for works within the TRZ without being considered encroachment. The directional bore should be at least 600 millimetres deep;
 - The above guidelines may be varied if a qualified arborist confirms the works will not significantly damage the tree (including stags / dead trees). In this case the tree would be retained and no offset would be required; and,
 - Where the minimum standard for a TRZ has not been met an offset may be required.

Further information regarding TRZ is outlined in DELWP's *Native Vegetation Technical information sheet: Defining an acceptable distance for tree retention during construction works* (DSE 2011b).

- Removal of any habitat trees or shrubs (particularly hollow-bearing trees) should be undertaken under the supervision of an appropriately qualified zoologist to salvage and translocate any displaced fauna. A Fauna Management Plan may be required to guide the salvage and translocation process;
- Where possible, construction stockpiles, machinery, roads, and other infrastructure should be placed away from areas supporting native vegetation, Large Trees and/or wetlands;
- Construction should have an environmental audit process in place for the construction works to be audited on a regular basis;
- All chemicals on site should be correctly bunded and stored following EPA Bunding Guidelines (EPA 1992).
- Ensure that best practice sedimentation and pollution control measures are undertaken at all times, in accordance with Environment Protection Authority guidelines (EPA 1991; EPA 1996; Victorian Stormwater Committee 1999) to prevent offsite impacts to waterways and wetlands. Actions to avoid



erosion along or adjacent to creeklines, during the construction and operational phase of the project should be undertaken; and,

• As indigenous flora provides valuable habitat for indigenous fauna, it is recommended that any landscape plantings that are undertaken as part of the proposed works are conducted using indigenous species sourced from a local provenance, rather than exotic deciduous trees and shrubs.

7.3 Recommendations

It is understood that the infrastructure layout will continue to be refined, and once finalised, the extent of ecological values impacts (including native vegetation) will be determine and the biodiversity offsets under the Guidelines will be determined. After the finalisation of the infrastructure layout a detailed EMP [or similar document(s)] relating to the construction and operational phases of the project should be prepared for the project. This should be a requirement of a planning permit condition. The EMP or other equivalent document should include:

- Detailed information on the type, location and responsibility for the implementation of mitigation measures;
- Staff and contractor inductions to address the location of sensitive ecological values and their roles and responsibilities in the protection and/or minimisation of impacts to all native biodiversity;
- Pre-clearing surveys and fauna salvage/ translocation where practical;
- Vegetation clearing protocols;
- Contingency measures to manage the potential unexpected discovery of significant flora and fauna species during construction and operation of the project; and,
- Rehabilitation and restoration measures for incorporation into a Rehabilitation Plan, including the establishment of:
 - **o** Rehabilitation protocols;
 - o Weed control measures;
 - o Pest management measures; and
 - **o** A flora and fauna monitoring program to better understand and manage impacts and rehabilitation actions to flora and fauna.

In addition to these measures, the following documents should be prepared (as part of a planning permit condition) and implemented prior to any construction activities:

- Weed Management Plan. This plan should follow the guidelines set out in the CaLP Act, and clearly outline any obligations of the project team in relation to minimising the spread of weeds as a result of this project. This may include a pre-clearance weed survey undertaken prior to any construction activities to record and map the locations of all noxious and environmental weeds;
- A Bat and Avifauna Management Plan (BAM Plan). The Plan would need to be prepared to the satisfaction of the Responsible Authority, in consultation with the DELWP. When approved, the BAM Plan would be endorsed by the Responsible Authority. The BAM Plan should include:
 - a) A strategy for managing and mitigating bird and bat strike arising from the wind energy facility operation. The strategy must include procedures for the regular removal of carcasses likely to attract raptors to areas near wind turbines;



- b) A procedure for addressing significant impacts of birds and bat populations caused by the wind farm. This procedure must provide that the operator of the wind energy facility immediately investigates the possible causes of any significant impacts on bird and bat populations, and thereafter designs and implement measures to mitigate those impacts in consultation with the responsible authority and DELWP;
- c) A monitoring period of not less than two years to record, by species, any bird and bat strikes; and,
- d) A strategy to manage and/or monitor the wind farm beyond the two-year period depending upon the results of the two years period referred to above. The strategy would include provisions to take account of any changes to weather patterns during the initial two-year monitoring period.



8 ADDITIONAL REQUIREMENTS

Further requirements associated with development of the study area, as well as additional studies or reporting that may be required, are provided in Table 13.

Table 13. Summary of project planning and approval pertaining to biodiversity.

Relevant Legislation	Implications	Further Action
Environment Protection and Biodiversity Conservation Act 1999	Given the presence of significant species (Strzelecki Gum and Growling Grass Frog) identified within the study area, an EPBC Act referral has been submitted to the Commonwealth (2020/8612).	An EPBC Act referral has been submitted to DAWE and based on the detailed field investigations (Ecology and Heritage Partners 2019) the project is not likely to significantly impact any matters of National Environmental Significance, including listed species and ecological communities.
Environment Effects Act 1978	Based on a review of ecological impacts associated with the proposed development, it is Ecology and Heritage Partners' position that an EES referral is required for this project.	Refer the project to the Victorian Minister for Planning.
Flora and Fauna Guarantee Act 1988	Field surveys recorded one 'listed' flora species (Strzelecki Gum) and several species listed as 'protected' species under the FFG Act. There are no proposed impacts to Strzelecki Gum. A permit under the FFG Act will be required for 'protected' species proposed to be impacted to facilitate access and egress to the site via public roads.	Prepare and submit a FFG Act Permit application.
Planning and Environment Act 1987	A Planning Permit from Baw Baw Shire, South Gippsland Shire and Latrobe City Councils will be required under Clause 52.17 to remove <u>any</u> native vegetation within the project footprint. A permit will also be required under Clause 42.01 (ESO5) and Clause 52.32	Prepare and submit a Planning Permit application(s).
Catchment and Land Protection Act 1994	Several weed species listed under the CaLP Act were recorded within the study area. To meet requirements under the CaLP Act, listed noxious weeds should be appropriately controlled throughout the study area.	Manage the risk of introducing and spreading weeds/ pests during construction.
Wildlife Act 1975	Any persons engaged to conduct salvage and translocation or general handling of terrestrial fauna species must hold a current Management Authorisation.	Ensure wildlife specialists hold a current Management Authorisation.



REFERENCES

- Arnett, E.B., technical editor. 2005. Relationships between bats and wind turbines in Pennsylvania and West Virginia: an assessment of bat fatality search protocols, patterns of fatality, and behavioural interactions with wind turbines. A final report submitted to the Bats and Wind Energy Cooperative. Bat Conservation International. Austin, Texas, USA.
- AusWEA. 2005. Wind Farms and Birds: Interim Standards for Risk Assessment. Australian Wind Energy Association Report. Prepared for the Australian Wind Energy Association by Brett Lane & Associates Pty Ltd. In association with Aria Professional Services Pty Ltd. Report no. 2003.35(2.2).
- Bearwald, E.F., D'Amours, G.H., Klug, B.J. and Barclay, R.M.R. 2008. Barotrauma is a significant cause of bat fatalities at wind turbines. *Current Biology* **18(16)**: 695-696.
- Bennett, E. 2012. Hepburn Wind Farm Bird and Bat Mortality Survey Interim Report 11th July 2011 9th January 2012. Unpublished report prepared by Elmoby Ecology for Hepburn Wind Farm.
- Biosis 1998. Flora and Fauna Assessment of Darlimurla Forest Block. Report prepared by S.G. Mueck, L.M. Williams and J.G. Smith.
- Birdline Victoria archives (multiple dates). Previous document records of birds within the local area.
- Chamberlain, D.E., Rehfisch, M.R., Fox, A.D., Desholm, M, and Anthony, S.J. 2006. Mortality in wind turbine collision risk models The effect of avoidance rates on bird mortality predictions made by wind turbine collision risk models. *Ibis* **148**: 198–202.
- Christidis, L. and Boles, W.E 2008. *Systematics and Taxonomy of Australian Birds*. CSIRO Publishing, Collingwood, Victoria.
- Churchill, S. 1998. Australian Bats. Reed New Holland, Sydney.
- Cogger, H. G (Ed). 1996. Reptiles and Amphibians of Australia. 5th Edition. Reed Books Australia, Victoria.
- Cogger, H.G., Cameron, E.E., Sadlier, R.A. and Eggler, P 1993. *The Action Plan for Australian Reptiles*. Australian Nature conservation Agency, Canberra, ACT.
- Cryan, P. M. and Barclay, M. R. 2009. Causes of bat fatalities at wind turbines: hypotheses and predictions. *Journal of Mammology* **90**: 1330–1340.
- DAWE 2020. Protected Matters Search Tool: Interactive Map [www Document]. URL: http://www.environment.gov.au/epbc/pmst/. Commonwealth Department of the Agriculture, Water and the Environment, Canberra, ACT.
- DELWP 2017a. Policy and planning guidelines Development of wind energy facilities in Victoria. Victoria Department of Environment, Land, Water and Planning. Melbourne, November 2017.
- DELWP 2017b. Guidelines for the removal, destruction or lopping of native vegetation. Department of Environment, Land, Water and Planning. Melbourne, December 2017.
- DELWP 2018a. Victorian Biodiversity Atlas. Sourced from GIS layers: "VBA_FLORA25", "VBA_FLORA100", "VBA_FAUNA25", "VBA_FAUNA100", March 2018. Victorian Department of Environment, Land, Water and Planning, Melbourne, Victoria.
- DELWP 2018b. Assessor's handbook applications to remove, destroy or lop native vegetation. The State of Victoria Department of Environment, Land, Water and Planning. Melbourne, October 2018.



- DELWP 2019a. *Flora and Fauna Guarantee Act 1988* Threatened List December 2019. Victorian Department of Environment, Land, Water and Planning, Melbourne, Victoria.
- DELWP 2019b. *Flora and Fauna Guarantee Act 1988* Protected Flora List November 2019. Victorian Department of Environment, Land, Water and Planning. Melbourne, Victoria.
- DELWP 2019c. Greater Glider (*Petauroides volans* subsp. *volans*). Action Statement No. 267. Flora and Fauna Guarantee Act 1988.
- DELWP 2020a. Native Vegetation Information Management Tool [www Document]. URL: https://nvim.delwp.vic.gov.au/. Victorian Department of Environment, Land, Water and Planning, Melbourne, Victoria.
- DELWP 2020b. NatureKit Map [www Document]. URL: <http://maps.biodiversity.vic.gov.au/viewer/?viewer=NatureKit>. Victorian Department of Environment, Land, Water and Planning, Melbourne, Victoria.
- DELWP 2020c. Ecological Vegetation Class (EVC) Benchmarks for each Bioregion [www Document]. URL: https://www.environment.vic.gov.au/biodiversity/bioregions-and-evc-benchmarks. Victorian Department of Environment, Land, Water and Planning, Melbourne, Victoria.
- DELWP 2020d. VicPlan [www Document]. URL: https://mapshare.maps.vic.gov.au/vicplan/. Victorian Department of Environment, Land, Water and Planning, Melbourne, Victoria.
- DELWP 2020e. Planning Schemes Online [www Document]. URL: http://planningschemes.dpcd.vic.gov.au. Department of Environment, Land, Water and Planning, Melbourne, Victoria.
- DEPI 2014. Advisory List of Rare or Threatened Plants in Victoria. Victorian Department of Environment and Primary Industries, Melbourne, Victoria.
- DEWHA 2008. Approved Conservation Advice for Callitris oblonga (Pygmy Cypress-pine). Department of the Environment, Water, Heritage and the Arts. Commonwealth of Australia, Canberra, ACT.
- DEWHA 2009a. Significant survey guidelines for the vulnerable Growling Grass Frog (*Litoria raniformis*. Nationally threatened species and ecological communities EPBC Act policy statement 3.14. Department of Environment, Water, Heritage and the Arts. Commonwealth of Australia, Canberra, ACT.
- DEWHA 2009b. National Koala Conservation and Management Strategy 2009 -2014. Endorsed by *Natural Resources Management Ministerial Council.* Department of the Environment, Water, Heritage and the Arts. Commonwealth of Australia, Canberra, ACT.
- DEWHA 2010a. Survey Guidelines for Australia's Threatened Frogs. Guidelines for detecting frogs listed as threatened under the *Environment Protection and Biodiversity Conservation Act 1999*. Department of the Environment, Water, Heritage and the Arts. Commonwealth of Australia, Canberra, ACT.
- DEWHA 2010b. Survey Guidelines for Australia's Threatened Bats. Guidelines for detecting bats listed as threatened under the *Environment Protection and Biodiversity Conservation Act 1999*. Department of the Environment, Water, Heritage and the Arts. Commonwealth of Australia, Canberra, ACT.
- DEWHA 2010c. Survey Guidelines for Australia's Threatened Birds. Guidelines for detecting birds listed as threatened under the *Environment Protection and Biodiversity Conservation Act 1999*. Department of the Environment, Water, Heritage and the Arts. Commonwealth of Australia, Canberra, ACT.
- DEWHA 2010d. Gippsland Red Gum Grassy Woodland and Associated Native Grassland A nationally threatened ecological community *Environment Protection and Biodiversity Conservation Act 1999*.



Policy Statement 3.22. Department of the Environment, Water, Heritage and the Arts. Commonwealth of Australia, Canberra, ACT.

- DoE 2013. Significant Survey Guidelines 1.1. Matters of National Environmental Significance. Commonwealth Department of the Environment, Canberra, ACT.
- DoEE 2017. EPBC Act Policy Statement 3.21. Industry guidelines for avoiding, assessing and mitigating impacts on EPBC Act listed migratory shorebird species. Commonwealth Department of the Environment and Energy, Canberra, ACT.
- DSE 2003. Action Statement: *Flora and Fauna Guarantee Act 1988*. Narracan Burrowing Crayfish. No. 127. Victorian Department of Sustainability and Environment.
- DSE 2004. Vegetation quality assessment manual: Guidelines for applying the habitat hectares scoring method. Version 1.3. Victorian Department of Sustainability and Environment, Melbourne Victoria.
- DSE 2006. Ministerial guidelines for assessment of environmental effects under the *Environment Effects Act 1978*. Seventh edition. Victorian Department of Sustainability and Environment, Melbourne Victoria.
- DSE 2009. Advisory list of Threatened Invertebrate Fauna in Victoria 2009. Victorian Department of Sustainability and Environment, Melbourne, Victoria.
- DSE 2011a. *The Department of Sustainability and Environment Approved Survey Standards: Greater Glider* <u>*Petauroides volans.*</u> 2 May 2011. Version 1.0. Victorian Department of Sustainability and Environment, Melbourne Victoria.
- DSE 2011b. The Department of Sustainability and Environment Approved Survey Standards: Powerful Owl <u>Ninox strenua</u>. 2 May 2011. Version 1.0. Victorian Department of Sustainability and Environment, Melbourne Victoria.
- DSE 2011b. Native Vegetation Technical information sheet: Defining an acceptable distance for tree retention during construction works. Victorian Department of Sustainability and Environment, Melbourne, Victoria.
- DSE 2011c. The Department of Sustainability and Environment Approved Survey Standards: Sooty Owl <u>Tyto</u> <u>tenebricosa</u>. 2 May 2011. Version 1.0.
- DSE 2011d. The Department of Sustainability and Environment Approved Survey Standards: Masked Owl <u>Tyto</u> <u>novaehollandiae</u>. 2 May 2011. Version 1.0.
- DSE 2013a. Advisory List of Threatened Vertebrate Fauna in Victoria. Victorian Department of Sustainability and Environment, Melbourne, Victoria.
- DSE 2013b. Monitoring owls in South Gippsland after bushfire: Black Saturday Victoria 2009 Natural values fire recovery program. Authors: Rolf Willig, Shane Atkins. Prepared for Victorian Department of Sustainability and Environment, Melbourne, Victoria.
- Duncan, A., G.B. Baker and N. Montgomery 1999. *The Action Plan for Australian Bats*. Environment Australia. Canberra: Environment Australia.
- Ecology and Heritage Partners 2019. Matters of National Environmental Significance for the Proposed Delburn Wind Farm, Gippsland, Victoria. Melbourne, Victoria. Unpublished report for Delburn Wind Farm Pty Ltd by Ecology and Heritage Partners, Melbourne, Victoria.
- Ecology and Heritage Partners 2020. Existing Conditions of the Proposed Delburn Wind Farm, Gippsland, Victoria. Unpublished report for Delburn Wind Farm Pty Ltd by Ecology and Heritage Partners, Melbourne, Victoria.



- EPA 1991. Construction Techniques for Sediment Pollution Control. Published document prepared by the Victorian Environment Protection Authority, Victoria.
- EPA 1996. Environmental Guidelines for Major Construction Sites. Published document prepared by the Victorian Environmental Protection Authority (EPA).
- Farfán, M.A., Vargas, J.M., Duarte, J. and Real, R. 2009. What is the impact of wind farms on birds? A case study in southern Spain. *Biodiversity Conservation* **18**: 3741–3758.

Garnett, S.T. and Crowley, G. M. 2000. *The Action Plan for Australian Birds 2000*. Environment Australia, Canberra.

- Goldingay, R.L. 2009, 'Characteristics of tree hollows used by Australian birds and bats', *Wildlife Research*. **36**: 394-409.
- Horn, J. W., Arnett, E. B. and Kunz, T. H. 2008a. Behavioural Responses of Bats to Operating Wind Turbines. Journal of Wildlife Management. **72**: 123–132.
- Horn, J. W., Arnett, E. B., Jensen, M., and Kunz, T. H. 2008b. Testing the effectiveness of an experimental acoustic bat deterrent at the Maple Ridge wind farm. Report Prepared for: The Bats and Wind Energy Cooperative and Bat Conservation International, Austin, Texas, USA.
- Hull, C.L. and Cawthen, L. 2012. Bat fatalities at two wind farms in Tasmania, Australia: bat characteristics, and spatial and temporal patterns. *New Zealand Journal of Zoology*. **40**: 5-15.
- Janss, G.F.E. and Ferrer, M. 2000. Rate of bird collision with power lines: effects of conductor-marking and static wiremaking. *Journal of Field Ornithology*. **69**: 8-17
- Kunz, T.H., E.B. Arnett, W.P. Erickson, A.R. Hoar, G.D. Johnson, R.P. Larkin, M.D. Strickland, R.W. Thresher, and M.D. Tuttle. 2007. Ecological impacts of wind energy development on bats: questions, research needs, and hypotheses. *Frontiers in Ecology and the Environment* 5: 315–324.
- Kuvlesky, W.P., Brennan, L.A., Morrison, M.L., Boydston, K.K., Ballard, B.M., and Bryant, F.C. 2007. Wind energy development and wildlife conservations: challenges and opportunities. *Journal of Wildlife Management* 71: 2487–2498.
- Leddy, K.L., Higgins, K.F., and Naugle, D.E. 1999. Effects of wind turbines on upland nesting birds in conservation reserve program grasslands. *Wilson Bulletin* **111**: 100–104.
- Lindenmayer, D. B., R. B. Cunningham, M. T. Tanton, A. P. Smith, and H. A. Nix. 1990. Habitat requirements of the mountain brushtail possum and the greater glider in the montane ash-type eucalypt forests of the central highlands of Victoria. *Australian Wildlife Research* **17**: 467-478
- Lumsden, L. 2007. Guidelines for bat surveys in relation to wind farm developments. ARI, DSE, Melbourne.
- Lumsden, L.F., Moloney, P. and Smales, I. 2019. Developing a science-based approach to defining key species of birds and bats of concern for wind farm developments in Victoria. Arthur Rylah Institute for Environmental Research Technical Report Series No. 301. Department of Environment, Land, Water and Planning, Heidelberg, Victoria.
- Maxwell, S., Burbidge, A A. And Morris, K (Eds) 1996. The 1996 *Action Plan for Australian Marsupials and Monotremes*. Wildlife Australia for Australasian Marsupial and Monotreme Specialist Group and the IUCN Species Survival commission, Switzerland.
- Menkhorst, P. 1995. *Mammals of Victoria*. Oxford University Press, Melbourne.



- Menkhorst, P. and Knight, F. 2004. A Field Guide to the Mammals of Australia. 2nd Edition. Oxford University Press, Victoria.
- Ministry of Natural Resources (MNR) Ontario 2007. Guidelines to Assist in the Review of Wind Power Proposals – Potential Impacts to Bats and Bat Habitats. Developmental Working Draft.
- Moloney, P.D., Lumsden, L.F. and Smales, I. 2019. Investigation of existing post-construction mortality monitoring at Victorian wind farms to assess its utility in estimating mortality rates. Arthur Rylah Institute for Environmental Research Technical Report Series No. 302. Department of Environment, Land, Water and Planning, Heidelberg, Victoria.
- Nelson, J. S. 1994. Fishes of the World. 3rd Edition. John Wiley and Sons, New York, USA.
- Piersma, T, Zwarts, L and Buggermann, J. H. 1990. Behaviour aspects of the departure of waders before long distances flights: flocking vocalisation, flight paths and diurnal timing. *Ardea* **78**: 157-184
- Sand, D.P.A and New, T.R. 2002. Action Plan for Australian Butterflies. Environment Australia, Canberra
- Sæther, B.E. and Bakke, Ø. 2000. Avian life history variation and contribution of demographic traits to the population growth rate. *Ecology* **81**: 642–653.
- SEWPaC 2011a. Survey guidelines for detecting Australia's threatened mammals: *Guidelines for detecting mammals listed as threatened under the Environment Protection and Biodiversity Conservation Act 1999.* Department of Sustainability, Environment, Water, Populations and Communities. Canberra.
- SEWPaC 2011b. Environment Protection and Biodiversity Conservation Act 1999 draft referral guidelines for the endangered Southern Brown Bandicoot (eastern), Isoodon obesulus obesulus. Department of Sustainability, Environment, Water, Populations and Communities. Canberra.
- Still, D., Painter, S. Lawrence, E.S. Little, B. and Thomas, M. 1995. Birds, wind farms, Blyth Harbour. Proceedings of the 16th British Wind Energy Association Conference. Pp: 175–181.
- Strahan, R. (Ed) 1995. The Mammals of Australia. Reed Books, Sydney, NSW.
- Tulp, I., McChesney, S and De Goeij, P. 1994. Migratory departures of waders from north-western Australia: behaviour, timing and possible migration routes. *Ardea* 82: 201-221.
- Vine SJ, Crowther MS, Lapidge SJ, Dickman CR, Mooney N, Piggott MP and English AW 2009. Comparison of methods to detect rare and cryptic species: a case study using the red fox (Vulpes vulpes). *Wildlife Research* **36**: 436-446
- Weller, T.J. and Zabel, C.J. 2002. Variation in bat detections due to detector orientation in a forest. Wildlife *Society Bulletin* **30(3)**: 922-930.
- Williams, T. C., Williams, J. M., Ireland, L. C. and Teal, J. M. 1981 Autumnal bird migration over western North Atlantic Ocean. Amer. *Birds*. **31**: 251-267
- Willig, R. and Atkins, S. 2014. Summary Report Central Gippsland Owl Monitoring Program. Treefrog Environmental Services. Parks Victoria, Latrobe District.
- Willig, R. and Atkins, S. 2016. Summary Report East Gippsland Owl Monitoring Program. Treefrog Environmental Services. Parks Victoria, Latrobe District.
- Willig, R. and Atkins, S. 2017. Summary Report Central Gippsland Owl Monitoring Program. Treefrog Environmental Services. Parks Victoria, Latrobe District.
- Winkelman, J.E. 1992a. The impact of the Sep Wind Park near Oosterbierum (Fr.), The Netherlands, on birds. 1. Collision victims. RIN-Rapport 92/2. Rijksinstitut voor Natuurbeheer. Arnhem, The Netherlands.



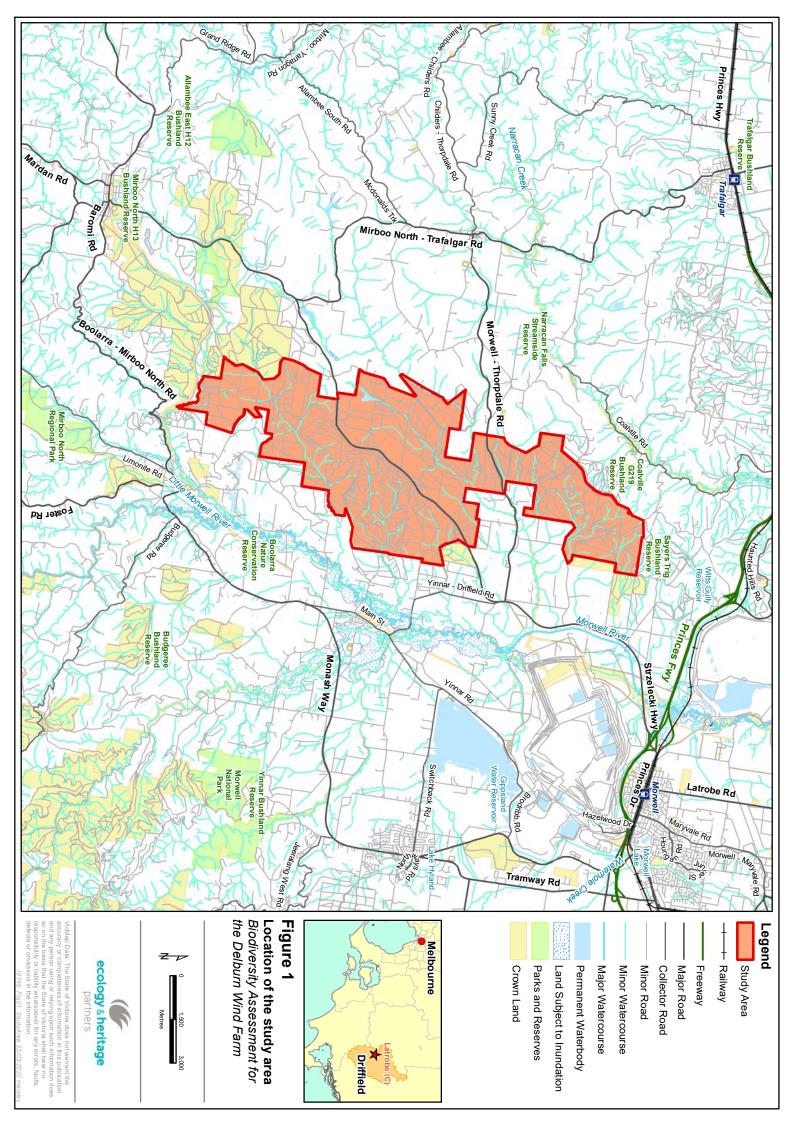
- Winkelman, J.E. 1992b. The impact of the Sep wind Park near Oosterbierum (Fr.), The Netherlands on birds.2. nocturnal collision victims. RIN-Rapport 92/3. Rijksinstitut voor Natuurbeheer, Arnhem, The Netherlands.
- Wintle, B.A., Kavanagh, R.P., McCarthy, M.A. and Burgman, M.A. 2005. Estimating and Dealing with Detectability in Occupancy Surveys for Forest Owls and Arboreal Mammals. *Journal of Wildlife Management* **69(3)**: 905–917
- Woinarski J. C. Z., Burbidge A. A. and Harrison P. 2014. The action plan for Australian mammals 2012. CSIRO Publishing, Collingwood, Victoria.



www.ehpartners.com.au

FIGURES

Biodiversity Assessment for the proposed Delburn Wind Farm, Gippsland, Victoria



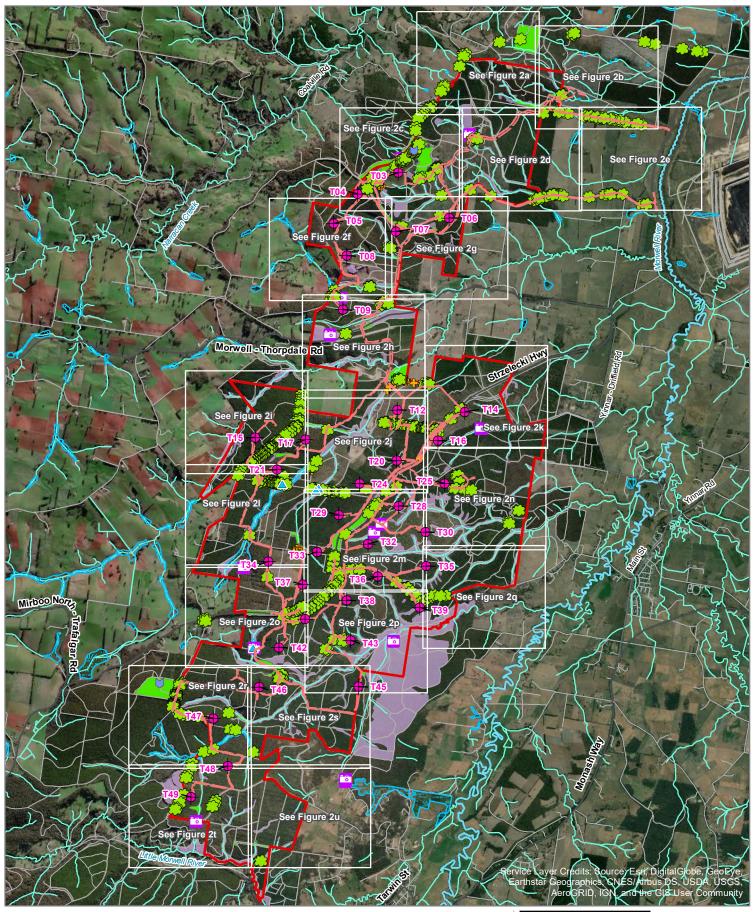


Figure 2 Overview Ecological features *Biodiversity Assessment for the Delburn Wind Farm*

ecology & heritage partners

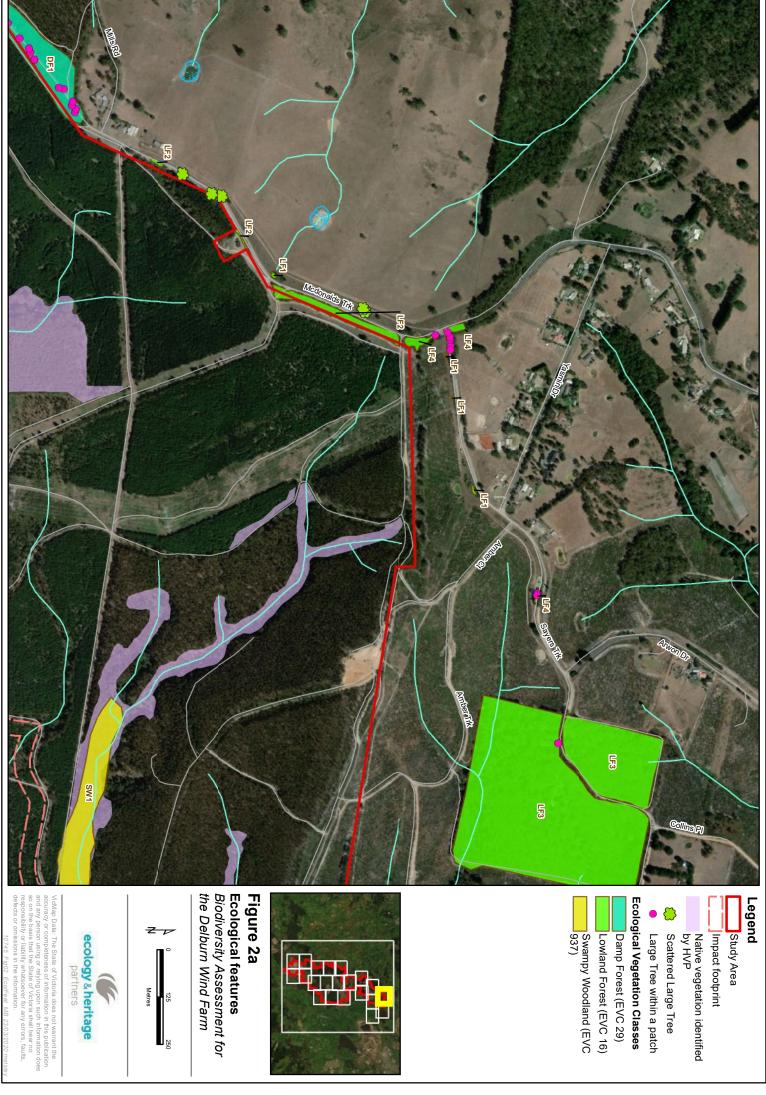
Legend



Koala records (13/11/2018)

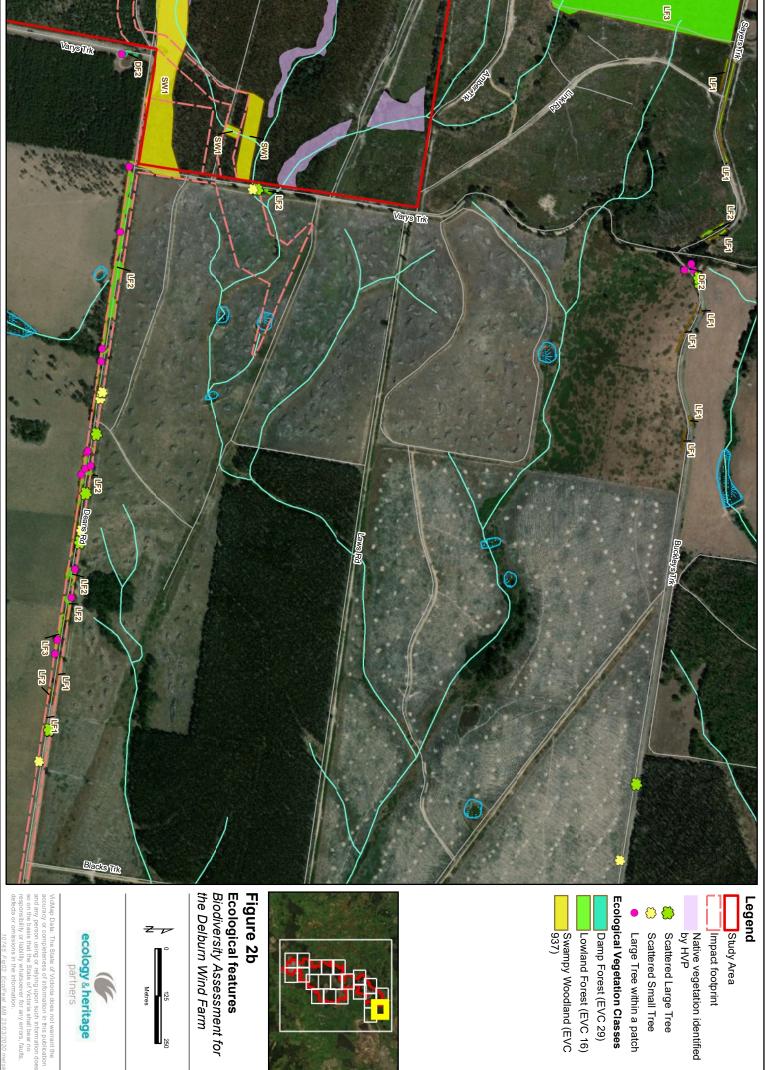


VicMap Data: The State of Victoria does not warrant the accuracy or completeness of information in this publication and any person using or relying upon such information does so on the basis that the State of Victoria shall bear no responsibility or liability whatsoever for any errors, faults, defects or omissions in the information.

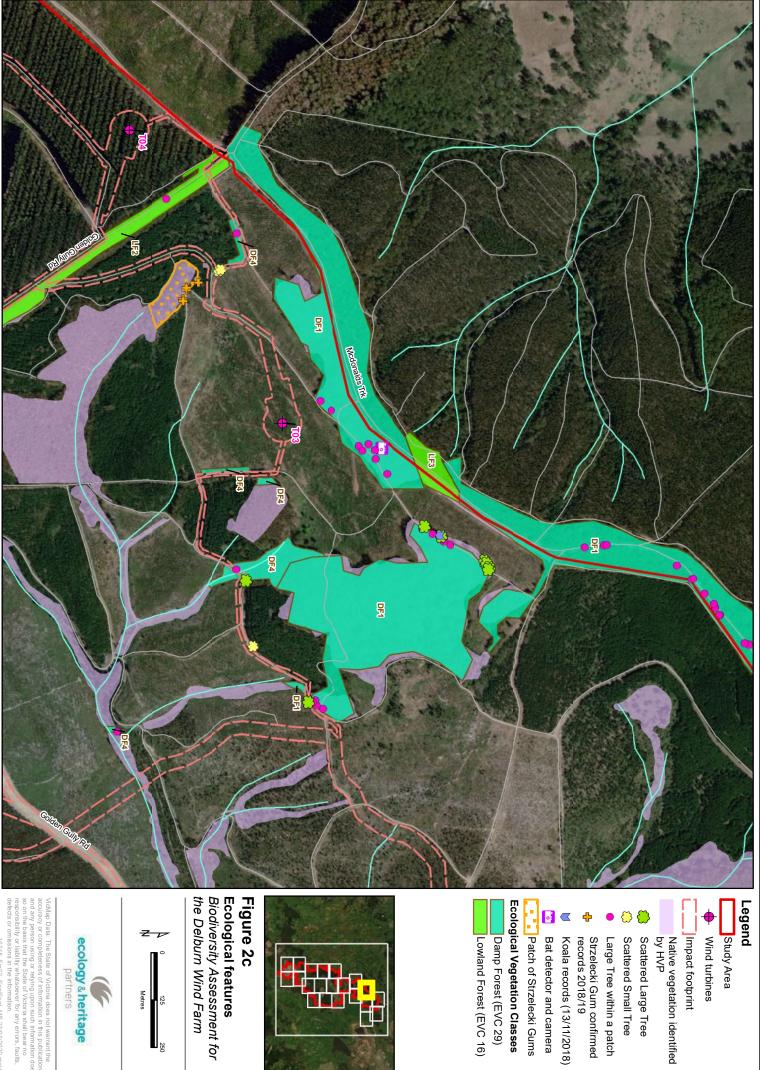


Service Layer Credits: Source: Esri, DigitalGlobe, GeoEye, Earthstar Geographics, CNES/Airbus DS, USDA, USGS, AeroGRID, IGN, and the GIS User Community

, USDA, USGS, AeroGRID, IGN, and the GIS User Community



Service Layer Credits: Source: Esri, DigitalGlobe, GeoEye, Earthstar Geographics, CNES/Airbus DS, USDA, USGS, AeroGRID, IGN, and the GIS User Community



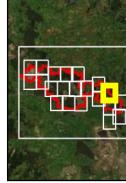
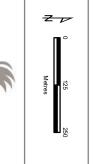


Figure 2c

Ecological features Biodiversity Assessment for the Delburn Wind Farm

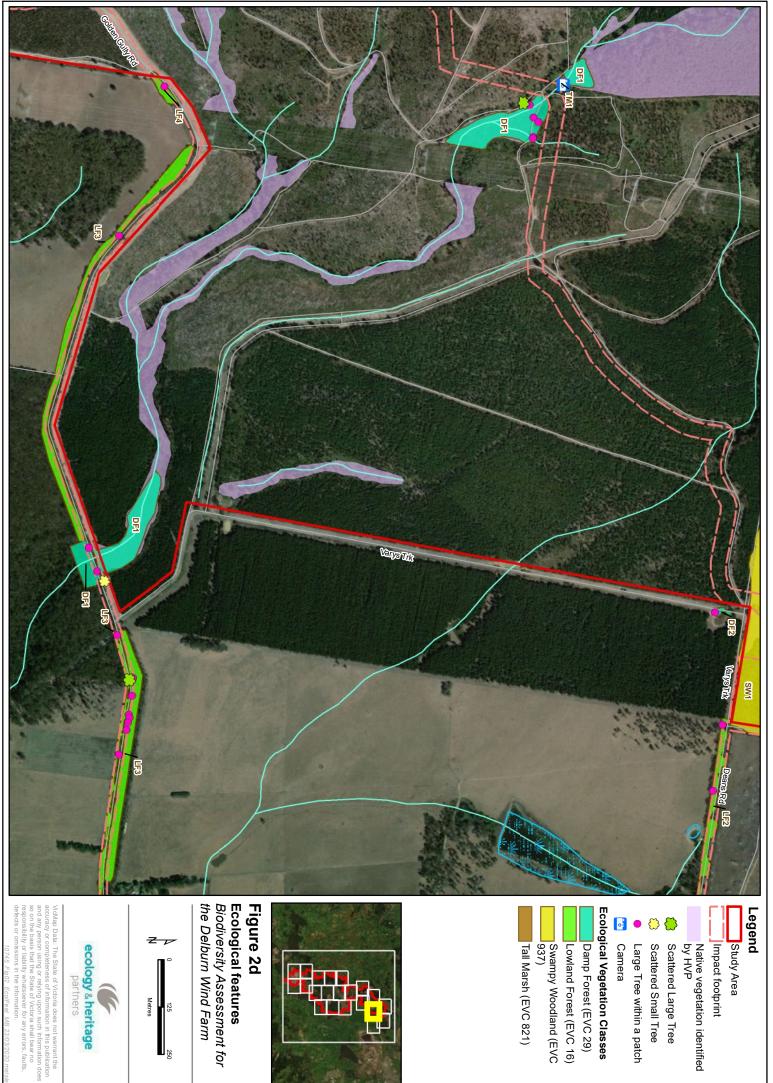


partners

Victoria shall bear no

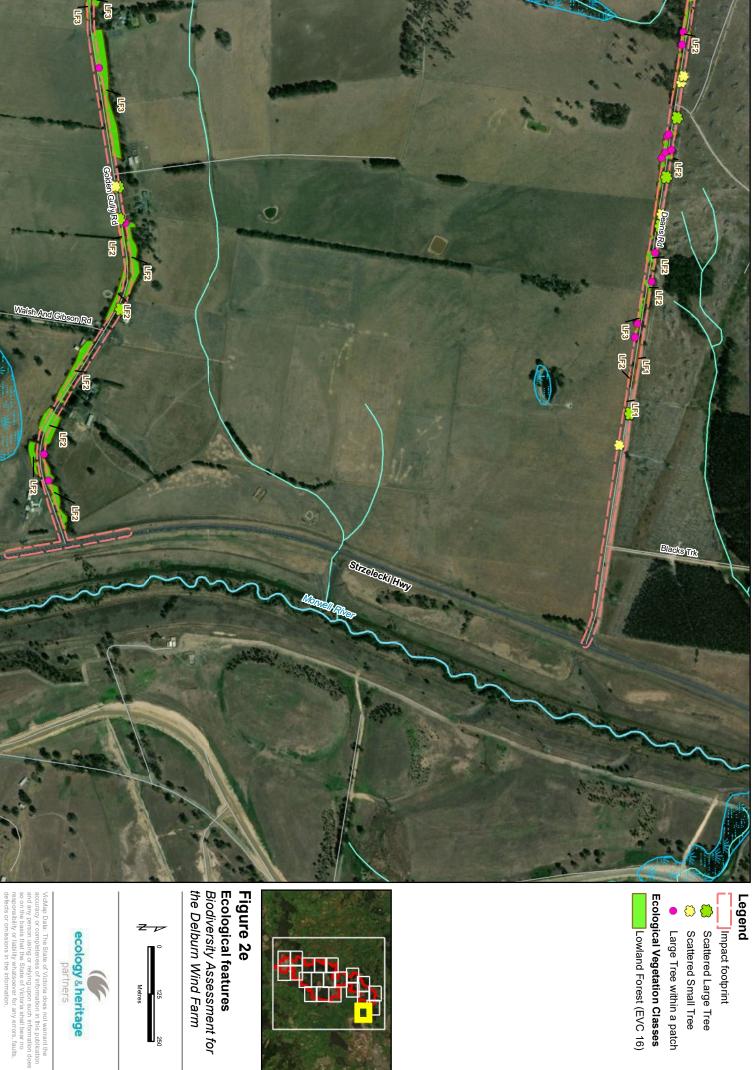
or any errors, faults,





for any errors, faults,

250




Impact footprint



Figure 2e

Ecological features Biodiversity Assessment for the Delburn Wind Farm



ecology & heritage partners

for any errors, faults,

Service Layer Credits: Source: Esri, DigitalGlobe, GeoEye, Earthstar Geographics, CNES/Airbus DS, USDA, USGS, AeroGRID, IGN, and the GIS User Community

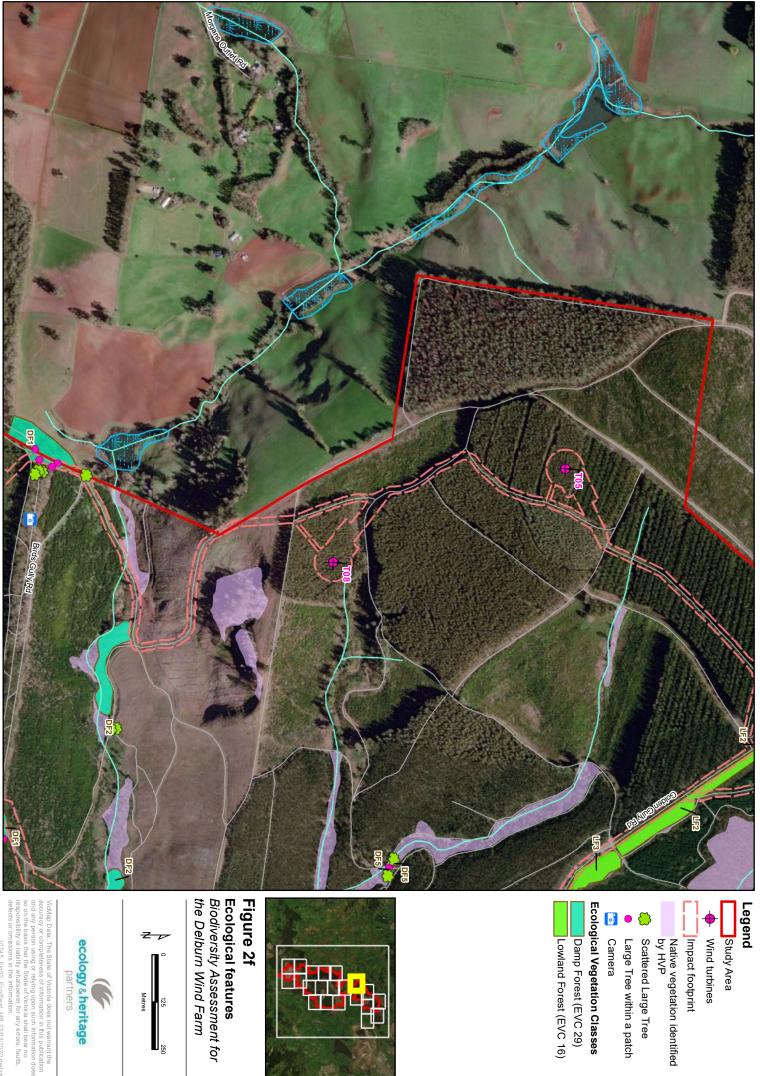




Figure 2f

Ecological features Biodiversity Assessment for the Delburn Wind Farm

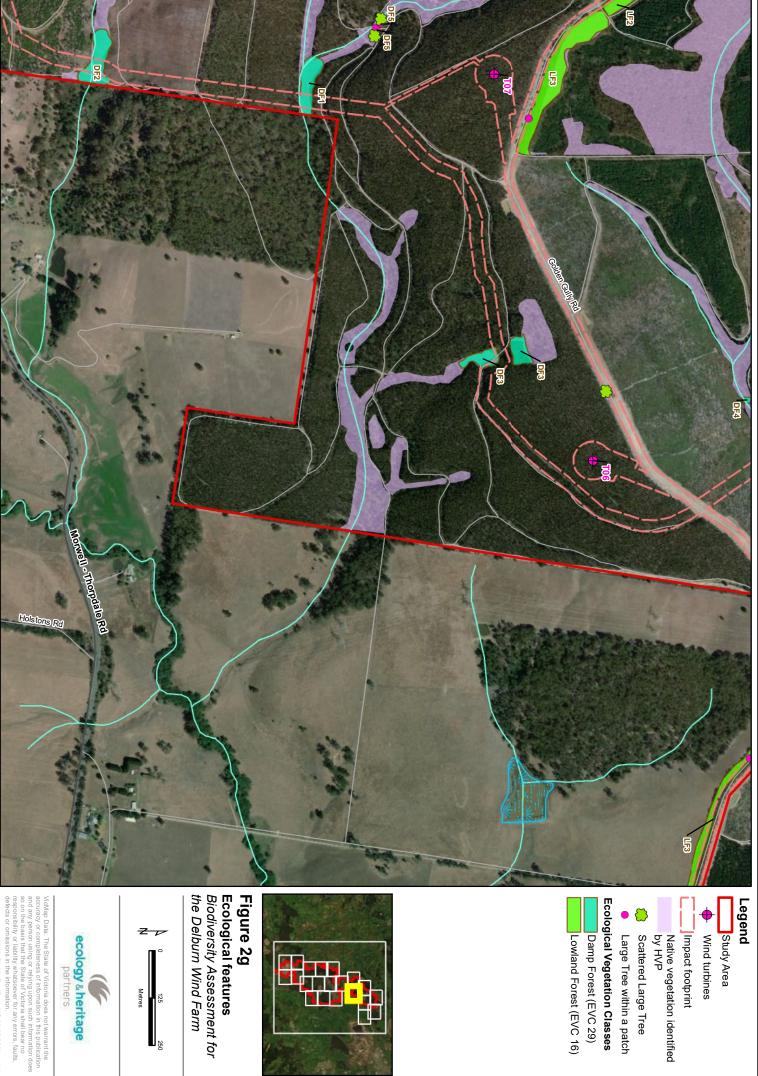
Metres

125

250



for any errors, faults,

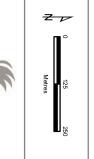


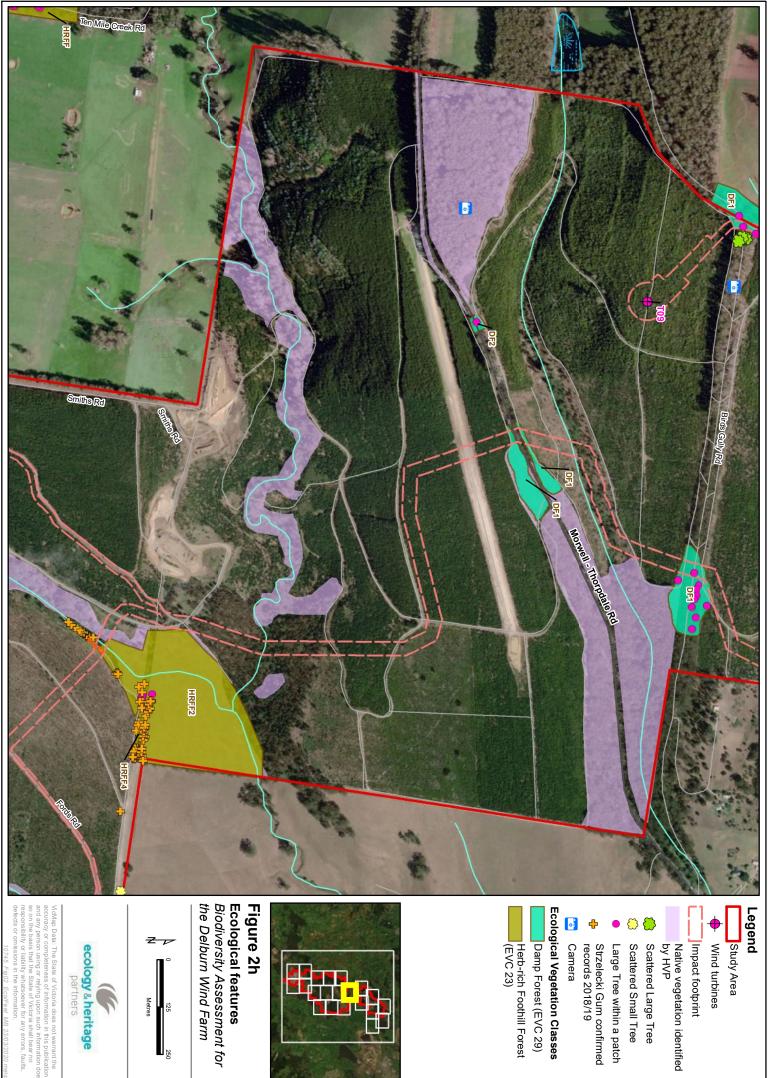
Service Layer Credits: Source: Esri, DigitalGlobe, GeoEye, Earthstar Geographics, CNES/Airbus DS, USDA, USGS, AeroGRID, IGN, and the GIS User Community

Ecological Vegetation Classes Lowland Forest (EVC 16) Native vegetation identified by HVP Impact footprint Damp Forest (EVC 29) Large Tree within a patch Scattered Large Tree



Ecological features Biodiversity Assessment for the Delburn Wind Farm





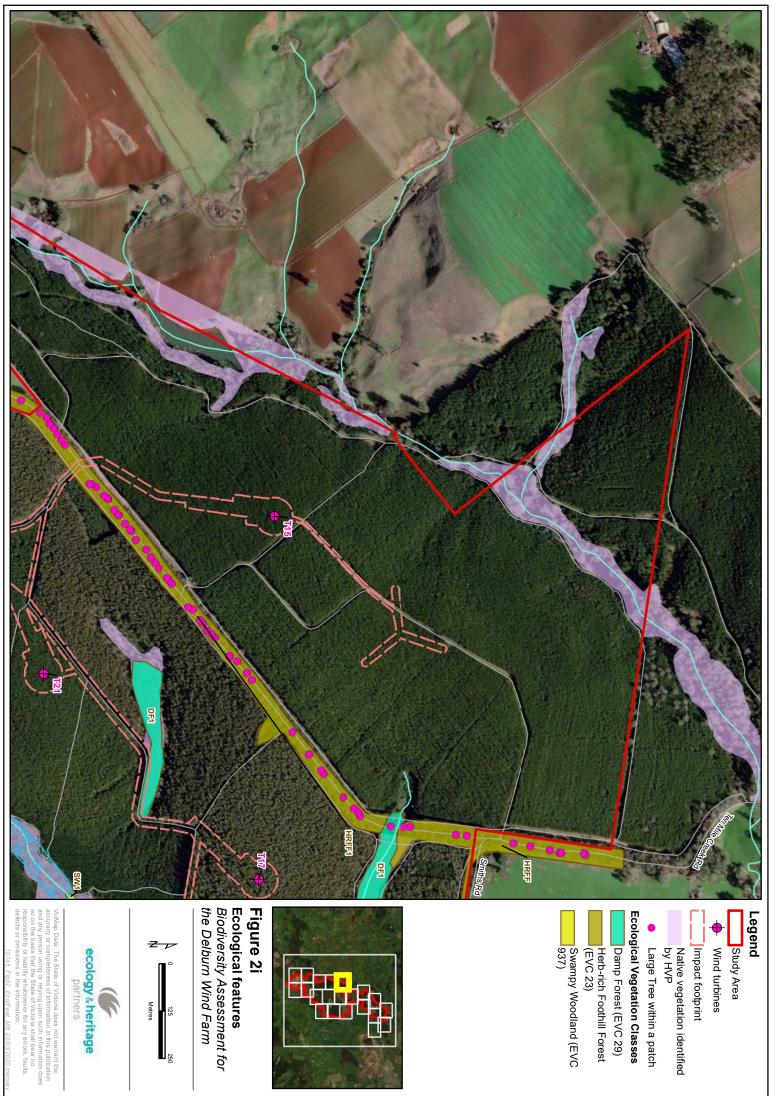
Service Layer Credits: Source: Esri, DigitalGlobe, GeoEye, Earthstar Geographics, CNES/Airbus DS, USDA, USGS, AeroGRID, IGN, and the GIS User Community

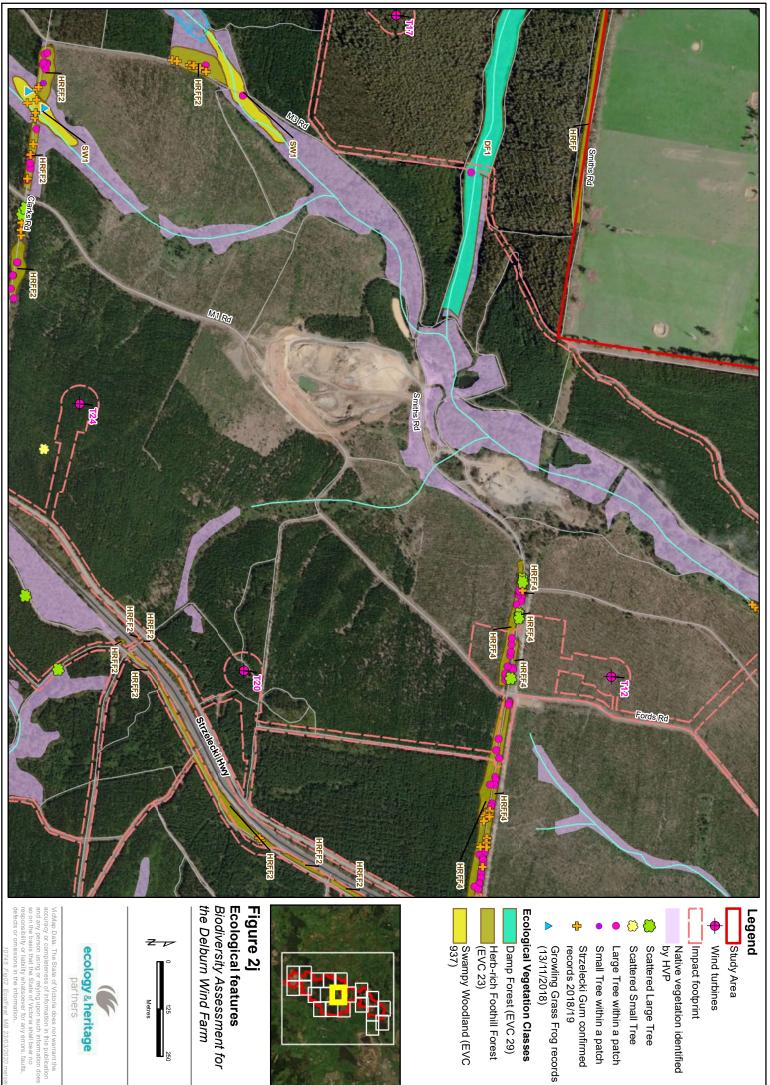
Victoria shall bear no

for any errors, faults,

125

250





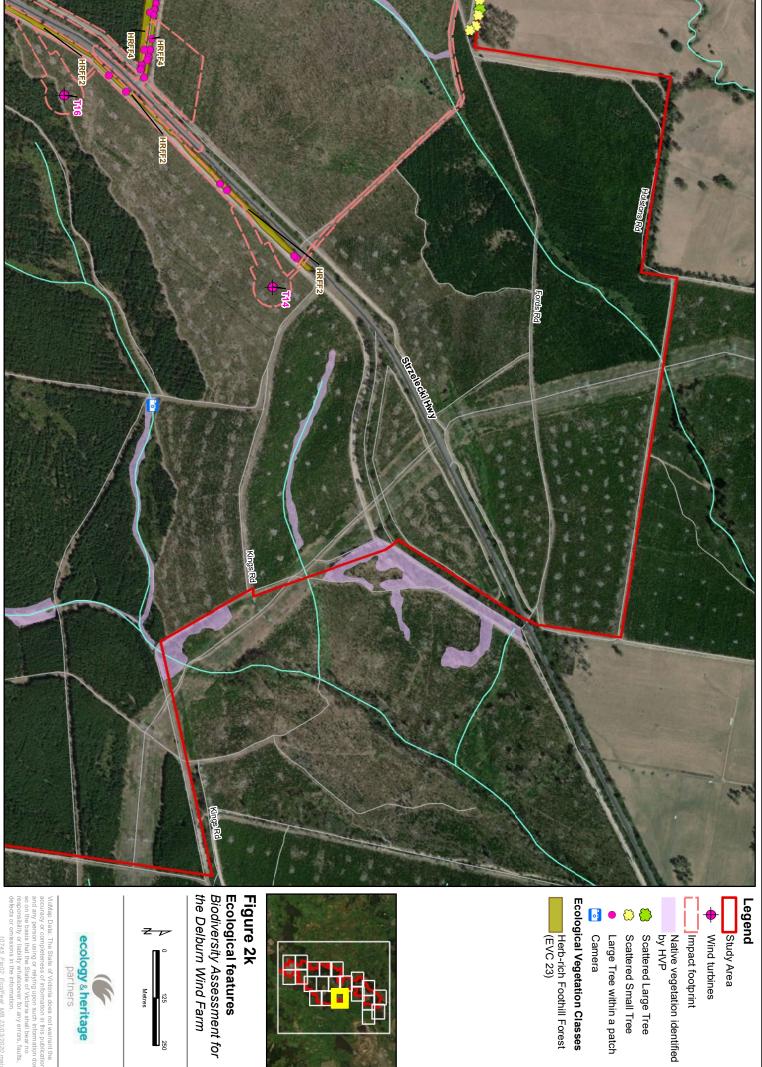




Figure 2k

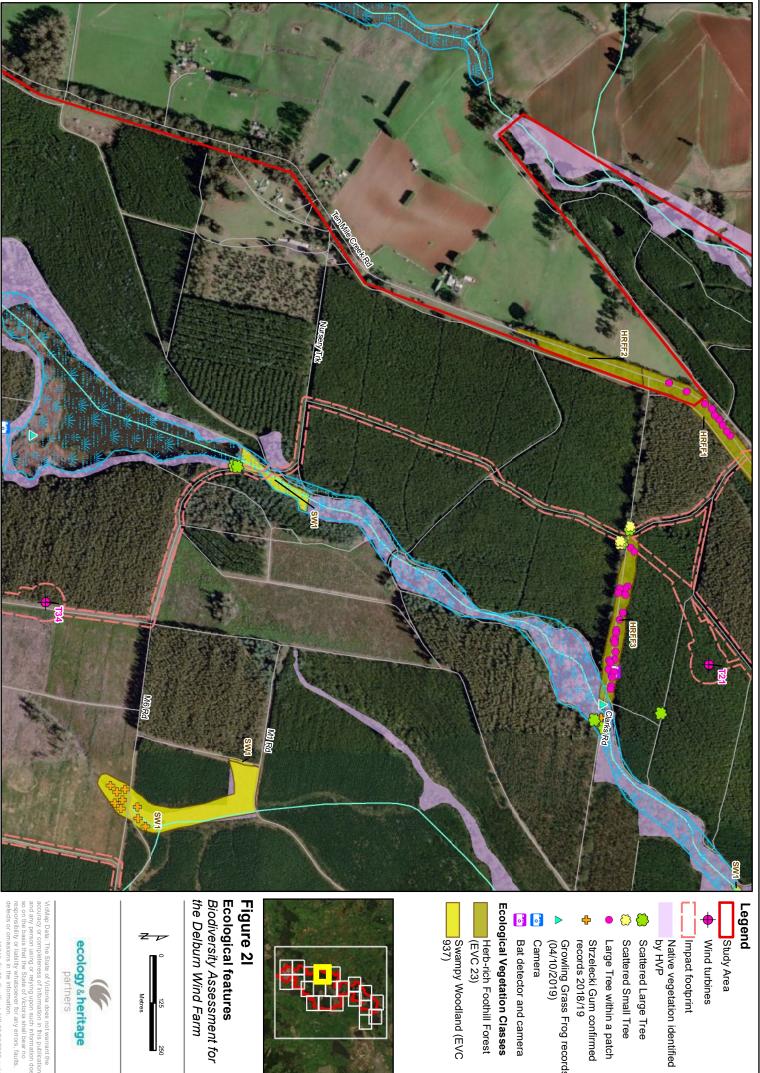
Ecological features Biodiversity Assessment for the Delburn Wind Farm

125



VicMap Data: The State of Victoria does not warrant the accuracy or completeness of information in this publication and any person using or relying upon such information does so on the basis that the State of Victoria shall bear no responsibility or liability whatsoever for any errors, faults,

Service Layer Credits: Source: Esri, DigitalGlobe, GeoEye, Earthstar Geographics, CNES/Airbus DS, USDA, USGS, AeroGRID, IGN, and the GIS User Community



Study Area

Impact footprint

Native vegetation identified by HVP

Scattered Large Tree

Scattered Small Tree

Large Tree within a patch

Strzelecki Gum confirmed records 2018/19

Growling Grass Frog records (04/10/2019)

Camera

Bat detector and camera

Ecological Vegetation Classes Herb-rich Foothill Forest (EVC 23)

Swampy Woodland (EVC 937)

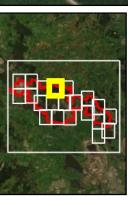


Figure 2I

Ecological features Biodiversity Assessment for

the Delburn Wind Farm

or any errors, faults

Victoria shall bear no



Service Layer Credits: Source: Esri, DigitalGlobe, GeoEye, Earthstar Geographics, CNES/Airbus DS, USDA, USGS, AeroGRID, IGN, and the GIS User Community

10745, Fig02, EcolFeat, MB 23/03/2020 (

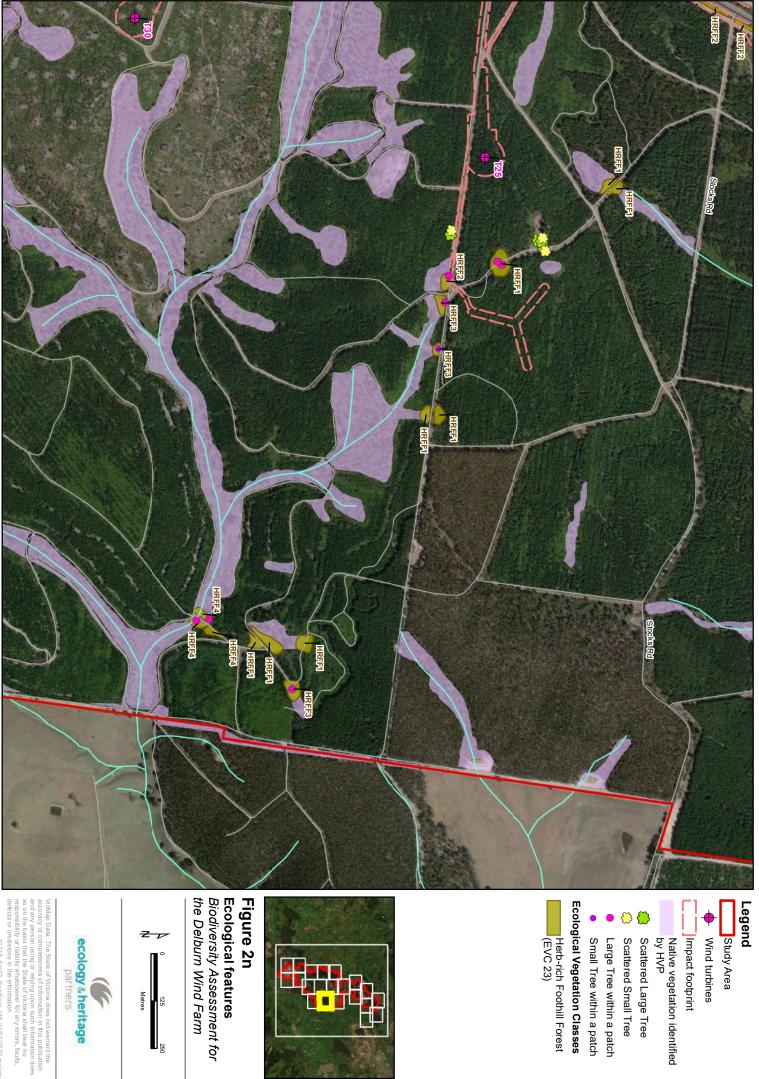





Figure 2n

Ecological features Biodiversity Assessment for the Delburn Wind Farm



Service Layer Credits: Source: Esri, DigitalGlobe, GeoEye, Earthstar Geographics, CNES/Airbus DS, USDA, USGS, AeroGRID, IGN, and the GIS User Community

Study Area

Wind turbines Impact footprint

Native vegetation identified by HVP

Scattered Large Tree

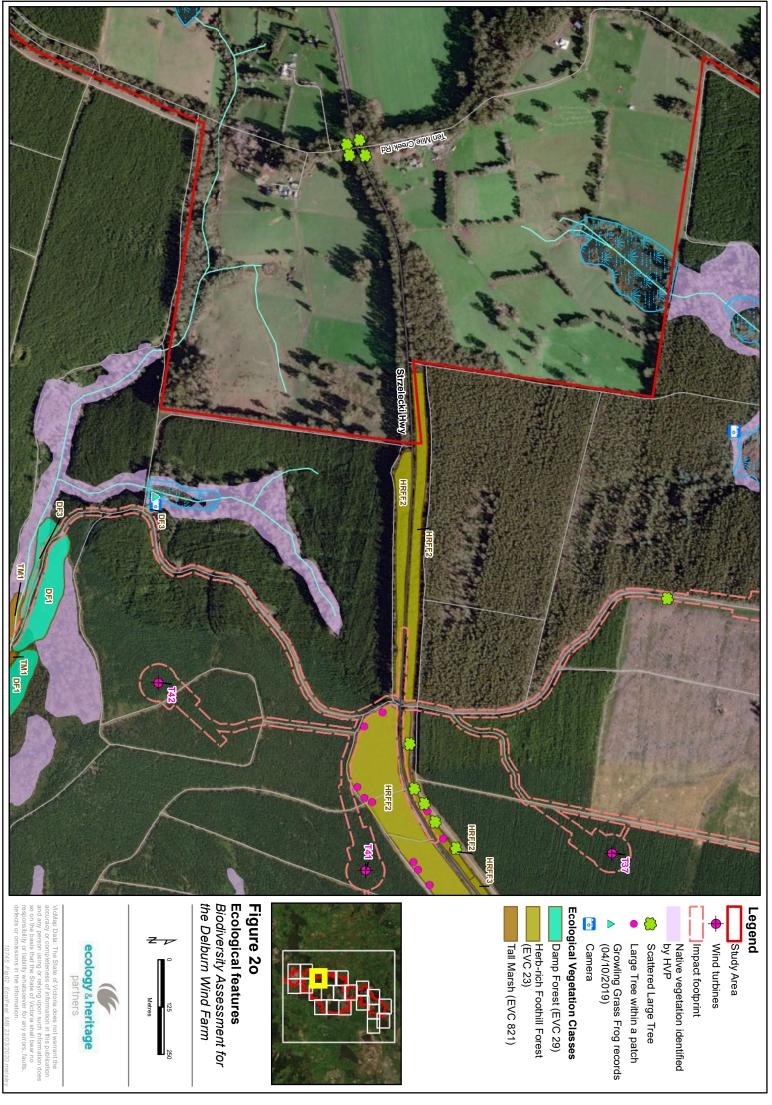
Scattered Small Tree

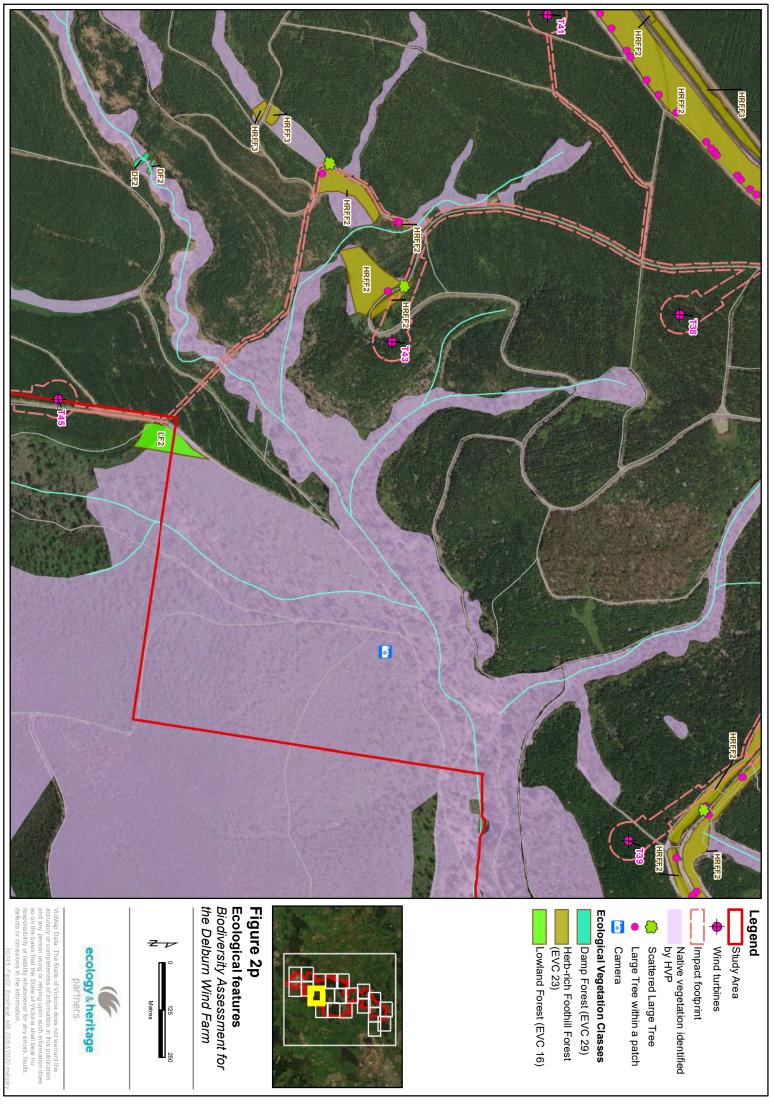
Large Tree within a patch

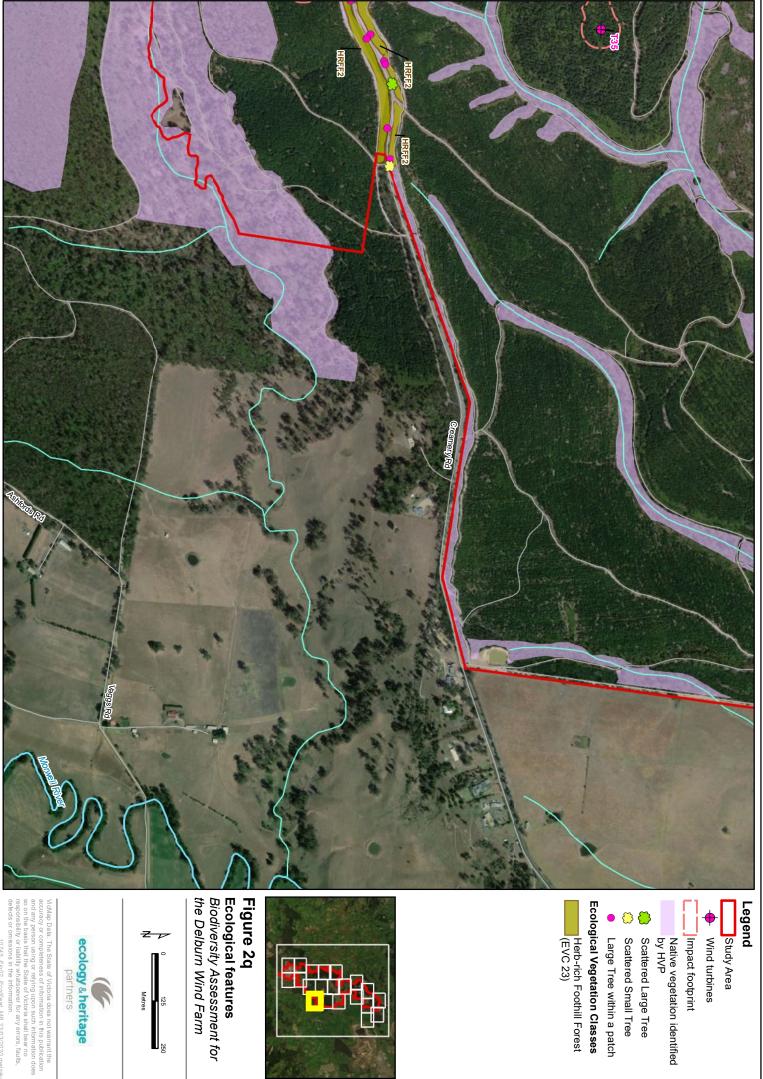
Ecological Vegetation Classes

Herb-rich Foothill Forest (EVC 23)

Small Tree within a patch



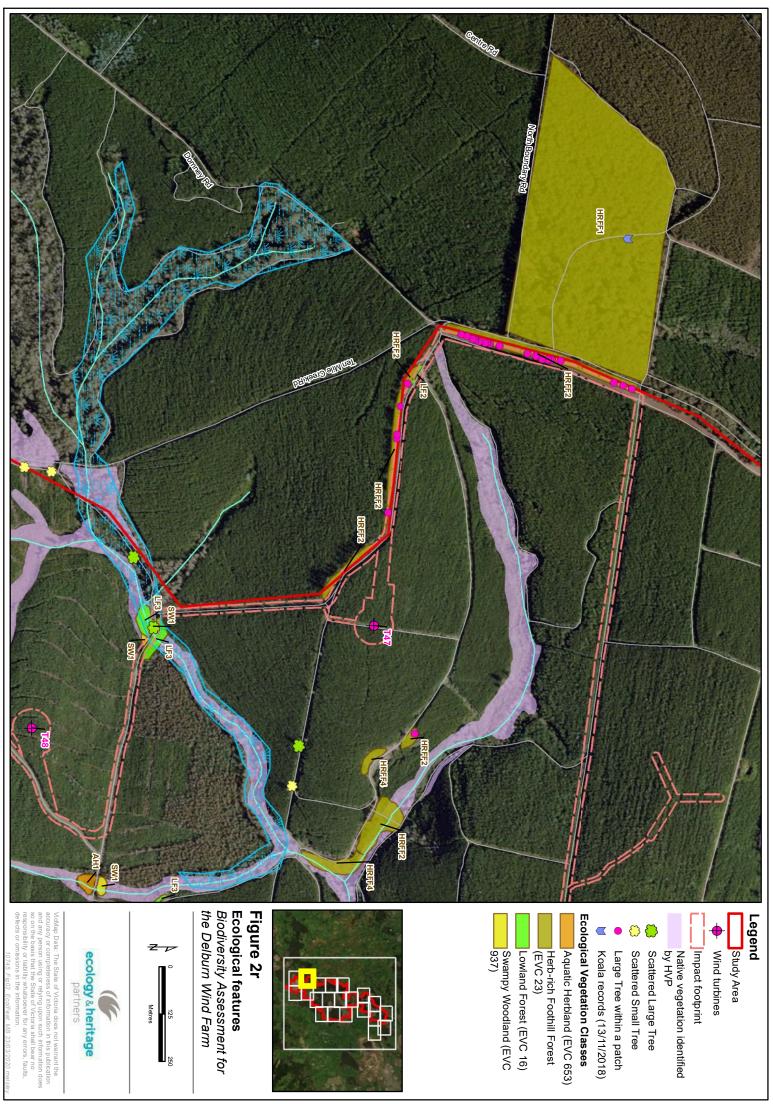


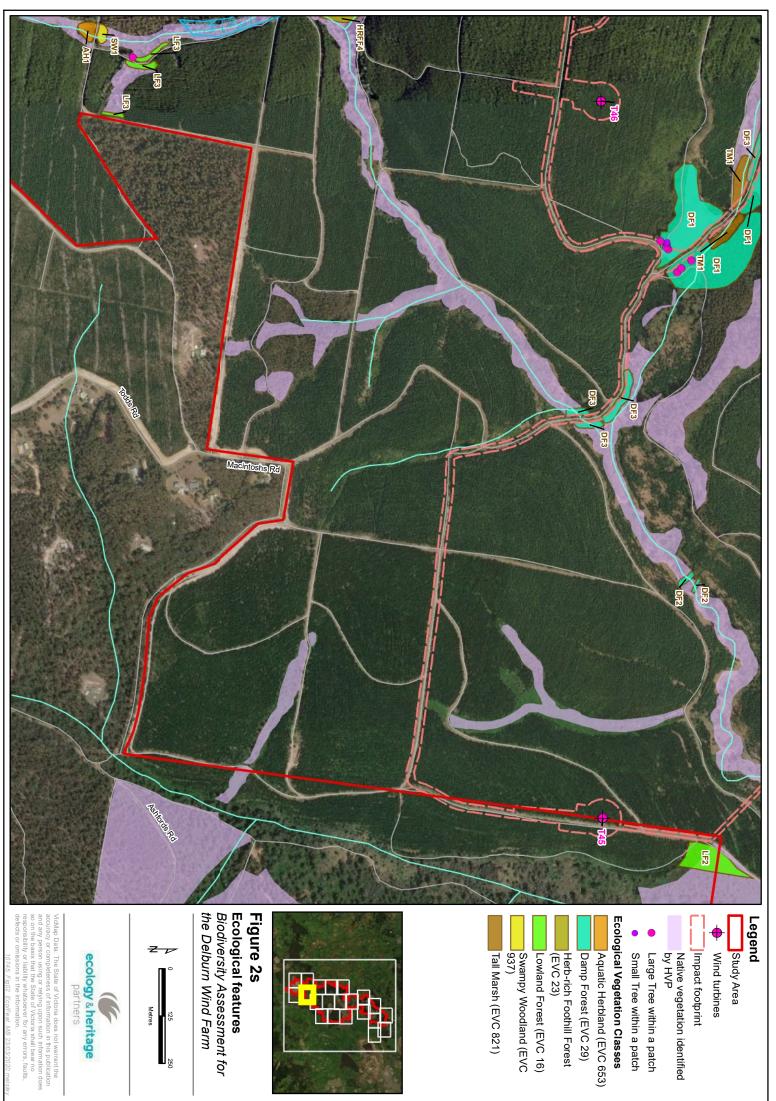


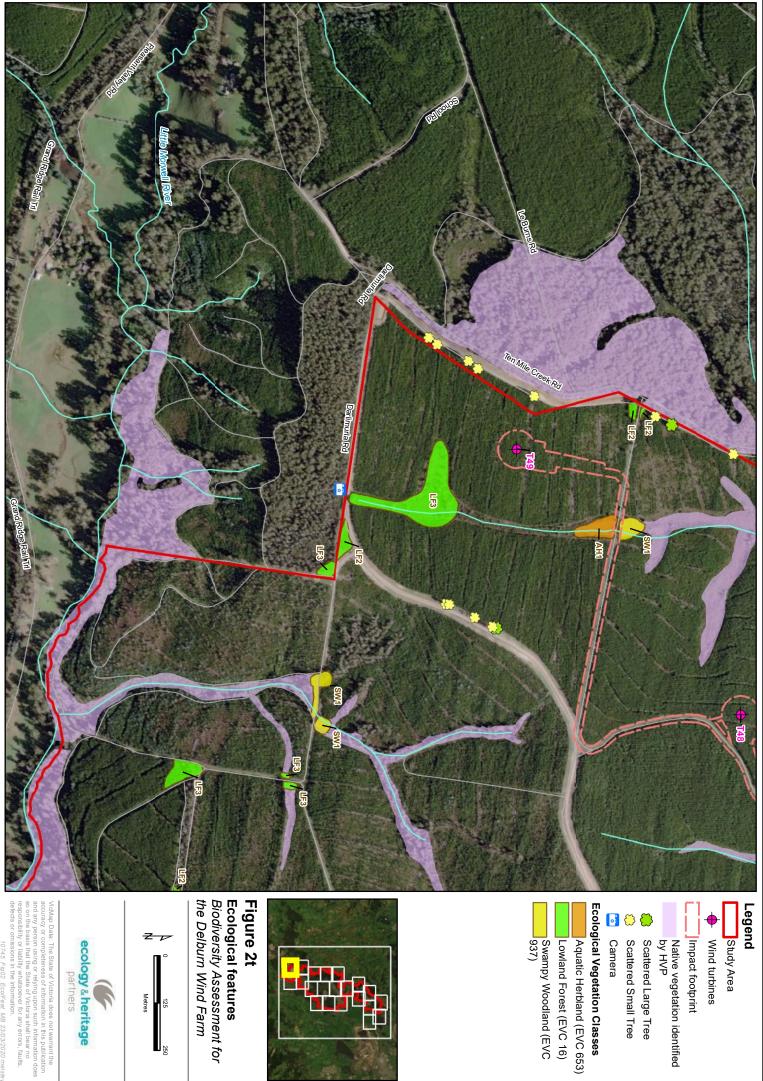
1

Metres 125

1₂₅

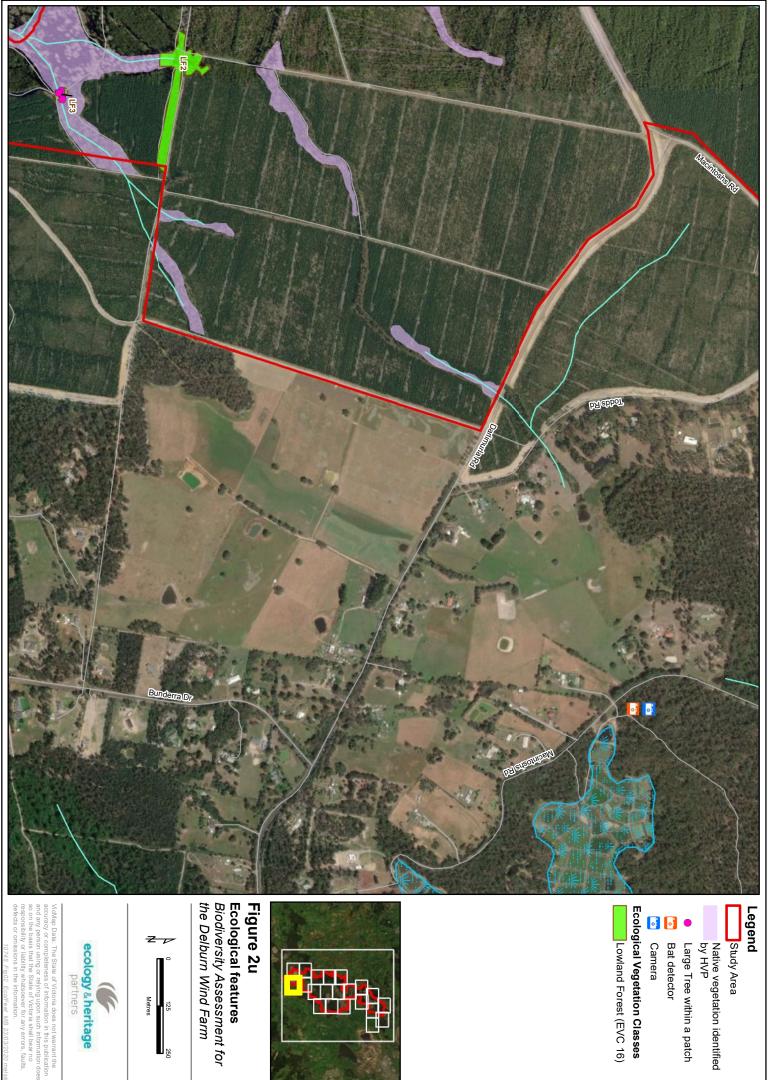






Service Layer Credits: Source: Esri, DigitalGlobe, GeoEye, Earthstar Geographics, CNES/Airbus DS, USDA, USGS, AeroGRID, IGN, and the GIS User Community

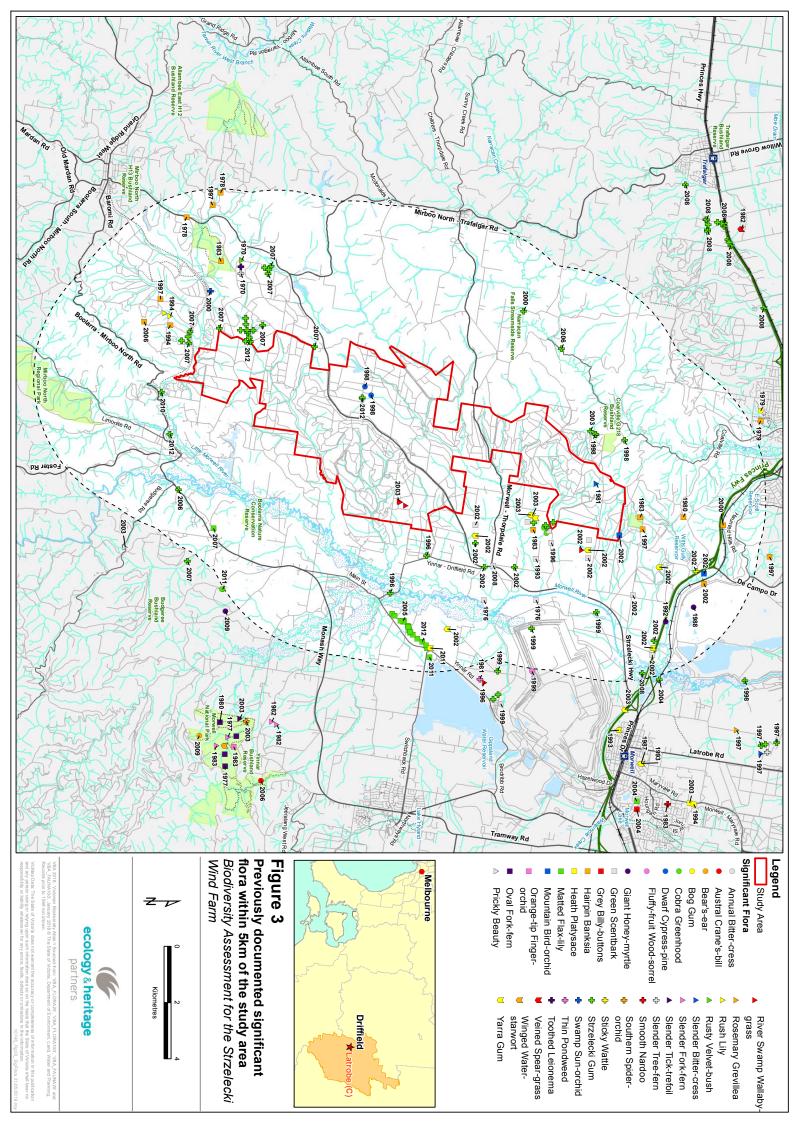
125

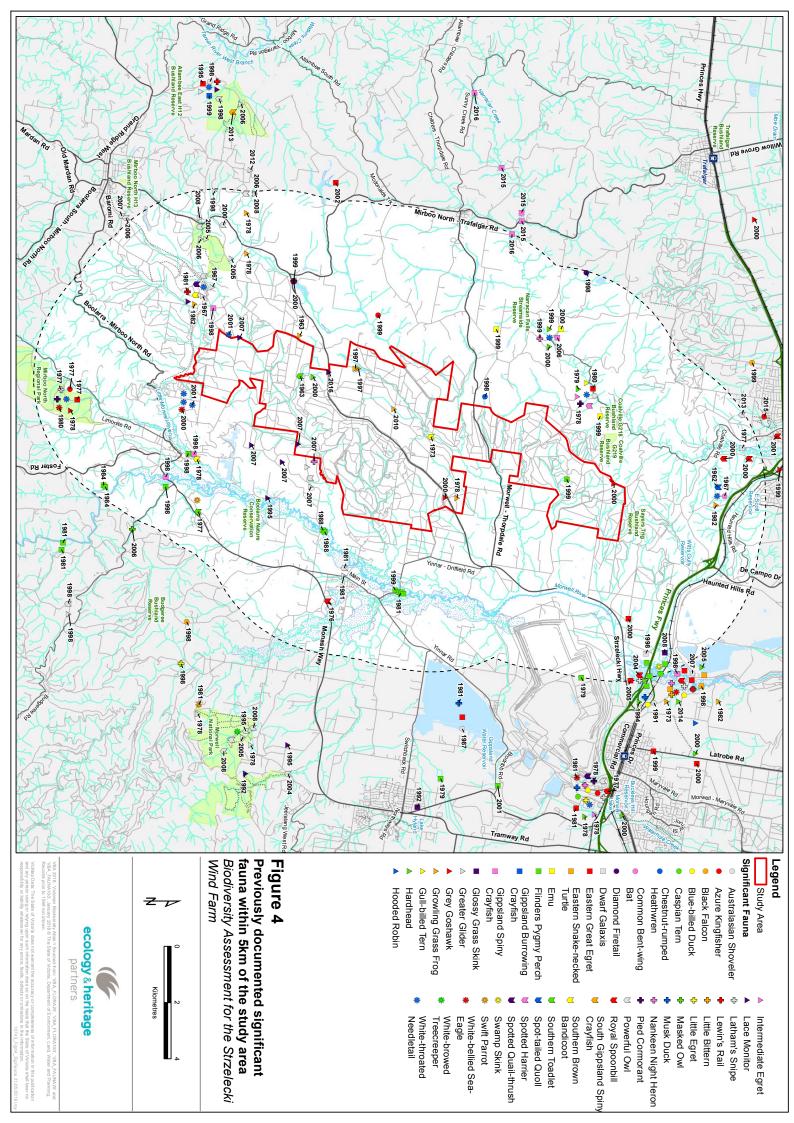


Service Layer Credits: Source: Esri, DigitalGlobe, GeoEye, Earthstar Geographics, CNES/Airbus DS, USDA, USGS, AeroGRID, IGN, and the GIS User Community

or any errors, faults

250





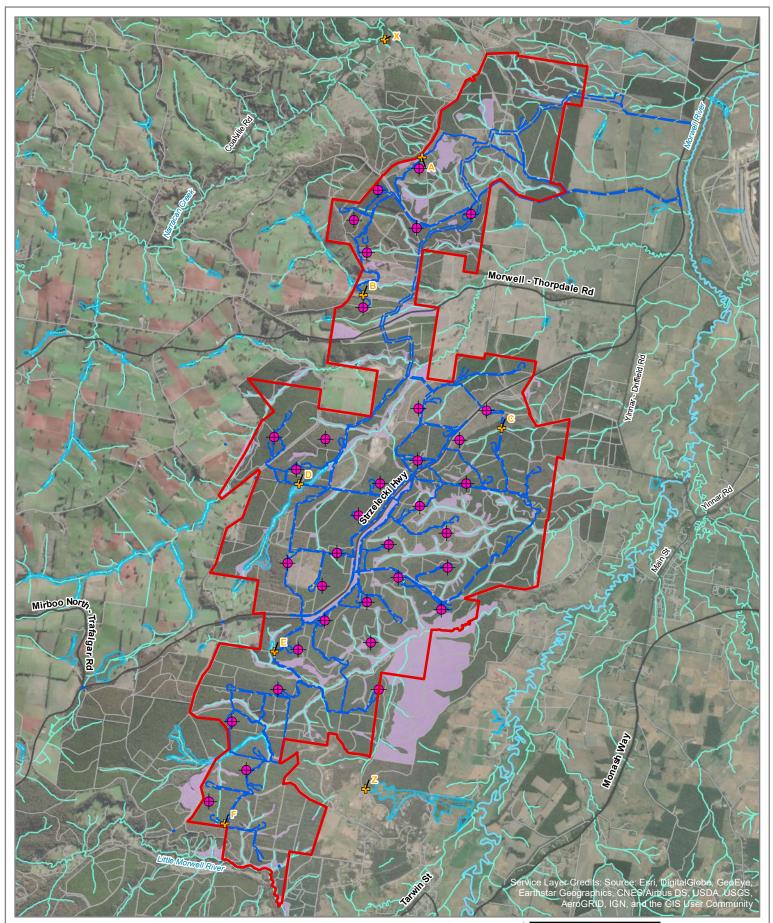


Figure 5 Bird utilisation survey sites Biodiversity Assessment for the Delburn Wind Farm

ecology & heritage partners

Legend

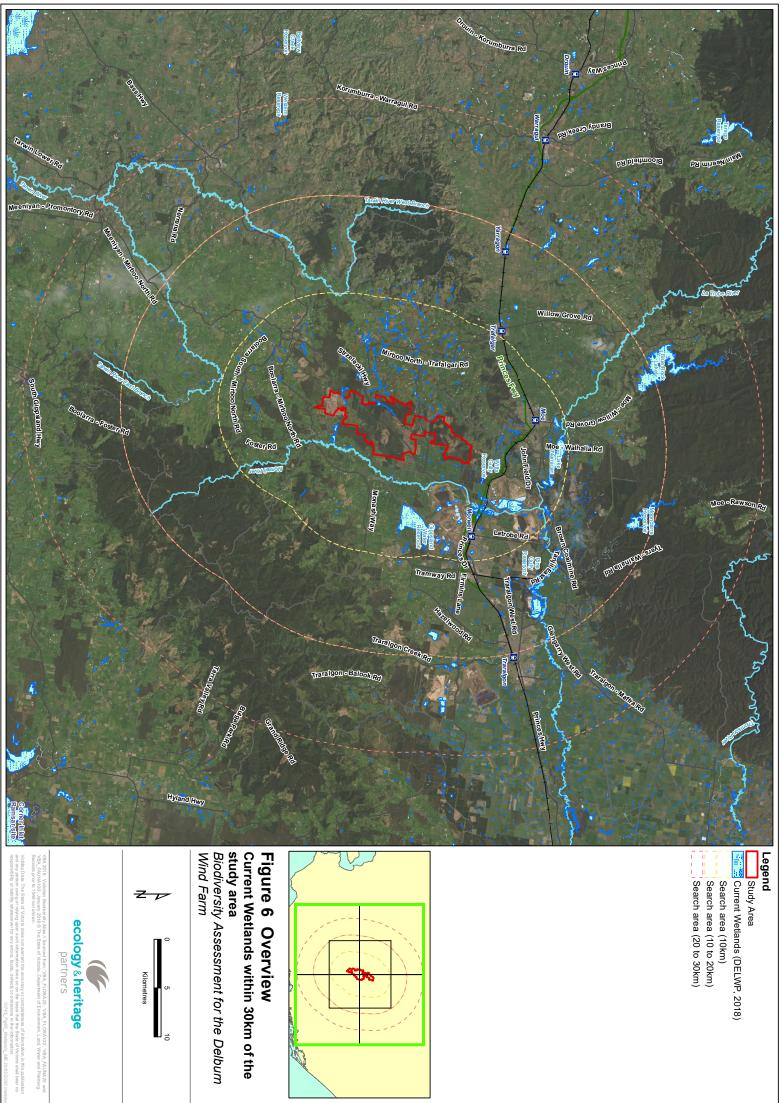
÷

	Study Area
+	Wind turbines
	Impact footprint
1112 	Current Wetlands
	Native vegetation identified by HVP

Bird utilisation survey sites

Melbourne Driffield

VicMap Data: The State of Victoria does not warrant the accuracy or completeness of information in this publication and any person using or relying upon such information does so on the basis that the State of Victoria shall bear no responsibility or liability whatsoever for any errors, faults, defects or omissions in the information.





APPENDICES

Biodiversity Assessment for the proposed Delburn Wind Farm, Gippsland, Victoria



APPENDIX 1

Appendix 1.1 – Rare or Threatened Categories for Listed Victorian Taxa

Table A1.1. Rare or Threatened categories for listed Victorian taxa.

Rare or Threatened Categories

Conservation Status in Australia (Based on the EPBC Act 1999)

EX - Extinct: Extinct is when there is no reasonable doubt that the last individual of the species has died.

CR - Critically Endangered: A species is critically endangered when it is facing an extremely high risk of extinction in the wild in the immediate future.

EN - Endangered: A species is endangered when it is not critically endangered but is facing a very high risk of extinction in the wild in the near future.

VU - Vulnerable: A species is vulnerable when it is not critically endangered or endangered but is facing a high risk of extinction in the wild in the medium-term future.

R* - Rare: A species is rare but overall is not currently considered critically endangered, endangered or vulnerable.

K* - Poorly Known: A species is suspected, but not definitely known, to belong to any of the categories extinct, critically endangered, endangered, vulnerable or rare.

Conservation Status in Victoria (Based on DSE 2009, DSE 2013a or DEPI 2014)

x - Presumed Extinct in Victoria: not recorded from Victoria during the past 50 years despite field searches specifically for the plant, or, alternatively, intensive field searches (since 1950) at all previously known sites have failed to record the plant.

e - Endangered in Victoria: at risk of disappearing from the wild state if present land use and other causal factors continue to operate.

v - Vulnerable in Victoria: not presently endangered but likely to become so soon due to continued depletion; occurring mainly on sites likely to experience changes in land-use which would threaten the survival of the plant in the wild; or, taxa whose total population is so small that the likelihood of recovery from disturbance, including localised natural events such as drought, fire or landslip, is doubtful.

r - Rare in Victoria: rare but not considered otherwise threatened - there are relatively few known populations or the taxon is restricted to a relatively small area.

k - Poorly Known in Victoria: poorly known and suspected, but not definitely known, to belong to one of the above categories (x, e, v or r) within Victoria. At present, accurate distribution information is inadequate.



Appendix 1.2 – Defining Ecological Significance

Table A1.2. Criteria for defining Ecological Significance ratings for significant flora, fauna and communities.

National Significance

Flora:

National conservation status is based on the EPBC Act list of taxa considered threatened in Australia (i.e. extinct, critically endangered, endangered, vulnerable).

Fauna:

National conservation status is based on the EPBC Act list of taxa considered threatened in Australia (i.e. Extinct, Critically Endangered, Endangered, Vulnerable).

Fauna listed as Extinct, Critically Endangered, Endangered, Vulnerable, or Rare under National Action Plans for terrestrial taxon prepared for DoE: mammals (Woinarski *et al.* 2014), bats (Duncan *et al.* 1999), birds (Garnett *et al.* 2011), reptiles (Cogger *et al.* 1993), amphibians (Tyler 1997) and butterflies (Sands and New 2002).

Communities:

Vegetation communities considered critically endangered, endangered or vulnerable under the EPBC Act and considering vegetation condition.

State Significance

Flora:

Threatened taxa listed under the provisions of the FFG Act.

Flora listed in the State Government's Advisory List of Rare or Threatened Plants in Victoria (DEPI 2014).

Fauna:

Threatened taxon listed under Schedule 2 of the FFG Act.

Fauna listed as Extinct, Critically Endangered, Endangered and Vulnerable on the State Government's Advisory List of Threatened Vertebrate Fauna in Victoria (DSE 2013).

Listed as Lower Risk (Near Threatened, Conservation Dependent or Least concern) or Data Deficient under National Action Plans for terrestrial species prepared for the DoE: mammals (Woinarski *et al.* 2014), bats (Duncan *et al.* 1999), birds (Garnett *et al.* 2011), reptiles (Cogger *et al.* 1993), amphibians (Tyler 1997) and butterflies (Sands and New 2002).

Communities:

Ecological communities listed as threatened under the FFG Act (DELWP 2017h).

EVC listed as threatened (i.e. endangered, vulnerable) or rare in a Native Vegetation Plan for a particular bioregion and considering vegetation condition.

Regional Significance

Fauna:

Fauna with a disjunct distribution, or a small number of documented recorded or naturally rare in the particular Bioregion in which the study area is located.

A particular taxon that is has an unusual ecological or biogeographical occurrence or listed as Lower Risk – Near Threatened, Data Deficient or Insufficiently Known on the State Government's Advisory List of Threatened Vertebrate Fauna in Victoria (DSE 2009).

Communities:

EVC listed as depleted or least concern in a Native Vegetation Plan for a particular bioregion) and considering vegetation condition.

EVC considered rare by the author for a particular bioregion.

Local Significance

Local significance is defined as flora, fauna and ecological communities indigenous to a particular area, which are not considered rare or threatened on a national, state or regional level.





Appendix 1.3 – Vegetation Condition and Habitat Quality

Table A1.4.1 Defining Vegetation Condition ratings.

Criteria for defining Vegetation Condition

High Quality:

Vegetation dominated by a diversity of indigenous species, with defined structures (where appropriate), such as canopy layer, shrub layer, and ground cover, with little or few introduced species present.

Moderate Quality:

Vegetation dominated by a diversity of indigenous species, but is lacking some structures, such as canopy layer, shrub layer or ground cover, and/or there is a greater level of introduced flora species present.

Low Quality:

Vegetation dominated by introduced species, but supports low levels of indigenous species present, in the canopy, shrub layer or ground cover.

Table A1.4.2 Defining Habitat Quality.

Criteria for defining Habitat Quality

High Quality:

- High degree of intactness (i.e. floristically and structurally diverse), containing several important habitat features such as ground debris (logs, rocks, vegetation), mature hollow-bearing trees, and a dense understorey component.
- High species richness and diversity (i.e. represented by a large number of species from a range of fauna groups).
- High level of foraging and breeding activity, with the site regularly used by native fauna for refuge and cover.
- Habitat that has experienced, or is experiencing low levels of disturbance and/or threatening processes (i.e. weed invasion, introduced animals, soil erosion, salinity).
- High contribution to a wildlife corridor, and/or connected to a larger area(s) of high quality habitat.
- Provides known, or likely habitat for one or more rare or threatened species listed under the EPBC Act, FFG Act, or species considered rare or threatened according to DSE 2009, 2013a; DEPI 2014.

Moderate Quality:

- Moderate degree of intactness, containing one or more important habitat features such as ground debris (logs, rocks, vegetation), mature hollow-bearing trees, and a dense understorey component.
- Moderate species richness and diversity represented by a moderate number of species from a range of fauna groups.
- Moderate levels of foraging and breeding activity, with the site used by native fauna for refuge and cover.
- Habitat that has experienced, or is experiencing moderate levels of disturbance and/or threatening processes.
- Moderate contribution to a wildlife corridor, or is connected to area(s) of moderate quality habitat.
- Provides potential habitat for a small number of threatened species listed under the EPBC Act, FFG Act, or species considered rare or threatened according to DSE 2009, 2013a; DEPI 2014.

Low Quality:

- Low degree of intactness, containing few important habitat features such as ground debris (logs, rocks, vegetation), mature hollow-bearing trees, and a dense understorey component.
- Low species richness and diversity (i.e. represented by a small number of species from a range of fauna groups).
- Low levels of foraging and breeding activity, with the site used by native fauna for refuge and cover.
- Habitat that has experienced, or is experiencing high levels of disturbance and/or threatening processes.
- Unlikely to form part of a wildlife corridor, and is not connected to another area(s) of habitat.
- Unlikely to provide habitat for rare or threatened species listed under the EPBC Act, FFG Act, or considered rare or threatened according to DSE 2009, 2013a; DEPI 2014.



APPENDIX 2 - FLORA

Appendix 2.1 – Flora Species

 Table A1.2.
 Flora recorded within the study area.

Legend:

CR/EN/VU Listed as Critically Endangered/Endangered/Vulnerable under the EPBC Act

I Protected under the FFG Act (DELWP 2019b)

L Listed under the FFG Act (DELWP 2018a)

v/r Listed as vulnerable (v) and rare (r) in Victoria under the Advisory List of Rare or Threatened Plants in Victoria (DEPI 2014)

* Listed as a noxious weed under the CaLP Act

w Weed of National Significance

Planted Victorian and non-Victorian species

Scientific Name	Common Name	Comments
Acacia dealbata	Silver Wattle	-
Acacia implexa	Lightwood	-
Acacia mearnsii	Black Wattle	I
Acacia melanoxylon	Blackwood	-
Acacia mucronata subsp. longifolia	Narrow-leaf Wattle	I
Acacia verticillata	Prickly Moses	I
Acrotriche serrulata	Honey-pots	I
Austrostipa spp.	Spear Grass	-
Banksia spinulosa var. cunninghamii	Hairpin Banksia	-
Bedfordia arborescens	Blanket Leaf	I
Carex appressa	Tall Sedge	-
Cassinia aculeata	Common Cassinia	I
Clematis spp.	Clematis	-
Coprosma quadrifida	Prickly Currant-bush	-
Cyathea australis	Rough Tree-fern	I
Cyperus spp.	Flat Sedge	-
Dianella tasmanica	Tasman Flax-lily	-
Dichondra repens	Kidney-weed	-
Drosera auriculata	Tall Sundew	-
Epacris impressa	Common Heath	I
Eucalyptus angophoroides	Apple Box	-
Eucalyptus cypellocarpa	Mountain Grey-gum	-
Eucalyptus dives	Broad-leaf Peppermint	-
Eucalyptus goniocalyx s.l.	Bundy	-
Eucalyptus obliqua	Messmate Stringybark	-
Eucalyptus ovata	Swamp Gum	-
Eucalyptus radiata	Narrow-leaf Peppermint	-

Biodiversity Assessment for the proposed Delburn Wind Farm, Gippsland, Victoria



Scientific Name	Common Name	Comments
Eucalyptus rubida	Candlebark	-
Eucalyptus strzeleckii	Strzelecki Gum	VU, L, v
Eucalyptus viminalis	Manna Gum	-
Eucalyptus yarraensis	Yarra Gum	r
Exocarpos cupressiformis	Cherry Ballart	-
Gahnia radula	Thatch Saw-sedge	-
<i>Geranium</i> spp.	Crane's Bill	-
Gonocarpus tetragynus	Common Raspwort	-
Goodenia spp.	Goodenia	-
Hydrocotyle sibthorpioides	Shining Pennywort	-
Kunzea ericoides spp. agg.	Burgan	-
Lachnagrostis palustris	Marsh Blown-grass	-
Lepidosperma laterale	Variable Sword-sedge	-
Leptospermum continentale	Prickly Tea-tree	-
Lomandra filiformis	Wattle Mat-rush	-
Phragmites australis	Common Reed	-
Poa spp.	Tussock Grass	-
Pomaderris aspera	Hazel Pomaderris	-
Prostanthera lasianthos	Victorian Christmas-bush	l
Pteridium esculentum	Austral Bracken	-
Rubus parvifolius	Small-leaf Bramble	-
Senecio quadridentatus	Cotton Fireweed	l
Senecio spp.	Groundsel	I
Tetrarrhena juncea	Forest Wire-grass	-
	Introduced Species	
Arctotheca calendula	Capeweed	-
Cirsium vulgare	Spear Thistle	*
Cynodon dactylon	Couch	-
Dactylis glomerate	Cocksfoot	-
Lycium ferocissimum	African Box-thorn	*W
Oxalis pes-caprae	Soursob	*
Oxalis purpurea	Large-flower Wood-sorrel	-
Paspalum spp.	Paspalum	-
Pinus radiata	Radiata Pine	#
Plantago lanceolata	Plantain	-
Rubus fruticosus spp. agg.	Blackberry	*W
Sporobolus spp.	Rat-tail Grass	-
Trifolium repens var. repens	White Clover	-
Vinca major	Blue Periwinkle	-



Appendix 2.2 – Habitat Hectare Assessment

Table A1.4. Flora recorded within the study area.

Habitat Score	Habitat P	Landscap				Condition	Patch					EVC Cons	EVC Number	EVC / Tree	Bioregion	Vegetation Zone
Score	Habitat Points /100	Landscape Value /25	Subtotal =	Treeless EVC Multiplier	Logs /5	n Organic Matter /5	Recruitment /10	Lack of Weeds /15	Under storey /25	Canopy Cover /5	Large Old Trees /10	EVC Conservation Status	ıber	ō	ן	on Zone
0.22	22	10	12.00	1.00	0	2	ω	2	თ	0	0	Vи	16	F	SR	臣
0.29	29	10	19.00	1.00	0	თ	0	6	თ	ω	0	Vu	16	F	SR	LF2
0.49	49	10	39.00	1.00	0	ы	ω	11	15	თ	0	Ч	16	Ŧ	SR	LF3
0.35	35	10	25.00	1.00	0	თ	0	6	თ	ω	6	Vи	16	F	SR	LF4
0.49	49	10	39.00	1.00	0	თ	ω	11	15	თ	0	Ēn	23	HrFF	SR	HrFF1
0.59	59	10	49.00	1.00	2	თ	10	9	15	ഗ	ω	Ēn	23	HrFF	SR	HrFF ₂
0.56	56	10	46.00	1.00	ω	თ	10	15	11	2	0	Ēn	23	HrFF	SR	HrFF3
0.47	47	10	37.00	1.00	0	თ	ц	10	6	თ	10	Ēn	23	HrFF	SR	HrFF4
0.64	64	10	54.00	1.00	ഗ	ഗ	ഗ	9	15	თ	10	Ēn	29	₽F	SR	DF1
0.39	39	10	29.00	1.00	0	ω	0	6	თ	თ	10	Ēn	29	DF	SR	DF2
0.43	43	10	33.00	1.00	2	ω	ω	15	7	ω	0	Ēn	29	₽F	SR	DF3
0.50	50	10	40.00	1.00	0	თ	თ	9	15	4	2	Ēn	29	₽F	SR	DF4
0.35	35	10	25.00	1.00	0	თ	0	0	თ	7	œ	Ēn	29	DF	SR	DF5
0.24	24	10	13.80	1.15	0	ω	0	4	თ	0	0	Ēn	53	SS	SR	15S
0.21	21	10	10.88	1.36	0	ω	0	0	თ	0	0	Ēn	863	ΤM	SR	TM1
0.49	49	10	39.00	1.00	ഗ	ω	ω	7	15	ω	ω	Ē'n	937	WS	SR	τMS
0.55	55	10	44.88	1.36	0	ო	0	15	13	0	0	Ē	653	AH	SR	AH1



Appendix 2.3 – Scattered Trees and Large Trees in Patches

Table A1.3. Scattered trees,	, large trees in patches and Strzeled	cki Gums recorded within	or adjacent to the impact area.

Tree ID	Species Name	Common name	DBH	Size Class
1	Eucalyptus cypellocarpa	Mountain Grey-gum	150	Large Tree within a patch
2	Eucalyptus cypellocarpa	Mountain Grey-gum	125	Large Tree within a patch
3	Eucalyptus cypellocarpa	Mountain Grey-gum	170	Large Tree within a patch
4	Eucalyptus obliqua	Messmate	100	Large Tree within a patch
5	Eucalyptus obliqua	Messmate	71	Large Tree within a patch
6	Eucalyptus obliqua	Messmate	80	Large Tree within a patch
7	Eucalyptus obliqua	Messmate	75	Large Tree within a patch
8	Eucalyptus obliqua	Messmate	104	Large Tree within a patch
9	Eucalyptus obliqua	Messmate	87	Large Tree within a patch
10	Eucalyptus obliqua	Messmate	79	Large Tree within a patch
11	Eucalyptus obliqua	Messmate	112	Large Tree within a patch
12	Eucalyptus obliqua	Messmate	80	Large Tree within a patch
13	Eucalyptus cypellocarpa	Mountain Grey-gum	140	Large Tree within a patch
14	Eucalyptus cypellocarpa	Mountain Grey-gum	100	Large Tree within a patch
15	Eucalyptus cypellocarpa	Mountain Grey-gum	120	Large Tree within a patch
16	Eucalyptus obliqua	Messmate	114	Large Tree within a patch
17	Eucalyptus cypellocarpa	Mountain Grey-gum	130	Large Tree within a patch
18	Stag	-	150	Large Tree within a patch
19	Eucalyptus obliqua	Messmate	90	Large Tree within a patch
20	Eucalyptus obliqua	Messmate	90	Large Tree within a patch
21	Eucalyptus obliqua	Messmate	100	Large Tree within a patch
22	Eucalyptus obliqua	Messmate	110	Large Tree within a patch
23	Eucalyptus obliqua	Messmate	150	Large Tree within a patch
24	Eucalyptus cypellocarpa	Mountain Grey-gum	150	Large Tree within a patch
25	Eucalyptus obliqua	Messmate	110	Large Tree within a patch
26	Eucalyptus cypellocarpa	Mountain Grey-gum	95	Large Tree within a patch
27	Eucalyptus obliqua	Messmate	101	Large Tree within a patch
28	Eucalyptus cypellocarpa	Mountain Grey-gum	90	Large Tree within a patch
29	Eucalyptus obliqua	Messmate	90	Large Tree within a patch
30	Eucalyptus cypellocarpa	Mountain Grey-gum	150	Large Tree within a patch
31	Eucalyptus obliqua	Messmate	90	Large Tree within a patch
32	Eucalyptus obliqua	Messmate	90	Large Tree within a patch
33	Eucalyptus cypellocarpa	Mountain Grey-gum	110	Large Tree within a patch
34	Eucalyptus cypellocarpa	Mountain Grey-gum	100	Large Tree within a patch
35	Eucalyptus cypellocarpa	Mountain Grey-gum	95	Large Tree within a patch
36	Eucalyptus obliqua	Messmate	75	Large Tree within a patch
37	Eucalyptus obliqua	Messmate	70	Large Tree within a patch
38	Stag	-	95	Large Tree within a patch
39	Eucalyptus obliqua	Messmate	80	Large Tree within a patch
40	Eucalyptus obliqua	Messmate	100	Large Tree within a patch



Tree ID	Species Name	Common name	DBH	Size Class
41	Eucalyptus obliqua	Messmate	80	Large Tree within a patch
42	Eucalyptus obliqua	Messmate	75	Large Tree within a patch
43	Eucalyptus radiata	Narrow-leaf Peppermint	100	Large Tree within a patch
44	Eucalyptus obliqua	Messmate	110	Large Tree within a patch
45	Eucalyptus yarriensis	Yarra Gum	70	Large Tree within a patch
46	Eucalyptus angophoroides	Apple Box	75	Large Tree within a patch
47	Eucalyptus cypellocarpa	Mountain Grey-gum	85	Large Tree within a patch
48	Eucalyptus obliqua	Messmate	70	Large Tree within a patch
49	Eucalyptus obliqua	Messmate	75	Large Tree within a patch
50	Eucalyptus obliqua	Messmate	75	Large Tree within a patch
51	Eucalyptus obliqua	Messmate	80	Large Tree within a patch
52	Eucalyptus obliqua	Messmate	70	Large Tree within a patch
53	Eucalyptus obliqua	Messmate	85	Large Tree within a patch
54	Eucalyptus obliqua	Messmate	90	Large Tree within a patch
55	Eucalyptus obliqua	Messmate	70	Large Tree within a patch
56	Eucalyptus obliqua	Messmate	110	Large Tree within a patch
57	Eucalyptus obliqua	Messmate	90	Large Tree within a patch
58	Eucalyptus cypellocarpa	Mountain Grey-gum	140	Large Tree within a patch
59	Eucalyptus cypellocarpa	Mountain Grey-gum	140	Large Tree within a patch
60	Eucalyptus cypellocarpa	Mountain Grey-gum	80	Large Tree within a patch
61	Eucalyptus cypellocarpa	Mountain Grey-gum	75	Large Tree within a patch
62	Eucalyptus cypellocarpa	Mountain Grey-gum	140	Large Tree within a patch
63	Eucalyptus obliqua	Messmate	100	Large Tree within a patch
64	Eucalyptus obliqua	Messmate	90	Large Tree within a patch
65	Eucalyptus obliqua	Messmate	80	Large Tree within a patch
66	Eucalyptus obliqua	Messmate	120	Large Tree within a patch
67	Eucalyptus cypellocarpa	Mountain Grey-gum	110	Large Tree within a patch
68	Eucalyptus cypellocarpa	Mountain Grey-gum	90	Large Tree within a patch
69	Eucalyptus obliqua	Messmate	80	Large Tree within a patch
70	Eucalyptus obliqua	Messmate	90	Large Tree within a patch
71	Eucalyptus cypellocarpa	Mountain Grey-gum	120	Large Tree within a patch
72	Eucalyptus obliqua	Messmate	85	Large Tree within a patch
73	Eucalyptus obliqua	Messmate	80	Large Tree within a patch
74	Eucalyptus obliqua	Messmate	90	Large Tree within a patch
75	Eucalyptus obliqua	Messmate	90	Large Tree within a patch
76	Eucalyptus obliqua	Messmate	85	Large Tree within a patch
77	Eucalyptus obliqua	Messmate	90	Large Tree within a patch
78	Eucalyptus obliqua	Messmate	80	Large Tree within a patch
79	Eucalyptus obliqua	Messmate	90	Large Tree within a patch
80	Eucalyptus obliqua	Messmate	85	Large Tree within a patch
81	Eucalyptus obliqua	Messmate	95	Large Tree within a patch
82	Eucalyptus obliqua	Messmate	80	Large Tree within a patch
	Eucalyptus obliqua		80	Large Tree within a patch
83 84	Eucalyptus obliqua	Messmate Messmate	85	Large Tree within a patch



Tree ID	Species Name		Common name	DBH	Size Class
85	Eucalyptus obliqua		Messmate	80	Large Tree within a patch
86	Eucalyptus obliqua		Messmate	70	Large Tree within a patch
87	Eucalyptus cypellocarpa		Mountain Grey-gum	90	Large Tree within a patch
88	Eucalyptus cypellocarpa		Mountain Grey-gum	90	Large Tree within a patch
89	Eucalyptus cypellocarpa		Mountain Grey-gum	120	Large Tree within a patch
90	Eucalyptus obliqua		Messmate	80	Large Tree within a patch
91	Eucalyptus cypellocarpa		Mountain Grey-gum	85	Large Tree within a patch
92	Eucalyptus obliqua		Messmate	90	Large Tree within a patch
93	Eucalyptus obliqua		Messmate	70	Large Tree within a patch
94	Eucalyptus obliqua		Messmate	75	Large Tree within a patch
95	Eucalyptus cypellocarpa		Mountain Grey-gum	180	Large Tree within a patch
96	Eucalyptus cypellocarpa		Mountain Grey-gum	140	Large Tree within a patch
97	Eucalyptus obliqua		Messmate	70	Large Tree within a patch
98	Eucalyptus cypellocarpa		Mountain Grey-gum	85	Large Tree within a patch
99	Eucalyptus obliqua		Messmate	80	Large Tree within a patch
100	Eucalyptus obliqua		Messmate	80	Large Tree within a patch
101	Eucalyptus obliqua		Messmate	70	Large Tree within a patch
102	Eucalyptus obliqua		Messmate	75	Large Tree within a patch
103	Eucalyptus obliqua		Messmate	70	Large Tree within a patch
104	Eucalyptus obliqua		Messmate	75	Large Tree within a patch
105	Eucalyptus obliqua		Messmate	80	Large Tree within a patch
106	Eucalyptus cypellocarpa		Mountain Grey-gum	150	Large Tree within a patch
107	Eucalyptus cypellocarpa		Mountain Grey-gum	90	Large Tree within a patch
108	Eucalyptus obliqua		Messmate	70	Large Tree within a patch
109	Eucalyptus obliqua		Messmate	70	Large Tree within a patch
110	Eucalyptus obliqua		Messmate	70	Large Tree within a patch
111	Eucalyptus obliqua		Messmate	70	Large Tree within a patch
112	Eucalyptus viminalis pryoriana	subsp.	Manna Gum	75	Large Tree within a patch
113	Eucalyptus viminalis pryoriana	subsp.	Manna Gum	135	Large Tree within a patch
114	Eucalyptus viminalis pryoriana	subsp.	Manna Gum	100	Large Tree within a patch
115	Eucalyptus viminalis pryoriana	subsp.	Manna Gum	80	Large Tree within a patch
116	Eucalyptus viminalis pryoriana	subsp.	Manna Gum	80	Large Tree within a patch
117	Eucalyptus viminalis pryoriana	subsp.	Manna Gum	80	Large Tree within a patch
118	Eucalyptus viminalis pryoriana	subsp.	Manna Gum	80	Large Tree within a patch
119	Eucalyptus viminalis pryoriana	subsp.	Manna Gum	90	Large Tree within a patch
120	Eucalyptus viminalis pryoriana	subsp.	Manna Gum	75	Large Tree within a patch





Tree ID	Species Name	2	Common name	DBH	Size Class
121	Eucalyptus viminalis pryoriana	subsp.	Manna Gum	75	Large Tree within a patch
122	Eucalyptus radiata		Narrow-leaf Peppermint	80	Large Tree within a patch
123	Eucalyptus viminalis pryoriana	subsp.	Manna Gum	75	Large Tree within a patch
124	Eucalyptus cypellocarpa		Mountain Grey-gum	80	Large Tree within a patch
125	Eucalyptus cypellocarpa		Mountain Grey-gum	95	Large Tree within a patch
126	Eucalyptus radiata		Narrow-leaf Peppermint	45	Scattered Small Tree
127	Eucalyptus viminalis pryoriana	subsp.	Manna Gum	83	Scattered Large Tree
128	Eucalyptus viminalis pryoriana	subsp.	Manna Gum	35	Scattered Small Tree
129	Eucalyptus radiata		Narrow-leaf Peppermint	50	Scattered Small Tree
130	Eucalyptus radiata		Narrow-leaf Peppermint	89	Scattered Large Tree
131	Eucalyptus cypellocarpa		Mountain Grey-gum	135	Scattered Large Tree
132	Eucalyptus cypellocarpa		Mountain Grey-gum	135	Scattered Large Tree
133	Eucalyptus obliqua		Messmate	110	Scattered Large Tree
134	Eucalyptus obliqua		Messmate	85	Scattered Large Tree
135	Eucalyptus obliqua		Messmate	189	Scattered Large Tree
136	Stag		-	130	Scattered Large Tree
137	Eucalyptus cypellocarpa		Mountain Grey-gum	211	Scattered Large Tree
138	Eucalyptus cypellocarpa		Mountain Grey-gum	90	Scattered Large Tree
139	Eucalyptus obliqua		Messmate	30	Scattered Small Tree
140	Eucalyptus obliqua		Messmate	70	Scattered Large Tree
141	Eucalyptus viminalis pryoriana	subsp.	Manna Gum	91	Scattered Large Tree
142	Eucalyptus viminalis pryoriana	subsp.	Manna Gum	65	Scattered Small Tree
143	Eucalyptus radiata		Narrow-leaf Peppermint	90	Scattered Large Tree
144	<i>Eucalyptus</i> sp.		-	80	Scattered Large Tree
145	<i>Eucalyptus</i> sp.		-	45	Scattered Small Tree
146	<i>Eucalyptus</i> sp.		-	75	Scattered Large Tree
147	<i>Eucalyptus</i> sp.		-	76	Scattered Large Tree
148	Eucalyptus viminalis pryoriana	subsp.	Manna Gum	70	Scattered Large Tree
149	Eucalyptus viminalis pryoriana	subsp.	Manna Gum	60	Scattered Small Tree
150	Eucalyptus cypellocarpa		Mountain Grey-gum	90	Scattered Large Tree
151	Eucalyptus obliqua		Messmate	60	Scattered Small Tree
152	Eucalyptus obliqua		Messmate	60	Scattered Small Tree
153	Eucalyptus obliqua		Messmate	60	Scattered Small Tree
154	Eucalyptus viminalis pryoriana	subsp.	Manna Gum	90	Scattered Large Tree
155	Eucalyptus viminalis pryoriana	subsp.	Manna Gum	75	Scattered Large Tree
156	Eucalyptus obliqua		Messmate	50	Scattered Small Tree



Tree ID	Species Name	Common name	DBH	Size Class
157	Eucalyptus obliqua	Messmate	70	Large Tree within a patch
158	Eucalyptus cypellocarpa	Mountain Grey-gum	65	Scattered Small Tree
159	Eucalyptus obliqua	Messmate	70	Scattered Large Tree
160	Eucalyptus sp.	-	60	Scattered Small Tree
161	Eucalyptus radiata	Narrow-leaf Peppermint	75	Scattered Large Tree
162	Eucalyptus obliqua	Messmate	60	Scattered Small Tree
163	Eucalyptus obliqua	Messmate	50	Scattered Small Tree
164	Eucalyptus radiata	Narrow-leaf Peppermint	80	Scattered Large Tree
165	Eucalyptus radiata	Narrow-leaf Peppermint	65	Scattered Small Tree
166	Eucalyptus cypellocarpa	Mountain Grey-gum	0	Scattered Small Tree
167	Eucalyptus cypellocarpa	Mountain Grey-gum	0	Scattered Small Tree
168	Eucalyptus radiata	Narrow-leaf Peppermint	0	Scattered Small Tree
169	Eucalyptus radiata	Narrow-leaf Peppermint	60	Scattered Small Tree
170	Eucalyptus cypellocarpa	Mountain Grey-gum	60	Scattered Small Tree
171	Eucalyptus cypellocarpa	Mountain Grey-gum	90	Scattered Large Tree
172	Eucalyptus cypellocarpa	Mountain Grey-gum	90	Large Tree within a patch
173	Eucalyptus obliqua	Messmate	0	Large Tree within a patch
174	Eucalyptus obliqua	Messmate	0	Large Tree within a patch
175	Eucalyptus cypellocarpa	Mountain Grey-gum	100	Large Tree within a patch
176	Eucalyptus cypellocarpa	Mountain Grey-gum	115	Large Tree within a patch
177	Eucalyptus obliqua	Messmate	163	Large Tree within a patch
178	Eucalyptus obliqua	Messmate	128	Large Tree within a patch
179	Eucalyptus obliqua	Messmate	120	Large Tree within a patch
180	Eucalyptus cypellocarpa	Mountain Grey-gum	130	Large Tree within a patch
181	Eucalyptus obliqua	Messmate	95	Large Tree within a patch
182	Eucalyptus obliqua	Messmate	91	Large Tree within a patch
183	Eucalyptus cypellocarpa	Mountain Grey-gum	200	Large Tree within a patch
184	Eucalyptus cypellocarpa	Mountain Grey-gum	117	Large Tree within a patch
185	Eucalyptus obliqua	Messmate	90	Large Tree within a patch
186	Eucalyptus obliqua	Messmate	90	Scattered Large Tree
187	Eucalyptus obliqua	Messmate	110	Large Tree within a patch
188	Eucalyptus obliqua	Messmate	90	Scattered Large Tree
189	Eucalyptus obliqua	Messmate	150	Large Tree within a patch
190	Eucalyptus obliqua	Messmate	110	Large Tree within a patch
191	Eucalyptus obliqua	Messmate	95	Scattered Large Tree
192	Eucalyptus obliqua	Messmate	200	Scattered Large Tree
193	Eucalyptus obliqua	Messmate	90	Scattered Large Tree
194	Eucalyptus obliqua	Messmate	120	Scattered Large Tree
195	Eucalyptus obliqua	Messmate	100	Large Tree within a patch
196	Eucalyptus cypellocarpa	Mountain Grey-gum	110	Large Tree within a patch
197	Eucalyptus cypellocarpa	Mountain Grey-gum	110	Large Tree within a patch
198	Eucalyptus cypellocarpa	Mountain Grey-gum	130	Large Tree within a patch
199	Eucalyptus cypellocarpa	Mountain Grey-gum	180	Scattered Large Tree
200	Eucalyptus cypellocarpa	Mountain Grey-gum	100	Scattered Large Tree



Tree ID	Species Name	Common name	DBH	Size Class
201	Eucalyptus cypellocarpa	Mountain Grey-gum	110	Scattered Large Tree
202	Eucalyptus cypellocarpa	Mountain Grey-gum	110	Large Tree within a patch
203	Eucalyptus cypellocarpa	Mountain Grey-gum	100	Large Tree within a patch
204	Eucalyptus obliqua	Messmate	95	Large Tree within a patch
205	Eucalyptus cypellocarpa	Mountain Grey-gum	130	Large Tree within a patch
206	Eucalyptus obliqua	Messmate	100	Large Tree within a patch
207	Eucalyptus obliqua	Messmate	110	Large Tree within a patch
208	Eucalyptus obliqua	Messmate	130	Large Tree within a patch
209	Eucalyptus cypellocarpa	Mountain Grey-gum	95	Large Tree within a patch
210	Eucalyptus cypellocarpa	Mountain Grey-gum	110	Large Tree within a patch
211	Eucalyptus cypellocarpa	Mountain Grey-gum	101	Large Tree within a patch
212	Eucalyptus cypellocarpa	Mountain Grey-gum	130	Large Tree within a patch
213	Eucalyptus obliqua	Messmate	114	Large Tree within a patch
214	Eucalyptus obliqua	Messmate	100	Large Tree within a patch
215	Eucalyptus obliqua	Messmate	135	Large Tree within a patch
216	Eucalyptus obliqua	Messmate	130	Large Tree within a patch
217	Eucalyptus cypellocarpa	Mountain Grey-gum	150	Large Tree within a patch
218	Eucalyptus obliqua	Messmate	100	Scattered Large Tree
219	Eucalyptus cypellocarpa	Mountain Grey-gum	110	Scattered Large Tree
220	Eucalyptus obliqua	Messmate	115	Large Tree within a patch
221	Eucalyptus obliqua	Messmate	140	Large Tree within a patch
222	Eucalyptus obliqua	Messmate	130	Large Tree within a patch
223	Eucalyptus obliqua	Messmate	145	Large Tree within a patch
224	Eucalyptus ovata	Swamp Gum	98	Large Tree within a patch
225	Eucalyptus ovata	Swamp Gum	70	Scattered Small Tree
226	Eucalyptus ovata	Swamp Gum	70	Small Tree within a patch
227	Eucalyptus cypellocarpa	Mountain Grey-gum	95	Large Tree within a patch
228	Eucalyptus obliqua	Messmate	95	Large Tree within a patch
229	Eucalyptus obliqua	Messmate	90	Large Tree within a patch
230	Eucalyptus cypellocarpa	Mountain Grey-gum	99	Large Tree within a patch
231	Eucalyptus obliqua	Messmate	110	Large Tree within a patch
232	Eucalyptus obliqua	Messmate	100	Large Tree within a patch
233	Eucalyptus cypellocarpa	Mountain Grey-gum	102	Large Tree within a patch
234	Eucalyptus obliqua	Messmate	90	Large Tree within a patch
235	Eucalyptus obligua	Messmate	150	Large Tree within a patch
236	Eucalyptus cypellocarpa	Mountain Grey-gum	135	Large Tree within a patch
237	Eucalyptus cypellocarpa	Mountain Grey-gum	80	Large Tree within a patch
238	Eucalyptus cypellocarpa	Mountain Grey-gum	120	Large Tree within a patch
239	Eucalyptus obliqua	Messmate	110	Large Tree within a patch
240	Eucalyptus obliqua	Messmate	105	Large Tree within a patch
240	Eucalyptus cypellocarpa	Mountain Grey-gum	130	Scattered Large Tree
241	Eucalyptus cypellocarpa	Mountain Grey-gum	90	Large Tree within a patch
242	Eucalyptus obliqua	Messmate	75	Large Tree within a patch
243	Eucalyptus obliqua	Messmate	80	Large Tree within a patch



Tree ID	Species Name	Common name	DBH	Size Class
245	Eucalyptus cypellocarpa	Mountain Grey-gum	101	Large Tree within a patch
246	Eucalyptus cypellocarpa	Mountain Grey-gum	80	Large Tree within a patch
247	Eucalyptus cypellocarpa	Mountain Grey-gum	90	Large Tree within a patch
248	Eucalyptus cypellocarpa	Mountain Grey-gum	100	Large Tree within a patch
249	Eucalyptus cypellocarpa	Mountain Grey-gum	110	Large Tree within a patch
250	Eucalyptus cypellocarpa	Mountain Grey-gum	105	Large Tree within a patch
251	Eucalyptus cypellocarpa	Mountain Grey-gum	125	Large Tree within a patch
252	Eucalyptus cypellocarpa	Mountain Grey-gum	120	Large Tree within a patch
253	Eucalyptus obliqua	Messmate	95	Large Tree within a patch
254	Eucalyptus cypellocarpa	Mountain Grey-gum	110	Large Tree within a patch
255	Eucalyptus cypellocarpa	Mountain Grey-gum	115	Large Tree within a patch
256	Eucalyptus cypellocarpa	Mountain Grey-gum	135	Large Tree within a patch
257	Eucalyptus cypellocarpa	Mountain Grey-gum	180	Large Tree within a patch
258	Eucalyptus cypellocarpa	Mountain Grey-gum	170	Large Tree within a patch
259	Eucalyptus cypellocarpa	Mountain Grey-gum	70	Large Tree within a patch
260	Eucalyptus cypellocarpa	Mountain Grey-gum	70	Large Tree within a patch
261	Eucalyptus cypellocarpa	Mountain Grey-gum	95	Large Tree within a patch
262	Eucalyptus obliqua	Messmate	110	Large Tree within a patch
263	Eucalyptus obliqua	Messmate	70	Large Tree within a patch
264	Eucalyptus obliqua	Messmate	70	Large Tree within a patch
265	Eucalyptus obliqua	Messmate	70	Large Tree within a patch
266	Eucalyptus obliqua	Messmate	55	Scattered Small Tree
267	Stag	-	86	Large Tree within a patch
268	Eucalyptus cypellocarpa	Mountain Grey-gum	90	Large Tree within a patch
269	Eucalyptus cypellocarpa	Mountain Grey-gum	90	Large Tree within a patch
270	Stag	-	95	Large Tree within a patch
271	Eucalyptus cypellocarpa	Mountain Grey-gum	100	Large Tree within a patch
272	Eucalyptus cypellocarpa	Mountain Grey-gum	100	Large Tree within a patch
273	Stag	-	106	Large Tree within a patch
274	Stag		106	Scattered Large Tree
275	Eucalyptus cypellocarpa	Mountain Grey-gum	75	Large Tree within a patch
276	Eucalyptus cypellocarpa	Mountain Grey-gum	95	Large Tree within a patch
277	Stag	-	95	Large Tree within a patch
278	Stag		95	Large Tree within a patch
279	Stag	_	95	Large Tree within a patch
280	Stag		80	Large Tree within a patch
281	Stag		80	Scattered Large Tree
282	Eucalyptus cypellocarpa	Mountain Grey-gum	85	Large Tree within a patch
283	Eucalyptus obliqua	Messmate	80	Large Tree within a patch
284	Eucalyptus obliqua	Messmate	75	Large Tree within a patch
285	Eucalyptus obliqua	Messmate	73	Large Tree within a patch
285	Eucalyptus obliqua	Messmate	98	Large Tree within a patch
280	Eucalyptus obliqua	Messmate	98	Scattered Large Tree
201		Messmate	70	Scattered Large Tree



Tree ID	Species Name	Common name	DBH	Size Class
289	Eucalyptus obliqua	Messmate	80	Large Tree within a patch
290	Eucalyptus obliqua	Messmate	75	Large Tree within a patch
291	Eucalyptus obliqua	Messmate	75	Large Tree within a patch
292	Eucalyptus obliqua	Messmate	75	Large Tree within a patch
293	Eucalyptus obliqua	Messmate	80	Large Tree within a patch
294	Eucalyptus obliqua	Messmate	80	Large Tree within a patch
295	Eucalyptus obliqua	Messmate	75	Large Tree within a patch
296	Eucalyptus obliqua	Messmate	75	Large Tree within a patch
297	Eucalyptus cypellocarpa	Mountain Grey-gum	80	Large Tree within a patch
298	Eucalyptus cypellocarpa	Mountain Grey-gum	80	Large Tree within a patch
299	Eucalyptus cypellocarpa	Mountain Grey-gum	85	Large Tree within a patch
300	Eucalyptus cypellocarpa	Mountain Grey-gum	85	Large Tree within a patch
301	Eucalyptus cypellocarpa	Mountain Grey-gum	85	Large Tree within a patch
302	Eucalyptus obliqua	Messmate	90	Large Tree within a patch
303	Stag	-	95	Large Tree within a patch
304	Eucalyptus cypellocarpa	Mountain Grey-gum	98	Large Tree within a patch
305	Eucalyptus cypellocarpa	Mountain Grey-gum	109	Large Tree within a patch
306	Eucalyptus obliqua	Messmate	105	Large Tree within a patch
307	Eucalyptus obliqua	Messmate	105	Large Tree within a patch
308	Eucalyptus obliqua	Messmate	80	Large Tree within a patch
309	Stag	-	80	Large Tree within a patch
310	Eucalyptus cypellocarpa	Mountain Grey-gum	80	Large Tree within a patch
311	Eucalyptus cypellocarpa	Mountain Grey-gum	110	Large Tree within a patch
312	Eucalyptus cypellocarpa	Mountain Grey-gum	90	Large Tree within a patch
313	Eucalyptus obliqua	Messmate	80	Large Tree within a patch
314	Eucalyptus cypellocarpa	Mountain Grey-gum	90	Large Tree within a patch
315	Eucalyptus obliqua	Messmate	90	Large Tree within a patch
316	Eucalyptus cypellocarpa	Mountain Grey-gum	90	Large Tree within a patch
317	Eucalyptus cypellocarpa	Mountain Grey-gum	90	Large Tree within a patch
318	Eucalyptus cypellocarpa	Mountain Grey-gum	110	Large Tree within a patch
319	Eucalyptus obliqua	Messmate	95	Large Tree within a patch
320	Eucalyptus obliqua	Messmate	75	Large Tree within a patch
321	Eucalyptus obliqua	Messmate	75	Scattered Large Tree
322	Eucalyptus obliqua	Messmate	50	Scattered Small Tree
323	Eucalyptus obliqua	Messmate	50	Scattered Small Tree
324	Eucalyptus obliqua	Messmate	50	Scattered Small Tree
325	Eucalyptus obliqua	Messmate	50	Scattered Small Tree
326	Eucalyptus obliqua	Messmate	80	Scattered Large Tree
327	Eucalyptus obliqua	Messmate	75	Scattered Large Tree
328	Eucalyptus obliqua	Messmate	75	Scattered Large Tree
329	Eucalyptus obliqua	Messmate	90	Large Tree within a patch
330	Stag	-	85	Scattered Large Tree
331	Eucalyptus obliqua	Messmate	85	Large Tree within a patch
332	Eucalyptus obliqua	Messmate	85	Scattered Large Tree



Tree ID	Species Name	Common name	DBH	Size Class
333	Stag	-	80	Large Tree within a patch
334	Eucalyptus dives	Broad-leaf Peppermint	70	Scattered Large Tree
335	Eucalyptus dives	Broad-leaf Peppermint	50	Scattered Small Tree
336	Eucalyptus cypellocarpa	Mountain Grey-gum	70	Scattered Large Tree
337	Eucalyptus cypellocarpa	Mountain Grey-gum	70	Scattered Large Tree
338	Eucalyptus obliqua	Messmate	65	Scattered Small Tree
339	Eucalyptus obliqua	Messmate	70	Large Tree within a patch
340	Eucalyptus cypellocarpa	Mountain Grey-gum	75	Large Tree within a patch
341	Eucalyptus obliqua	Messmate	80	Large Tree within a patch
342	Eucalyptus cypellocarpa	Mountain Grey-gum	85	Large Tree within a patch
343	Eucalyptus obliqua	Messmate	70	Scattered Large Tree
344	Eucalyptus obliqua	Messmate	65	Scattered Small Tree
345	Eucalyptus cypellocarpa	Mountain Grey-gum	75	Large Tree within a patch
346	Eucalyptus cypellocarpa	Mountain Grey-gum	65	Small Tree within a patch
347	Eucalyptus cypellocarpa	Mountain Grey-gum	75	Large Tree within a patch
348	Eucalyptus cypellocarpa	Mountain Grey-gum	80	Large Tree within a patch
349	Eucalyptus obliqua	Messmate	75	Large Tree within a patch
350	Eucalyptus ovata	Swamp Gum	80	Scattered Large Tree
351	Eucalyptus ovata	Swamp Gum	75	Scattered Large Tree
361	Eucalyptus obliqua	Messmate	70	Large Tree within a patch
362	Eucalyptus obliqua	Messmate	75	Large Tree within a patch
363	<i>Eucalyptus</i> sp.	-	72	Large Tree within a patch
364	Eucalyptus obliqua	Messmate	70	Large Tree within a patch
365	Stag	-	80	Scattered Large Tree
366	Eucalyptus obliqua	Messmate	75	Scattered Large Tree
367	Eucalyptus obliqua	Messmate	80	Scattered Large Tree
405	Stag	-	110	Large Tree within a patch
409	Eucalyptus rubida	Candlebark	78	Large Tree within a patch
410	Eucalyptus rubida	Candlebark	76	Large Tree within a patch
411	Eucalyptus rubida	Candlebark	81	Large Tree within a patch
414	Eucalyptus obliqua	Messmate	92	Scattered Large Tree
415	Eucalyptus obliqua	Messmate	83	Scattered Large Tree
416	Eucalyptus obliqua	Messmate	75	Large Tree within a patch
418	Eucalyptus obliqua	Messmate	76	Large Tree within a patch
419	Eucalyptus obliqua	Messmate	85	Large Tree within a patch
420	Eucalyptus obliqua	Messmate	71	Large Tree within a patch
421	Eucalyptus obliqua	Messmate	75	Scattered Large Tree
422	Eucalyptus obliqua	Messmate	80	Scattered Large Tree
423	Eucalyptus obliqua	Messmate	81	Large Tree within a patch
424	Eucalyptus obliqua	Messmate	80	Large Tree within a patch
425	Eucalyptus obliqua	Messmate	76	Scattered Large Tree
426	Eucalyptus obliqua	Messmate	90	Large Tree within a patch
427	Eucalyptus obliqua	Messmate	86	Large Tree within a patch
428	Eucalyptus obliqua	Messmate	76	Large Tree within a patch



Tree ID	Species Name	Common name	DBH	Size Class
429	Eucalyptus obliqua	Messmate	82	Large Tree within a patch
430	Eucalyptus obliqua	Messmate	71	Large Tree within a patch
431	Eucalyptus obliqua	Messmate	82	Large Tree within a patch
432	Eucalyptus obliqua	Messmate	70	Large Tree within a patch
433	Eucalyptus obliqua	Messmate	82	Large Tree within a patch
434	Eucalyptus obliqua	Messmate	95	Large Tree within a patch
435	Eucalyptus dives	Broad-leaf Peppermint	74	Large Tree within a patch
436	Eucalyptus obliqua	Messmate	110	Large Tree within a patch
437	Eucalyptus obliqua	Messmate	75	Large Tree within a patch
438	Eucalyptus obliqua	Messmate	73	Large Tree within a patch
439	Eucalyptus obliqua	Messmate	70	Large Tree within a patch
440	Eucalyptus obliqua	Messmate	80	Large Tree within a patch
441	Eucalyptus obliqua	Messmate	81	Large Tree within a patch
442	Eucalyptus obliqua	Messmate	72	Large Tree within a patch
443	Eucalyptus obliqua	Messmate	74	Large Tree within a patch
444	Eucalyptus obliqua	Messmate	75	Large Tree within a patch
445	Eucalyptus obliqua	Messmate	76	Large Tree within a patch
446	Eucalyptus obliqua	Messmate	77	Large Tree within a patch
447	Eucalyptus obliqua	Messmate	86	Large Tree within a patch
448	Eucalyptus obliqua	Messmate	73	Large Tree within a patch
449	Eucalyptus obliqua	Messmate	81	Large Tree within a patch
450	Eucalyptus obliqua	Messmate	90	Large Tree within a patch
466	Eucalyptus obliqua	Messmate	99	Large Tree within a patch
467	Eucalyptus obliqua	Messmate	72	Large Tree within a patch
468	Eucalyptus obliqua	Messmate	76	Large Tree within a patch
469	Eucalyptus obliqua	Messmate	78	Large Tree within a patch
470	Eucalyptus obliqua	Messmate	78	Large Tree within a patch
472	Eucalyptus obliqua	Messmate	78	Large Tree within a patch
473	Eucalyptus obliqua	Messmate	78	Large Tree within a patch
474	Eucalyptus obliqua	Messmate	80	Large Tree within a patch
475	Eucalyptus obliqua	Messmate	76	Large Tree within a patch
476	Eucalyptus obliqua	Messmate	94	Large Tree within a patch
477	Eucalyptus obliqua	Messmate	90	Large Tree within a patch
478	Eucalyptus obliqua	Messmate	80	Large Tree within a patch
479	Eucalyptus obliqua	Messmate	76	Large Tree within a patch
480	Eucalyptus obliqua	Messmate	74	Large Tree within a patch
481	Eucalyptus obliqua	Messmate	77	Large Tree within a patch
482	Eucalyptus obliqua	Messmate	73	Large Tree within a patch
483	Eucalyptus obliqua	Messmate	82	Large Tree within a patch
484	Eucalyptus obliqua	Messmate	74	Large Tree within a patch
485	Eucalyptus obliqua	Messmate	85	Large Tree within a patch
486	<i>Eucalyptus</i> sp.	-	175	Large Tree within a patch
487	Eucalyptus goniocalyx s.l.	Bundy	90	Large Tree within a patch
488			80	Large Tree within a patch



Tree ID	Species Name	Common name	DBH	Size Class
489	Eucalyptus ovata	Swamp Gum		Large Tree within a patch
490	Eucalyptus ovata	Swamp Gum	80	Large Tree within a patch
491	Eucalyptus obliqua	Messmate	90	Large Tree within a patch
492	Eucalyptus obliqua	Messmate	72	Large Tree within a patch
496	Eucalyptus obliqua	Messmate	97	Large Tree within a patch
497	Eucalyptus obliqua	Messmate	60	Scattered Large Tree
498	Eucalyptus obliqua	Messmate	97	Large Tree within a patch
499	Eucalyptus obliqua	Messmate	85	Large Tree within a patch
500	Eucalyptus obliqua	Messmate	86	Scattered Large Tree
501	Stag	-	115	Large Tree within a patch
502	Eucalyptus obliqua	Messmate	80	Large Tree within a patch
503	Eucalyptus obliqua	Messmate	85	Large Tree within a patch
504	Eucalyptus obliqua	Messmate	86	Large Tree within a patch
505	Eucalyptus obliqua	Messmate	90	Large Tree within a patch
506	Eucalyptus obliqua	Messmate	79	Large Tree within a patch
507	Eucalyptus obliqua	Messmate	72	Large Tree within a patch
508	Eucalyptus obliqua	Messmate	105	Large Tree within a patch
509	Eucalyptus obliqua	Messmate	76	Large Tree within a patch
510	Eucalyptus obliqua	Messmate	82	Large Tree within a patch
511	Eucalyptus obliqua	Messmate	98	Large Tree within a patch
512	Eucalyptus obliqua	Messmate	98	Large Tree within a patch
513	Eucalyptus obliqua	Messmate	91	Large Tree within a patch
514	Eucalyptus obliqua	Messmate	92	Large Tree within a patch
515	Eucalyptus obliqua	Messmate	93	Large Tree within a patch
516	Eucalyptus obliqua	Messmate	74	Large Tree within a patch
517	Eucalyptus obliqua	Messmate	75	Large Tree within a patch
518	Eucalyptus obliqua	Messmate	82	Large Tree within a patch
519	Eucalyptus obliqua	Messmate	78	Large Tree within a patch
520	Eucalyptus obliqua	Messmate	73	Large Tree within a patch
521	Eucalyptus obliqua	Messmate	80	Scattered Large Tree
522	Eucalyptus obliqua	Messmate	78	Large Tree within a patch
523	Eucalyptus obliqua	Messmate	78	Large Tree within a patch
524	Eucalyptus obliqua	Messmate	79	Large Tree within a patch
525	Eucalyptus obliqua	Messmate	86	Large Tree within a patch
526	Eucalyptus obliqua	Messmate	87	Large Tree within a patch
527	Eucalyptus cypellocarpa	Mountain Grey-gum	92	Large Tree within a patch
528	Eucalyptus cypellocarpa	Mountain Grey-gum	80	Small Tree within a patch
529	Eucalyptus cypellocarpa	Mountain Grey-gum	85	Small Tree within a patch
530	Eucalyptus cypellocarpa	Mountain Grey-gum	110	Large Tree within a patch
531	Eucalyptus cypellocarpa	Mountain Grey-gum	98	Large Tree within a patch
532	Eucalyptus cypellocarpa	Mountain Grey-gum	96	Large Tree within a patch
533	Eucalyptus obliqua	Messmate	55	Scattered Large Tree
534	Eucalyptus cypellocarpa	Mountain Grey-gum	98	Scattered Large Tree
535	Eucalyptus cypellocarpa	Mountain Grey-gum	80	Scattered Large Tree



Tree ID	Species Name	Common name	DBH	Size Class
536	Eucalyptus obliqua	Messmate	70	Scattered Large Tree
537	Eucalyptus obliqua	Messmate	35	Scattered Small Tree
538	Eucalyptus obliqua	Messmate	25	Scattered Small Tree
539	Eucalyptus cypellocarpa	Mountain Grey-gum	97	Scattered Large Tree
540	Eucalyptus cypellocarpa	Mountain Grey-gum	65	Scattered Small Tree
541	Eucalyptus obliqua	Messmate	160	Scattered Large Tree
542	Eucalyptus obliqua	Messmate	60	Scattered Small Tree
543	Eucalyptus obliqua	Messmate	46	Scattered Small Tree
544	Eucalyptus obliqua	Messmate	65	Scattered Small Tree
545	Eucalyptus obliqua	Messmate	49	Scattered Small Tree
547	Eucalyptus radiata	Narrow-leaf Peppermint	168	Large Tree within a patch
598	Eucalyptus ovata	Swamp Gum	42	Scattered Small Tree
599	Eucalyptus obliqua	Messmate	67	Scattered Small Tree
600	Eucalyptus obliqua	Messmate	98	Scattered Large Tree
601	Eucalyptus cypellocarpa	Mountain Grey-gum	135	Large Tree within a patch
602	Eucalyptus cypellocarpa	Mountain Grey-gum	173	Large Tree within a patch
603	Stag	-	111	Large Tree within a patch
604	Stag	-	127	Large Tree within a patch
605	Eucalyptus cypellocarpa	Mountain Grey-gum	111	Large Tree within a patch
606	Eucalyptus radiata	Narrow-leaf Peppermint	70	Scattered Large Tree
607	Eucalyptus cypellocarpa	Mountain Grey-gum	91	Large Tree within a patch
608	Eucalyptus cypellocarpa	Mountain Grey-gum	92	Scattered Large Tree
609	Eucalyptus obliqua	Messmate	97	Scattered Large Tree
610	Eucalyptus obliqua	Messmate	120	Scattered Large Tree
651	Eucalyptus cypellocarpa	Mountain Grey-gum	101	Large Tree within a patch
652	Eucalyptus cypellocarpa	Mountain Grey-gum	127	Large Tree within a patch
653	Eucalyptus cypellocarpa	Mountain Grey-gum	90	Scattered Large Tree
654	Eucalyptus cypellocarpa	Mountain Grey-gum	85	Large Tree within a patch
655	Eucalyptus cypellocarpa	Mountain Grey-gum	99	Scattered Large Tree
656	Eucalyptus cypellocarpa	Mountain Grey-gum	121	Large Tree within a patch
658	Eucalyptus cypellocarpa	Mountain Grey-gum	93	Scattered Large Tree
659	Eucalyptus cypellocarpa	Mountain Grey-gum	132	Scattered Large Tree
660	Eucalyptus cypellocarpa	Mountain Grey-gum	178	Scattered Large Tree
661	Eucalyptus obliqua	Messmate	101	Scattered Large Tree
662	Eucalyptus cypellocarpa	Mountain Grey-gum	158	Scattered Large Tree
663	Eucalyptus cypellocarpa	Mountain Grey-gum	110	Large Tree within a patch
664	Eucalyptus sp.	-	75	Large Tree within a patch
665	Eucalyptus cypellocarpa	Mountain Grey-gum	238	Large Tree within a patch
666	Eucalyptus obliqua	Messmate	138	Large Tree within a patch
672	Eucalyptus obliqua	Messmate	35	Scattered Small Tree
673	Eucalyptus obliqua	Messmate	35	Scattered Small Tree
		Strzelecki Gums		
352	Eucalyptus strzeleckii	Strzelecki Gum	-	Patch Tree
353	Eucalyptus strzeleckii	Strzelecki Gum	-	Patch Tree



Tree ID	Species Name	Common name	DBH	Size Class
354	Eucalyptus strzeleckii	Strzelecki Gum	-	Patch Tree
355	Eucalyptus strzeleckii	Strzelecki Gum	-	Patch Tree
356	Eucalyptus strzeleckii	Strzelecki Gum	-	Patch Tree
357	Eucalyptus strzeleckii	Strzelecki Gum	-	Patch Tree
358	Eucalyptus strzeleckii	Strzelecki Gum	-	Patch Tree
359	Eucalyptus strzeleckii	Strzelecki Gum	-	Patch Tree
360	Eucalyptus strzeleckii	Strzelecki Gum	-	Patch Tree
370	Eucalyptus strzeleckii	Strzelecki Gum	-	Patch Tree
371	Eucalyptus strzeleckii	Strzelecki Gum	-	Scattered Tree
372	Eucalyptus strzeleckii	Strzelecki Gum	-	Scattered Tree
373	Eucalyptus strzeleckii	Strzelecki Gum	-	Scattered Tree
374	Eucalyptus strzeleckii	Strzelecki Gum	-	Scattered Tree
375	Eucalyptus strzeleckii	Strzelecki Gum	-	Scattered Tree
376	Eucalyptus strzeleckii	Strzelecki Gum	-	Patch Tree
377	Eucalyptus strzeleckii	Strzelecki Gum	-	Patch Tree
378	Eucalyptus strzeleckii	Strzelecki Gum	-	Patch Tree
379	Eucalyptus strzeleckii	Strzelecki Gum	-	Patch Tree
380	Eucalyptus strzeleckii	Strzelecki Gum	-	Patch Tree
381	Eucalyptus strzeleckii	Strzelecki Gum	-	Scattered Tree
382	Eucalyptus strzeleckii	Strzelecki Gum	-	Patch Tree
383	Eucalyptus strzeleckii	Strzelecki Gum	-	Patch Tree
384	Eucalyptus strzeleckii	Strzelecki Gum	-	Patch Tree
385	Eucalyptus strzeleckii	Strzelecki Gum	-	Patch Tree
386	Eucalyptus strzeleckii	Strzelecki Gum	-	Patch Tree
387	Eucalyptus strzeleckii	Strzelecki Gum	-	Patch Tree
388	Eucalyptus strzeleckii	Strzelecki Gum	-	Scattered Tree
389	Eucalyptus strzeleckii	Strzelecki Gum	-	Scattered Tree
390	Eucalyptus strzeleckii	Strzelecki Gum	-	Scattered Tree
391	Eucalyptus strzeleckii	Strzelecki Gum	-	Scattered Tree
392	Eucalyptus strzeleckii	Strzelecki Gum	-	Scattered Tree
393	Eucalyptus strzeleckii	Strzelecki Gum	-	Scattered Tree
394	Eucalyptus strzeleckii	Strzelecki Gum	-	Patch Tree
395	Eucalyptus strzeleckii	Strzelecki Gum	-	Patch Tree
396	Eucalyptus strzeleckii	Strzelecki Gum	-	Patch Tree
397	Eucalyptus strzeleckii	Strzelecki Gum	-	Patch Tree
398	Eucalyptus strzeleckii	Strzelecki Gum	-	Patch Tree
399	Eucalyptus strzeleckii	Strzelecki Gum	-	Patch Tree
400	Eucalyptus strzeleckii	Strzelecki Gum	-	Patch Tree
401	Eucalyptus strzeleckii	Strzelecki Gum	-	Patch Tree
402	Eucalyptus strzeleckii	Strzelecki Gum	80	Patch Tree
403	Eucalyptus strzeleckii	Strzelecki Gum	75	Patch Tree
404	Eucalyptus strzeleckii	Strzelecki Gum	92	Patch Tree
406	Eucalyptus strzeleckii	Strzelecki Gum	125	Patch Tree
407	Eucalyptus strzeleckii	Strzelecki Gum	80	Patch Tree



Tree ID	Species Name	Common name	DBH	Size Class
408	Eucalyptus strzeleckii	Strzelecki Gum	76	Patch Tree
412	Eucalyptus strzeleckii	Strzelecki Gum	60	Patch Tree
413	Eucalyptus strzeleckii	Strzelecki Gum	60	Patch Tree
417	Eucalyptus strzeleckii	Strzelecki Gum	87	Patch Tree
451	Eucalyptus strzeleckii	Strzelecki Gum	80	Patch Tree
452	Eucalyptus strzeleckii	Strzelecki Gum	78	Patch Tree
453	Eucalyptus strzeleckii	Strzelecki Gum	30	Patch Tree
454	Eucalyptus strzeleckii	Strzelecki Gum	45	Patch Tree
455	Eucalyptus strzeleckii	Strzelecki Gum	45	Patch Tree
456	Eucalyptus strzeleckii	Strzelecki Gum	45	Patch Tree
457	Eucalyptus strzeleckii	Strzelecki Gum	25	Patch Tree
458	Eucalyptus strzeleckii	Strzelecki Gum	30	Patch Tree
459	Eucalyptus strzeleckii	Strzelecki Gum	55	Patch Tree
460	Eucalyptus strzeleckii	Strzelecki Gum	25	Patch Tree
461	Eucalyptus strzeleckii	Strzelecki Gum	30	Patch Tree
462	Eucalyptus strzeleckii	Strzelecki Gum	25	Patch Tree
463	Eucalyptus strzeleckii	Strzelecki Gum	70	Patch Tree
464	Eucalyptus strzeleckii	Strzelecki Gum	65	Patch Tree
465	Eucalyptus strzeleckii	Strzelecki Gum	50	Patch Tree
471	Eucalyptus strzeleckii	Strzelecki Gum	60	Patch Tree
493	Eucalyptus strzeleckii	Strzelecki Gum	30	Patch Tree
494	Eucalyptus strzeleckii	Strzelecki Gum	50	Patch Tree
495	Eucalyptus strzeleckii	Strzelecki Gum	20	Patch Tree
546	Eucalyptus strzeleckii	Strzelecki Gum	43	Scattered Tree
548	Eucalyptus strzeleckii	Strzelecki Gum	81	Patch Tree
549	Eucalyptus strzeleckii	Strzelecki Gum	89	Patch Tree
550	Eucalyptus strzeleckii	Strzelecki Gum	80	Patch Tree
551	Eucalyptus strzeleckii	Strzelecki Gum	75	Patch Tree
552	Eucalyptus strzeleckii	Strzelecki Gum	-	Patch Tree
553	Eucalyptus strzeleckii	Strzelecki Gum	-	Patch Tree
554	Eucalyptus strzeleckii	Strzelecki Gum	-	Patch Tree
555	Eucalyptus strzeleckii	Strzelecki Gum	-	Patch Tree
556	Eucalyptus strzeleckii	Strzelecki Gum	-	Patch Tree
557	Eucalyptus strzeleckii	Strzelecki Gum	-	Patch Tree
558	Eucalyptus strzeleckii	Strzelecki Gum	-	Patch Tree
559	Eucalyptus strzeleckii	Strzelecki Gum	-	Patch Tree
560	Eucalyptus strzeleckii	Strzelecki Gum	-	Patch Tree
561	Eucalyptus strzeleckii	Strzelecki Gum	-	Patch Tree
562	Eucalyptus strzeleckii	Strzelecki Gum	-	Patch Tree
563	Eucalyptus strzeleckii	Strzelecki Gum	-	Patch Tree
564	Eucalyptus strzeleckii	Strzelecki Gum	-	Patch Tree
565	Eucalyptus strzeleckii	Strzelecki Gum	-	Patch Tree
566	Eucalyptus strzeleckii	Strzelecki Gum	-	Patch Tree
567	Eucalyptus strzeleckii	Strzelecki Gum	-	Patch Tree



Tree ID	Species Name	Common name	DBH	Size Class
568	Eucalyptus strzeleckii	Strzelecki Gum	-	Patch Tree
569	Eucalyptus strzeleckii	Strzelecki Gum	-	Patch Tree
570	Eucalyptus strzeleckii	Strzelecki Gum	-	Patch Tree
571	Eucalyptus strzeleckii	Strzelecki Gum	-	Patch Tree
572	Eucalyptus strzeleckii	Strzelecki Gum	-	Patch Tree
573	Eucalyptus strzeleckii	Strzelecki Gum	-	Scattered Tree
574	Eucalyptus strzeleckii	Strzelecki Gum	-	Patch Tree
575	Eucalyptus strzeleckii	Strzelecki Gum	-	Patch Tree
576	Eucalyptus strzeleckii	Strzelecki Gum	-	Patch Tree
577	Eucalyptus strzeleckii	Strzelecki Gum	-	Patch Tree
578	Eucalyptus strzeleckii	Strzelecki Gum	-	Scattered Tree
579	Eucalyptus strzeleckii	Strzelecki Gum	-	Patch Tree
580	Eucalyptus strzeleckii	Strzelecki Gum	-	Patch Tree
581	Eucalyptus strzeleckii	Strzelecki Gum	-	Patch Tree
582	Eucalyptus strzeleckii	Strzelecki Gum	-	Patch Tree
583	Eucalyptus strzeleckii	Strzelecki Gum	-	Patch Tree
584	Eucalyptus strzeleckii	Strzelecki Gum	-	Scattered Tree
585	Eucalyptus strzeleckii	Strzelecki Gum	-	Patch Tree
586	Eucalyptus strzeleckii	Strzelecki Gum	-	Scattered Tree
587	Eucalyptus strzeleckii	Strzelecki Gum	-	Patch Tree
588	Eucalyptus strzeleckii	Strzelecki Gum	-	Patch Tree
589	Eucalyptus strzeleckii	Strzelecki Gum	-	Patch Tree
590	Eucalyptus strzeleckii	Strzelecki Gum	-	Patch Tree
591	Eucalyptus strzeleckii	Strzelecki Gum	-	Patch Tree
592	Eucalyptus strzeleckii	Strzelecki Gum	-	Patch Tree
593	Eucalyptus strzeleckii	Strzelecki Gum	-	Patch Tree
594	Eucalyptus strzeleckii	Strzelecki Gum	-	Patch Tree
595	Eucalyptus strzeleckii	Strzelecki Gum	-	Patch Tree
596	Eucalyptus strzeleckii	Strzelecki Gum	-	Patch Tree
613	Eucalyptus strzeleckii	Strzelecki Gum	40	Patch Tree
614	Eucalyptus strzeleckii	Strzelecki Gum	70	Patch Tree
615	Eucalyptus strzeleckii	Strzelecki Gum	70	Patch Tree
616	Eucalyptus strzeleckii	Strzelecki Gum	40	Patch Tree
617	Eucalyptus strzeleckii	Strzelecki Gum	40	Patch Tree
618	Eucalyptus strzeleckii	Strzelecki Gum	75	Scattered Tree
619	Eucalyptus strzeleckii	Strzelecki Gum	75	Scattered Tree
620	Eucalyptus strzeleckii	Strzelecki Gum	60	Scattered Tree
621	Eucalyptus strzeleckii	Strzelecki Gum	75	Scattered Tree
622	Eucalyptus strzeleckii	Strzelecki Gum	70	Scattered Tree
623	Eucalyptus strzeleckii	Strzelecki Gum	60	Scattered Tree
624	Eucalyptus strzeleckii	Strzelecki Gum	60	Scattered Tree
625	Eucalyptus strzeleckii	Strzelecki Gum	70	Scattered Tree
626	Eucalyptus strzeleckii	Strzelecki Gum	80	Scattered Tree
627	Eucalyptus strzeleckii	Strzelecki Gum	70	Scattered Tree



Tree ID	Species Name	Common name	DBH	Size Class
628	Eucalyptus strzeleckii	Strzelecki Gum	80	Scattered Tree
629	Eucalyptus strzeleckii	Strzelecki Gum	50	Scattered Tree
630	Eucalyptus strzeleckii	Strzelecki Gum	100	Scattered Tree
631	Eucalyptus strzeleckii	Strzelecki Gum	75	Scattered Tree
632	Eucalyptus strzeleckii	Strzelecki Gum	75	Scattered Tree
633	Eucalyptus strzeleckii	Strzelecki Gum	80	Scattered Tree
657	Eucalyptus strzeleckii	Strzelecki Gum	70	Scattered Tree
667	Eucalyptus strzeleckii	Strzelecki Gum	86	Scattered Tree
668	Eucalyptus strzeleckii	Strzelecki Gum	35	Scattered Tree
669	Eucalyptus strzeleckii	Strzelecki Gum	40	Scattered Tree
670	Eucalyptus strzeleckii	Strzelecki Gum	73	Scattered Tree
671	Eucalyptus strzeleckii	Strzelecki Gum	85	Scattered Tree



Appendix 2.4 – Significant Flora Species

Table	A1.4 Significant flora r	ecorded within 10 kilometres of the study area		
Key:				
EPBC	Environment Protect	ion and Biodiversity Conservation Act 1999 (EPBC Act)		
FFG	Flora and Fauna Gud	arantee Act 1988 (FFG Act)		
DEPI	Advisory List of Thre	atened Flora in Victoria (DEPI 2014)		
EX	Extinct		Х	Extinct
CR	Critically endangered	ł	е	Endangered
EN	Endangered		V	Vulnerable
VU	Vulnerable		r	Rare
К	Poorly Known (Brigg	s and Leigh 1996)	k	Poorly Known
#	Records identified fr	om EPBC Act Protected Matters Search Tool.	L	Listed
*	Records identified fr	om the FIS		
1	Known occurrence	Recorded within the study area recently (i.e. within ten years)	I	
2	High Likelihood	Previous records of the species in the local vicinity; and/or, The study area contains areas of high quality habitat.		
3	Moderate Likelihood	Limited previous records of the species in the local vicinity; an The study area contains poor or limited habitat.	id/or,	
4	Low Likelihood	Poor or limited habitat for the species however other evider	nce (such a	as a lack of records or environmental factors) in

- indicates LOW LIKEIINOOD there is a very low likelihood of presence.
- No suitable habitat and/or outside the species range. Unlikely 5



Scientific name	Common name	Total # of documented records	Last documented record	ЕРВС	FFG	DEPI	Likely occurrence in study area
	NATIO	NAL SIGNIFICANCE	'		,		'
Amphibromus fluitans	River Swamp Wallaby-grass	6	2003	VU	Х	-	3-4
Caladenia tessellate #	Thick-lip Spider-orchid	-	-	VU	-	-	4
Callitris oblonga subsp. oblonga	Dwarf Cypress-pine	2	1998	EN	-	-	3-4 (non-indigenous)
Dianella amoena	Matted Flax-lily	22	2012	EN	L	е	3-4
Prasophyllum frenchii #	Maroon Leek-orchid	-	-	EN	L	е	4
Eucalyptus strzeleckii	Strzelecki Gum	75	2012	VU	L	v	1
Glycine latrobeana #	Clover Glycine	-	-	VU	L	v	4
Pterostylis chlorogramma #	Green-striped Greenhood	-	-	VU	L	v	4
Xerochrysum palustre #	Swamp Everlasting	-	-	VU	L	v	4
	STA	TE SIGNIFICANCE	·		·	·	·
Acacia howittii	Sticky Wattle	1	2002	-	-	r	3
Austrostipa rudis subsp. australis	Veined Spear-grass	1	1982	-	-	r	4
Brachyscome salkiniae	Elegant Daisy	2	1989	-	-	r	4
Caladenia aurantiaca	Orange-tip Finger-orchid	2	1983	-	-	r	4
Caladenia australis	Southern Spider-orchid	2	2003	-	-	k	3
Caladenia vulgaris	Slender Pink-fingers	1	2004	-	-	r	3
Callitriche umbonata	Winged Water-starwort	1	1983	-	Х	r	4
Cardamine paucijuga s.s.	Annual Bitter-cress	1	1999	-	-	Р	4





Scientific name	Common name	Total # of documented records	Last documented record	ЕРВС	FFG	DEPI	Likely occurrence in study area
Pultenaea juniperina s.s.	Prickly Beauty	1	2003	-	-	r	3
Pultenaea prolifera	Otway Bush-pea	1	1989	-	-	r	4
Sowerbaea juncea	Rush Lily	2	2003	-	-	r	3
Thelymitra incurva	Swamp Sun-orchid	1	2000	-	L	е	3
Tmesipteris elongata	Slender Fork-fern	4	1983	-	-	v	4
Tmesipteris ovata	Oval Fork-fern	4	1983	-	-	r	4

Data source: Victorian Biodiversity Atlas (DELWP 2018); Protected Matters Search Tool (DAWE 2020). Taxonomic order Alphabetical.



APPENDIX 3 – FAUNA

Appendix 3.1 – Fauna Species

A.2.1. Fauna recorded during the 2018/19 surveys and previous fauna records within 20 kilometres of the study area.

Common name	Scientific name	EPBC Act	FFG Act	DSE 2013a	Most recent record	Recorded during current surveys (2018/19)
Agile Antechinus	Antechinus agilis	-	-	-	2016	-
Australasian Grebe	Tachybaptus novaehollandiae	-	-	-	2019	Yes
Australasian Pipit	Anthus novaeseelandiae	-	-	-	2012	-
Australasian Shoveler	Anas rhynchotis	-	-	vu	2007	-
Australian Admiral Butterfly	Vanessa itea	-	-	-	1939	-
Australian Bass	Macquaria novemaculeata	-	Х	-	2002	-
Australian Copperheads	fam. Elapidae gen. Austrelaps	-	-	-	1978	-
Australian Grayling	Prototroctes maraena	V	L	vu	2010	-
Australian Hobby	Falco longipennis	-	-	-	2015	-
Australian King-Parrot	Alisterus scapularis	-	-	-	2019	Yes
Australian Magpie	Cracticus tibicen	-	-	-	2019	Yes
Australian Owlet-nightjar	Aegotheles cristatus	-	-	-	2015	-
Australian Pelican	Pelecanus conspicillatus	-	-	-	2014	-
Australian Raven	Corvus coronoides	-	-	-	2019	Yes
Australian Shelduck	Tadorna tadornoides	-	-	-	2011	-
Australian Smelt	Retropinna semoni	-	-	-	2017	-
Australian Spotted Crake	Porzana fluminea	-	-	-	1977	-
Australian White Ibis	Threskiornis molucca	-	-	-	2011	
Australian Wood Duck	Chenonetta jubata	-	-	-	2019	Yes



Brown Gerygone Ge	Brown Falcon Fa	Bright Copper Butterfly Pa	Blue-winged Parrot Ne	Blue-billed Duck Ox	Blue Jewel Butterfly Hy	Blotched Blue-tongued Lizard Til	Black-winged Stilt Hin	Black-tailed Wallaby W	Black-tailed Native-hen Tri	Black-shouldered Kite Ele	Black-fronted Dotterel Els	Black-faced Monarch M	Black-faced Cuckoo-shrike Co	Black Swan Cy	Black Spot Moth Ep	Black Rock Skink Eg	Black Rat* Ra	Black Falcon Fa	Bell Miner M	Beautiful Firetail Str	Bassian Thrush Zo	Barking Owl Nii	Banded Lapwing Va	ater Mussel	Azure Kingfisher Alu	Соттоп пате
Gerygone mouki	Falco berigora	Paralucia aurifer	Neophema chrysostoma	Oxyura australis	Hypochrysops delicia	Tiliqua nigrolutea	Himantopus himantopus	Wallabia bicolor	Tribonyx ventralis	Elanus axillaris	Elseyornis melanops	Monarcha melanopsis	Coracina novaehollandiae	Cygnus atratus	Epicoma melanospila	Egernia saxatilis intermedia	Rattus rattus	Falco subniger	Manorina melanophrys	Stagonopleura bella	Zoothera lunulata	Ninox connivens connivens	Vanellus tricolor	Velesunio ambiguus	Alcedo azurea	Scientific name
	I	1	1	1	ı	I	1	I	1	1	I	1	I	I.	1	I	1	1	T	1	1	I.	1	I	1	EPBC Act
1	1	ı	1	Ē	1	1	ı	1	I	I	1	ı	ı	ı	ı	ı	ı	z	ı	ı	1	–	1	ı	1	FFG Act
1	1	I	ı	en	ı	ı	I	I	I	I	I	I	I	I	I	I	I	٧u	I	I	I	en	I	T	nt	DSE 2013a
2016	2014	1939	2015	2017	2000	2015	2009	2016	2009	2014	2009	2006	2015	2014	1944	1998	2011	2001	2008	2000	2016	2007	1977	2016	2015	Most recent record
1	1	1			1	1				1			1	1		1		1	1			1	1	1	1	Recorded during current surveys (2018/19)



Common name	Scientific name	EPBC Act	FFG Act	DSE 2013a	Most recent record	Recorded during current surveys (2018/19)
Brown Goshawk	Accipiter fasciatus	T	1	1	2015	-
Brown Quail	Coturnix ypsilophora australis	T		ı	2000	1
Brown Songlark	Cincloramphus cruralis	T	ı	I	2000	1
Brown Thornbill	Acanthiza pusilla	T		1	2019	Yes
Brown Treecreeper (south-eastern ssp.)	Climacteris picumnus victoriae	T	ı	nt	1916	1
Brown Trout*	Salmo trutta	1		I	2017	T
Brown-headed Honeyeater	Melithreptus brevirostris	T		ı	2013	1
Brush Bronzewing	Phaps elegans	1	ı	I	2016	1
Brush Cuckoo	Cacomantis variolosus	1	1	I	2012	1
Brush-tailed Phascogale	Phascogale tapoatafa	1	-	٧u	1967	1
Buff-banded Rail	Gallirallus philippensis	1	1	I	2010	1
Buff-rumped Thornbill	Acanthiza reguloides	1	1	I	2011	1
Burrowing Crayfish	fam. Parastacidae gen. Engaeus	1	1	I	2017	1
Bush Rat	Rattus fuscipes	I	1	I	2019	Yes
Cabbage White Butterfly	Pieris rapae	1	1	1	1941	1
California Quail*	Callipepla californicus	I	1	I	2002	1
Caper White Butterfly	Belenois java teutonia	1	1	I	1939	1
Caspian Tern	Hydroprogne caspia	1	-	nt	1978	1
Central Highlands Spiny Crayfish	Euastacus woiwuru	1	1	I	2017	1
Chestnut Teal	Anas castanea	I	1	ı	2017	1
Chestnut-rumped Heathwren	Calamanthus pyrrhopygius	I	-	vu	1998	1
Chocolate Wattled Bat	Chalinolobus morio	I	ı	1	2015	
Clamorous Reed Warbler	Acrocephalus stentoreus	1	1	ı	2014	
Climbing Galaxias	Galaxias brevipinnis	ı	1	ı	2002	
Collared Sparrowhawk	Accipiter cirrhocephalus	ч	1	ı	2004	1
Common Bent-wing Bat	Miniopterus schreibersii		-	ı	1990	



y pe	iensis	· ·		Acriaotneres tristis - - 2019 Pseudocheirus peregrinus - - 2018	ceus	Aenetus ligniveren 1932	Sturnus vulgaris 2019	Vombatus ursinus 2019	Amatitlania nigrofasciata 1994	Niveoscincus coventryi 1982	Phylidonyris pyrrhoptera 2019	Ocyphaps lophotes 2019	Falcunculus frontatus 2015	1	Indiae	ndiae	liae
· · · · · ·	· ,		1 1		· · · · ·												a ·
																	Yes

ecology & heritage partners

www.ehpartners.com.au

Common name	Scientific name	EPBC Act	FFG Act	DSE 2013a	Most recent record	Recorded during current surveys (2018/19)
Donnysa Skipper Butterfly	Hesperilla donnysa	1	1	1	1961	-
Dull-purple Azure Butterfly	Ogyris olane	I	ı	ı	1941	·
Dusky Antechinus	Antechinus swainsonii	I		ı	2015	1
Dusky Moorhen	Gallinula tenebrosa	I		ı	2017	1
Dusky Woodswallow	Artamus cyanopterus	I	ı	I	2011	1
Dwarf Galaxias	Galaxiella pusilla	Vul	-	en	2012	1
Eastern Australian Smelt	Retropinna sp. 2	I	ı	I	1998	1
Eastern Broad-nosed Bat	Scotorepens orion	I	I	I	1998	1
Eastern Brown Snake	Pseudonaja textilis	1	I	I	2010	1
Eastern False Pipistrelle	Falsistrellus tasmaniensis	I	1	I	2015	1
Eastern Gambusia*	Gambusia holbrooki	1	I	1	2012	
Eastern Great Egret	Ardea modesta	1	-	۷u	2017	1
Eastern Grey Kangaroo	Macropus giganteus	I	1	1	2018	Yes
Eastern Quoll	Dasyurus viverrinus	En	-	ех	1900	
Eastern Rosella	Platycercus eximius	1	I	I	2019	Yes
Eastern Snake-necked Turtle	Chelodina longicollis	I	1	dd	2014	
Eastern Spinebill	Acanthorhynchus tenuirostris	1	I	ī	2019	Yes
Eastern Whipbird	Psophodes olivaceus	1	1	I	2019	Yes
Eastern Yellow Robin	Eopsaltria australis	I	1	ı	2019	Yes
Emu	Dromaius novaehollandiae	I	I	nt	2000	1
Eurasian Coot	Fulica atra	1	ı	I	2017	
Eurasian Tree Sparrow*	Passer montanus	1	I	ī	2000	
European Carp*	Cyprinus carpio	1	1	ī	2010	
European Goldfinch*	Carduelis carduelis	1	1	ı	2011	
European Greenfinch*	Chloris chloris	1		ı	2010	
European Hare*	Lepus europeaus	I	1	ı	2018	Yes



Common name	Scientific name	EPBC Act	FFG Act	DSE 2013a	Most recent record	Recorded during current surveys (2018/19)
European Rabbit*	Oryctolagus cuniculus	1			2018	Yes
European Skylark*	Alauda arvensis	I	1	·	2014	1
Fairy Martin	Petrochelidon ariel	-	1	1	2004	-
Fallow Deer*	Cervus dama	I	ı	ı	2018	Yes
Fan-tailed Cuckoo	Cacomantis flabelliformis	I		1	2016	-
Feathertail Glider	Acrobates pygmaeus	1	I	ı	2012	1
Flame Robin	Petroica phoenicea	I	1	ı	2019	Yes
Flathead Gudgeon	Philypnodon grandiceps	I	I	ı	2014	1
Flinders Pygmy Perch	Nannoperca sp. 1	I	1	٧u	2006	1
Forest Raven	Corvus tasmanicus	1	1	I	2001	1
Fork-tailed Swift	Apus pacificus		1	ı	2001	1
Freckled Duck	Stictonetta naevosa	1	-	en	2007	1
Freshwater Blackfishes	fam. Percichthyidae gen. Gadopsis	1	1	ı	1968	1
Freshwater Catfish	Tandanus tandanus	1	-	en	1993	1
Freshwater Eels	fam. Anguillidae gen. Anguilla	1		ı	2007	1
Freshwater Mussel	Hyridella (Hyridella) drapeta		1	ı	2016	1
Freshwater Snail	Victodrobia victoriensis	1	1	ı	1988	•
Galah	Eolophus roseicapillus	1	1	ı	2019	Yes
Gang-gang Cockatoo	Callocephalon fimbriatum	1	I	I	2013	1
Garden Skink	Lampropholis guichenoti	1	I	ı	2015	1
Gippsland Burrowing Crayfish	Engaeus hemicirratulus	1	T	en	2017	1
Gippsland Spiny Crayfish	Euastacus kershawi	1	×	I	2017	1
Glossy Grass Skink	Pseudemoia rawlinsoni	I		٧u	2008	1
Glossy Ibis	Plegadis falcinellus	1	1	nt	2019	Yes
Goat (feral)*	Capra hircus	1		1	2006	-
Golden Whistler	Pachycephala pectoralis	I	ı	ı	2019	Yes



ı	2000			ı	Mirafra javanica	Horsfield's Bushlark
1	2014	I		1	Chrysococcyx basalis	Horsfield's Bronze-Cuckoo
1	1999	nt	-	1	Melanodryas cucullata cucullata	Hooded Robin
1	1950				Cervus porcinus	Hog Deer*
1	2014		1	1	Poliocephalus poliocephalus	Hoary-headed Grebe
1	1994			1	Austrelaps ramsayi	Highland Copperhead
1	2000			1	Numida meleagris	Helmeted Guinea Fowl*
1	1939			1	Trapezites phigalia	Heath Ochre Butterfly
1	2017	۷u		1	Aythya australis	Hardhead
1	1978	en	-	1	Gelochelidon nilotica macrotarsa	Gull-billed Tern
Yes	2018	en	-	<	Litoria raniformis	Growling Grass Frog
T	1982	۷u	-	<	Pteropus poliocephalus	Grey-headed Flying-fox
1	2014	1	1	1	Anas gracilis	Grey Teal
Yes	2019	1	1	1	Colluricincla harmonica	Grey Shrike-thrush
1	2000	۷u	-	1	Accipiter novaehollandiae novaehollandiae	Grey Goshawk
Yes	2019	1	1	1	Rhipidura albiscapa	Grey Fantail
Yes	2019	ı			Strepera versicolor	Grey Currawong
Yes	2019	1	1	•	Cracticus torquatus	Grey Butcherbird
1	2012	۷u	-	<	Petauroides volans	Greater Glider
	2002	1	1	1	Podiceps cristatus	Great Crested Grebe
1	2017			1	Phalacrocorax carbo	Great Cormorant
I	1999			1	Engaeus cunicularius	Granular Burrowing Crayfish
I	2015	1	1	1	Chalinolobus gouldii	Gould's Wattled Bat
	2000	ı	1	1	Nyctophilus gouldi	Gould's Long-eared Bat
1	2006	ı	1	1	Carassius auratus	Goldfish*
1	2014	1	1	I	Cisticola exilis	Golden-headed Cisticola
Recorded during current surveys (2018/19)	Most recent record	DSE 2013a	FFG Act	EPBC Act	Scientific name	Common name



Common name House Mouse* House Sparrow* Imperial Jezebel Butterfly Indian Peafowl* Intermediate Egret Jack Dempsey Cichlid Jacky Winter Koala	Scientific name Mus musculus Passer domesticus Delias harpalyce Pavo cristatus Ardea intermedia Rocio octofasciata Microeca fascinans Phascolarctos cinereus	EPBC Act	FFG Act		Most recent record 2011 2011 1954 2001 2019 1979 2011 2011
Koala Lace Monitor Large Forest Bat	Phascolarctos cinereus Varanus varius Vespadelus darlingtoni			- en -	
Large-billed Scrubwren Latham's Snipe	Sericornis magnirostris Gallinago hardwickii		1 1	nt -	
Laughing Kookaburra	Dacelo novaeguineae	1	ı	1	
Leaden Flycatcher	Myiagra rubecula	-			
Leaf Green Tree Frog Lesser Long-eared Bat	Litoria nudidigitus Nyctophilus aeoffrovi	1 1	ı ı	1 1	
Lesueur's Frog	Litoria lesueuri	T	1	1	
Letter-winged Kite	Elanus scriptus	1	1	1	
Lewin's Honeyeater	Meliphaga lewinii	1	1	I	
Lewin's Rail	Lewinia pectoralis pectoralis	1	-	ЧЧ	
Little Bittern	Ixobrychus minutus dubius	I	-	en	
Little Black Cormorant	Phalacrocorax sulcirostris	1			2017
Little Corella	Cacatua sanguinea	1	1		2019
Little Eagle	Hieraaetus morphnoides	1	1		2004
Little Egret	Egretta garzetta nigripes	1	-	en	2000
Little Forest Bat	Vespadelus vulturnus	1	I	ı	



Common name Little Grassbird Little Lorikeet	Scientific name Megalurus gramineus Glossopsitta pusilla	EPBC Act	FFG Act	DSE 2013a	Most recent record 2017 2009	Recorded during current surveys (2018/19)
Little Pied Cormorant	Microcarbo melanoleucos			1	2019	Yes
Little Raven	Corvus mellori	T		1	2019	Yes
Little Wattlebird	Anthochaera chrysoptera	1	1	ı	2019	Yes
Long-billed Corella	Cacatua tenuirostris	1	I	I	2011	1
Long-eared bats	fam. Vespertilionidae gen. Nyctophilus	1	I	I	2014	1
Longfin Eel	Anguilla reinhardtii	1	I	I	2007	I
Lowland Burrowing Crayfish	Engaeus quadrimanus	1	1	1	1999	1
Lowland Copperhead	Austrelaps superbus	1		1	2014	Yes
Macleay's Swallowtail Butterfly	Graphium macleayanum moggana	ı	1	I	1949	1
Macquarie Perch	Macquaria australasica	m	-	en	1959	1
Magpie-lark	Grallina cyanoleuca	I	1	1	2019	Yes
Mainland Dusky Antechinus	Antechinus mimetes	1	ı	I	2003	1
Masked Lapwing	Vanellus miles	1	1	T	2014	•
Masked Owl	Tyto novaehollandiae novaehollandiae	ı	Ē	en	2006	1
Masked Woodswallow	Artamus personatus	1	,	ı	1977	
Mayflies	subf. Atalophlebiinae gen. Atalophlebia			ī	1998	
McCoy's Skink	Anepischtos maccoyi	1	1	ī	2015	1
Metallic Skink	Niveoscincus metallicus	1	1	I	2014	1
Microcaddisflies	fam. Hydroptilidae gen. Acritoptila	ı		1	1998	ı
Mirror Carp*	Cyprinus carpio var. mirror	1	1	ı	1999	1
Mistletoebird	Dicaeum hirundinaceum	1		1	2015	1
Mites and Ticks	subc. Micrura infc. Acarina	1		1	1998	1
Monarch Butterfly	Danaus plexippus	ч		1	1953	1
'Morwell' Galaxias	Galaxias sp. 15		,	1	2017	



						Recorded during
Common name	Scientific name	EPBC Act	FFG Act	DSE 2013a	Most recent record	current surveys (2018/19)
Mountain Brush-tailed Possum	Trichosurus cunninghami	I	•	1	2016	-
Mountain Dragon	Rankinia diemensis	I		-	2015	1
Mountain Galaxias complex	Galaxias olidus complex	I	-	1	1988	
Murray Cod	Maccullochella peelii	<	-	VЦ	1992	1
Muscovy Duck	Cairina moschata	I	-	-	2015	-
Musk Duck	Biziura lobata	I	1	۷u	2001	1
Musk Lorikeet	Glossopsitta concinna	T	ı	I.	2017	1
Nankeen Kestrel	Falco cenchroides	1	I		2011	1
Nankeen Night Heron	Nycticorax caledonicus hillii	1	1	nt	2014	1
Narracan River Corrugated Mussel	Hyridella (Hyridella) narracanensis	I	1	1	1889	1
New Holland Honeyeater	Phylidonyris novaehollandiae	1	1	I	2019	Yes
New Zealand Mudsnail	Potamopyrgus antipodarum	I	1	1	1991	1
Noisy Friarbird	Philemon corniculatus	I	1	I	1916	1
Noisy Miner	Manorina melanocephala	1		ı	2019	Yes
Non-parasitic Lamprey	Mordacia praecox	1	1	ı	1983	1
Northern Mallard*	Anas platyrhynchos	1		ı	2015	1
Olive Whistler	Pachycephala olivacea	I	I	I	2015	1
Olive-backed Oriole	Oriolus sagittatus	I	1	ı	2017	1
Oriental Weatherloach*	Misgurnus anguillicaudatus	I	1	I	2012	1
Ornate Mountain Galaxias	Galaxias ornatus	1	1	I	2002	
Ostrich*	Struthio camelus	1	1	T	1999	1
Owlet moth	Proteuxoa marginalis	1	1	I	1944	1
Pacific Barn Owl	Tyto javanica	1	1	ı	1997	1
Pacific Black Duck	Anas superciliosa	I	1	T	2017	Yes
Painted Button-quail	Turnix varia	I		1	2012	1
Pale-headed Rosella	Platycercus adscitus	I	1	I	1977	1



ı	2011	1	1	1	Pseudechis porphyriacus	Red-bellied Black Snake
Yes	2019	1	1	1	Anthochaera carunculata	Red Wattlebird
Yes	2018			1	Vulpes vulpes	Red Fox*
•	1998	1		1	Ferrissia (Pettancylus) tasmanicus	Ramshorn snail
1	1988	1	1	1	Oncorhynchus mykiss	Rainbow Trout*
Yes	2019			1	Trichoglossus haematodus	Rainbow Lorikeet
1	1978	1		1	Merops ornatus	Rainbow Bee-eater
Yes	2019		1	1	Porphyrio porphyrio	Purple Swamphen
	2014	۷u	-	1	Ninox strenua	Powerful Owl
1	1982	•	,	1	Geotria australis	Pouched Lamprey
Yes	2018	1	,	1	Limnodynastes dumerilii dumerilii	Pobblebonk Frog
	2007	1		1	Dendrocygna eytoni	Plumed Whistling-Duck
	2017	1	1	1	Ornithorhynchus anatinus	Platypus
	1998	1	1	1	supf. Scirtoidea fam. Eucinetidae	Plate-thigh beetles
	2009	1		1	Malacorhynchus membranaceus	Pink-eared Duck
	2003	ı	1	1	Petroica rodinogaster	Pink Robin
1	2015	ı	1	1	Pycnoptilus floccosus	Pilotbird
	1987	1	1	I	fam. Sphaeriidae gen. Pisidium	Pill Clam
1	1982	I	1	1	Sus scrofa	Pig (feral)*
Yes	2019	ı	1	1	Strepera graculina	Pied Currawong
	2000	nt	1	1	Phalacrocorax varius	Pied Cormorant
	2014	1	1	1	Litoria peronii	Peron's Tree Frog
	2015	1	1	1	Falco peregrinus	Peregrine Falcon
1	2001	1	1	1	Geopelia striata	Peaceful Dove
1	1995	I	1	T	Pisidium (Euglesa) etheridgei	Pea Clam
1	2012	I	1	T	Cacomantis pallidus	Pallid Cuckoo
Recorded during current surveys (2018/19)	Most recent record	DSE 2013a	FFG Act	EPBC Act	Scientific name	Common name

ecology & heritage partners

www.ehpartners.com.au

Соттоп пате	Scientific name	EPBC Act	FFG Act	DSE 2013a	Most recent record	Recorded during current surveys (2018/19)
Red-browed Finch	Neochmia temporalis	I	1	1	2019	Yes
Red-browed Treecreeper	Climacteris erythrops	I	ı	ı	2015	1
Redfin*	Perca fluviatilis	I		1	2010	1
Red-kneed Dotterel	Erythrogonys cinctus	I		1	2009	I
Red-rumped Parrot	Psephotus haematonotus	I		I	1998	1
Red-whiskered Bulbul*	Pycnonotus jocosus	I	1	I	1977	I
Regent Honeyeater	Anthochaera phrygia	CE	-	cr	1970	1
Restless Flycatcher	Myiagra inquieta	I		I	2011	1
Riffle beetle	Simsonia wilsoni	I	1	I	1998	I
Riffle bug	Microvelia (Austromicrovelia) peramoena	I		I	1998	1
Ringed Xenica	Geitoneura acantha	I	ı	1	1950	1
River Blackfish	Gadopsis marmoratus	I	I	I	2017	I
Rock Dove*	Columba livia	I	1	I	2001	1
Rose Robin	Petroica rosea	I	1	1	2015	I
Rosella species	Platycercus sp.	I	1	1	2001	I
Rove beetles	supf. Staphylinoidea fam. Staphylinidae	I	1	1	1998	I
Royal Spoonbill	Platalea regia	I	ı	nt	2007	1
Rufous Fantail	Rhipidura rufifrons	I	1	1	2015	1
Rufous Songlark	Cincloramphus mathewsi	I	1	I	2000	I
Rufous Whistler	Pachycephala rufiventris	I	ı	1	2015	1
Rufous-bellied Pademelon	Thylogale billardierii	1	-	٢x	1830	1
Sacred Kingfisher	Todiramphus sanctus	1	1	1	2017	1
Sambar*	Cervus unicolor	1	1	ı	2016	1
Satin Bowerbird	Ptilonorhynchus violaceus	I		1	2014	T
Satin Flycatcher	Myiagra cyanoleuca	1		ı	2015	1
Satin-green Forester Moth	Pollanisus viridipulverulenta	I	ı	I	1947	I



						Recorded during
Соттоп пате	Scientific name	EPBC Act	FFG Act	2013a	Most recent record	current surveys (2018/19)
Scarlet Honeyeater	Myzomela sanguinolenta	-	1	1	2015	-
Scarlet Robin	Petroica boodang	I	-	1	2013	1
Sharp-tailed Sandpiper	Calidris acuminata	T	Ţ	I	2009	1
Sheep (feral)*	Ovis aries	I	-	I	2006	1
Shield bug	Lubentius marginellus	1	ı	I	1982	1
Shining Bronze-Cuckoo	Chrysococcyx lucidus	1	1	I	2014	1
Short-beaked Echidna	Tachyglossus aculeatus	1	ı	I	2018	Yes
Shorthead Lamprey	Mordacia mordax	1	ı	I	2017	1
Shouldered Brown Butterfly	Heteronympha penelope penelope	1	1	I	2016	•
Silky Hairstreak Butterfly	Pseudalmenus chlorinda	1		I	1927	1
Silky Hairstreak Butterfly	Pseudalmenus chlorinda zephyrus	1	×	۷u	1954	
Silver Gull	Chroicocephalus novaehollandiae	1	1	I	2002	1
Silvereye	Zosterops lateralis	1	ı	I	2017	1
Skinks	infp. Scincomorpha fam. Scincidae	1	1	I	1997	1
Soldier Flies	Stratiomyidae sp. 3 (EPA)	1	1	I	1998	•
Song Thrush*	Turdus philomelos	I	ı	I	2000	•
Sooty Owl	Tyto tenebricosa tenebricosa	I	-	٧u	2012	•
South Gippsland Spiny Crayfish	Euastacus neodiversus	1	-	en	2014	1
Southern Boobook	Ninox novaeseelandiae	1		I	2019	Yes
Southern Brown Bandicoot	Isoodon obesulus obesulus	m	-	nt	1978	•
Southern Brown Tree Frog	Litoria ewingii	1		ı	2017	
Southern Bullfrog (ssp. unknown)	Limnodynastes dumerilii	I	ı	I	2015	•
Southern Dung Beetle	Onthophagus australis	1		ı	1963	1
Southern Emu-wren	Stipiturus malachurus	1		ı	1981	1
Southern Forest Bat	Vespadelus regulus	1		I	2014	1
Southern Long-nosed Bandicoot	Perameles nasuta	I	1	1	2014	1

ecology & heritage partners

www.ehpartners.com.au

Common name	Scientific name	EPBC Act	FFG Act	DSE 2013a	Most recent record	Recorded during current surveys (2018/19)
Southern Myotis	Myotis macropus	1	1	nt	2013	-
Southern Pygmy Perch	Nannoperca australis	I	ı	ı	2017	I
Southern Shortfin Eel	Anguilla australis	-	ı	ı	2017	
Southern Toadlet	Pseudophryne semimarmorata	-		٧U	1993	I
Southern Water Skink	Eulamprus tympanum tympanum	1		-	2013	-
Spencer's Skink	Pseudemoia spenceri	1	I	ı.	1897	1
Spiny Crayfish	fam. Parastacidae gen. Euastacus	1	ı		2017	1
Spotless Crake	Porzana tabuensis	1	ı	1	1992	1
Spot-tailed Quoll	Dasyurus maculatus maculatus	m	-	en	2016	1
Spotted Galaxias	Galaxias truttaceus	1	I	Ţ	1979	1
Spotted Harrier	Circus assimilis	1	I	nt	2003	
Spotted Marsh Frog	Limnodynastes tasmaniensis	1	I	1	2018	Yes
Spotted Pardalote	Pardalotus punctatus punctatus	1	I	1	2019	Yes
Spotted Quail-thrush	Cinclosoma punctatum	1	ı	nt	2016	1
Spotted Tilapia*	Pelmatolapia mariae	1	I	I	1994	
Spotted Turtle-Dove*	Streptopelia chinensis	1	ı	1	2017	1
Straw-necked Ibis	Threskiornis spinicollis	1	I	ı	2014	
Striated Fieldwren	Calamanthus fuliginosus	1	I	1	1981	
Striated Pardalote	Pardalotus striatus	1	I	1	2019	Yes
Striated Thornbill	Acanthiza lineata	1	I	ı	2019	Yes
Striped Marsh Frog	Limnodynastes peronii	1	1	1	2018	Yes
Stubble Quail	Coturnix pectoralis	1	1	1	2001	1
Sugar Glider	Petaurus breviceps	1	1	1	2018	Yes
Sulphur-crested Cockatoo	Cacatua galerita	1	I	ı	2017	1
Superb Fairy-wren	Malurus cyaneus				2019	Yes
Superb Lyrebird	Menura novaehollandiae	1	1		2019	Yes



Common name Swamp Harrier	Scientific name Circus approximans	EPBC Act	FFG Act	DSE 2013a	Most recent record	Recorded during current surveys (2018/19) Yes
Swamp Harrier Swamp Rat	Circus approximans Rattus lutreolus			1 1	2014	Yes
Swamp Skink	Lissolepis coventryi		-	۷u	2007	I
Swift Parrot	Lathamus discolor	CE	L	en	1980	•
Tawny Frogmouth	Podargus strigoides	T	-	-	2019	Yes
Tench*	Tinca tinca	1	1	T	1913	1
Tiger Snake	Notechis scutatus	1	1	1	2014	1
Tree Martin	Petrochelidon nigricans	1	I.	ı	2010	1
Varied Sittella	Daphoenositta chrysoptera	1	1	1	2015	1
Varied Swordgrass Brown	Tisiphone abeona	T	ı	ı	2012	T
Verreaux's Tree Frog	Litoria verreauxii verreauxii	1	ı	I	2018	Yes
Victorian Smooth Froglet	Geocrinia victoriana	1	1	1	2016	1
Water Dragon	Intellagama lesueurii	1	1	1	2005	1
Water Rat	Hydromys chrysogaster	1	ı	I	2013	1
Water Snipe-flies	supf. Tabanoidea fam. Athericidae		1	T	1998	
Weasel Skink	Saproscincus mustelinus	1	ı	I	2015	1
Wedge-tailed Eagle	Aquila audax	ı		1	2015	ı
Weebill	Smicrornis brevirostris	1	1	1	2001	1
Welcome Swallow	Hirundo neoxena	1	1	1	2017	Yes
Western Carp Gudgeon (Species Complex)	Hypseleotris klunzingeri	1	ı	I	1999	
Whirligig beetle	Macrogyrus (Tribologyrus) australis		1	1	1980	
Whistling Kite	Haliastur sphenurus	1	ı	I	2014	1
White-backed Swallow	Cheramoeca leucosternus		1	1	1942	1
White-bellied Cuckoo-shrike	Coracina papuensis	1	I	I	1999	ı
White-bellied Sea-Eagle	Haliaeetus leucogaster	1	–	Ч	2014	1
White-browed Scrubwren	Sericornis frontalis		ı	I	2019	Yes



Common name	Scientific name	EPBC Act	FFG Act	DSE 2013a	Most recent record	Recorded during current surveys (2018/19)
White-browed Treecreeper	Climacteris affinis	1	-	٧u	2004	•
White-browed Woodswallow	Artamus superciliosus	I	ı	ı	1978	I
White-eared Honeyeater	Lichenostomus leucotis	I		I	2017	1
White-faced Heron	Egretta novaehollandiae	I	ı	I	2017	I
White-footed Dunnart	Sminthopsis leucopus	I	L	nt	2017	1
White-fronted Chat	Epthianura albifrons	I	ı	I	2009	1
White-lipped Snake	Drysdalia coronoides	I		I	2014	I
White-naped Honeyeater	Melithreptus lunatus	I	ı	I	2016	1
White-necked Heron	Ardea pacifica	I	1	I	2011	1
White-plumed Honeyeater	Lichenostomus penicillatus	I	1	I	2019	Yes
White's Skink	Liopholis whitii	I	1	I	2013	1
White-striped Freetail Bat	Tadarida australis	I	1	T	2018	Yes
White-throated Gerygone	Gerygone olivacea	1	1	T	1978	1
White-throated Needletail	Hirundapus caudacutus	I	1	vu	2007	1
White-throated Nightjar	Eurostopodus mystacalis	I	1	I	2015	1
White-throated Treecreeper	Cormobates leucophaeus	1	ı	I	2019	Yes
White-winged Chough	Corcorax melanorhamphos	1	ı	I	2000	•
White-winged Triller	Lalage sueurii	I	1	I	2010	1
Willie Wagtail	Rhipidura leucophrys	I	1	I	2019	Yes
Wonga Pigeon	Leucosarcia melanoleuca	I	1	I	2016	1
Yellow Thornbill	Acanthiza nana	1	1	1	2019	Yes
Yellow-bellied Glider	Petaurus australis	1	I	I	2012	•
Yellow-billed Spoonbill	Platalea flavipes	I	1	I	2019	Yes
Yellow-faced Honeyeater	Lichenostomus chrysops	I	1	I	2019	Yes
Yellow-rumped Thornbill	Acanthiza chrysorrhoa	1	1	I	2019	Yes
Yellow-tailed Black-Cockatoo	Calyptorhynchus funereus	I	1	ı	2019	Yes



Yellow-tufted Honeyeater	Common name
Lichenostomus melanops	Scientific name
I	EPBC Act
1	FFG Act
I	DSE 2013a
2004	Most recent record
1	Recorded during current surveys (2018/19)



Appendix 3.2 – Significant Fauna Species

Table A2.2. Significant fauna within 10 kilometres of the study area.

their likelihood of occurrence. The likelihood of occurrence rankings for each of the threatened species are: Habitat characteristics of significant fauna species previously recorded within 10 kilometres of the study area, or that may potentially occur within the study area were assessed to determine

Z	RA	Ś	ΕZ	CR	RX	EX	ź	D	FFG	Ŧ				
-	r		2	~	~		NAP	DSE	Ġ	EPBC	4	ω	2	ц
Near threatened	Rare	Vulnerable	Endangered	Critically endangered	Regionally extinct	Extinct	National Action Plan (Cogger <i>et al.</i> 1993; Garnet and Crowley 2000; Maxwell <i>et al.</i> 1996)	Advisory List of Threatened Vertebr.	Flora and Fauna Guarantee Act 1988 (FFG Act)	Environment Protection and Biodiversity Conservation Act 1999 (EPBC Act)	Unlikely	Low Likelihood	Moderate Likelihood	High Likelihood
							993; Garnet and Crowley 2000	ate Fauna in Victoria (DSE 2013	3 (FFG Act)	rsity Conservation Act 1999 (EF	 No previous records of the species in the local area; and/or, The species may fly over the study area when moving betwee Out of the species' range; and/or, No suitable habitat present. 	 The species is likely to visi There are only limited or h The study area contains fe 	 The species is likely to visi Previous records of the sp The study area contains sc 	 Known resident in the study area based on site observation Recent records (i.e. within five years) of the species in The study area contains the species' preferred habitat.
		*	#	_		DD	0; Maxw	3a); Advis		PBC Act)	e species he study and/or, nt.	t the stuc nistorical ew or no	t the stuc vecies in t ome char	dy area b 1 five yea 1e specie
		Additional information from the Victorian Fauna Database	Listed on the Protected Matters Search Tool	Invalid or ineligible for listing under the FFG Act	Listed as threatened under FFG Act	Data deficient (insufficiently or poorly known	ell <i>et al.</i> 1996)	Advisory List of Threatened Vertebrate Fauna in Victoria (DSE 2013a); Advisory List of Threatened Invertebrate Fauna in Victoria (DSE 2009)			No previous records of the species in the local area; and/or, The species may fly over the study area when moving between areas of more suitable habitat; and/or, Out of the species' range; and/or, No suitable habitat present.	The species is likely to visit the study area occasionally or opportunistically whilst en route to more suitable sites; and/or, There are only limited or historical records of the species in the local area (i.e. more than 20 years old); and/or, The study area contains few or no characteristics of the species' preferred habitat.	The species is likely to visit the study area regularly (i.e. at least seasonally); and/or, Previous records of the species in the local area (DELWP 2018a); and/or, The study area contains some characteristics of the species' preferred habitat.	Known resident in the study area based on site observations, database records, or expert advice; and/or, Recent records (i.e. within five years) of the species in the local area (DELWP 2018a); and/or, The study area contains the species' preferred habitat.

Б B

Conservation dependent

least concern

ecology & heritage

A LALL LAND							
Common Name	Scientific Name	Last Documented Record (VBA)	# Records (VBA)	EPBC Act	FFG ACT	DSE (2013)	Likelihood of occurrence within the study area
	NATIONAL SIGNIFICANCE	CANCE					
		2009 (Morwell Bridge – Birdline					
			F	2	ſ	2	Ĺ
Australian Grayling	Prototroctes maraena	1981	2	Ś	-	Ś	4
Australian Painted Snipe	Rostratula australis #	I	Ц	Ś	—	CR	4
Broad-toothed Rat	Mastacomys fuscus mordicus #	ı	1	۲ ۷	-	EZ	4
Curlew Sandpiper	Calidris ferruginea #	I	1	CR	I	EZ	4
Dwarf Galaxias	Galaxiella pusilla	2012	7	Ś	—	EZ	ω
Eastern Curlew	Numenius madagascariensis #	ı	1	CR	I	۲ U	4
Eastern Quoll	Dasyurus viverrinus	I	1	ΕN	—	RX	4
Greater Glider	Petauroides Volans	2012	25	۲U	I	V U	2
Grey-headed Flying-fox	Pteropus poliocephalus #	I	I	Ś	—	Ś	2
Growling Grass Frog	Litoria raniformis	2010	15	۷U	—	EN	1
Long-nosed Potoroo	Potorous tridactylus tridactylus	I	1	۲U	—	NT	4
Painted Honeyeater	Grantiella picta #	I	1	Ś	-	Ś	4
Regent Honeyeater	Anthochaera phrygia #	I	1	CR	–	CR	4
Smoky Mouse	Pseudomys fumeus #	I	Ц	ΕZ	-	EZ	4
Southern Brown Bandicoot	Isoodon obesulus obesulus	1978	4	ΕZ	–	N	ω
Spot-tailed Quoll	Dasyurus maculatus maculatus #	I	З	EN	—	EZ	4
Swift Parrot	Lathamus discolor	1977	З	CR	—	EN	4
	STATE SIGNIFICANCE	NCE					
Australasian Shoveler	Anas rhynchotis	2007	25	I	ı	Ś	2
					-		

Biodiversity Assessment for the proposed Delburn Wind Farm, Gippsland, Victoria

ecology & heritage

e latitited							
Common Name	Scientific Name	Last Documented Record (VBA)	# Records (VBA)	EPBC Act	FFG ACT	DSE (2013)	Likelihood of occurrence within the study area
Black Falcon	Falco subniger	2000	4	I	I	۷U	2
Blue-billed Duck	Oxyura australis	2014	26	I	-	ΕZ	2
Brown Treecreeper (south-eastern ssp.)	Climacteris picumnus victoriae	1916	1	I	I	N	4
Brush-tailed Phascogale	Phascogale tapoatafa	1932	ω	I	—	Ś	4
Caspian Tern	Hydroprogne caspia	1978	2	1	-	TN	4
Chestnut-rumped Heathwren	Calamanthus pyrrhopygius	1998	1	1	-	Ś	4
Common Bent-wing Bat	Miniopterus schreibersii	1971	2	1	-	1	4
Common Sandpiper	Actitis hypoleucos	1993	1	1	1	Ś	4
Diamond Firetail	Stagonopleura guttata	1998	2	1	-	T	4
Eastern Great Egret	Ardea modesta	2013	54	1	-	Ś	Ц
Freckled Duck	Stictonetta naevosa	2007	ц	1	1	Ξ	ω
Freshwater Catfish	Tandanus tandanus	1993	1	I	-	ĒZ	4
Gippsland Burrowing Crayfish	Engaeus hemicirratulus	1999	ц	1	1	ΕZ	2
Glossy Grass Skink	Pseudemoia rawlinsoni	2008	2	1	1	Ś	2
Grey Goshawk	Accipiter novaehollandiae novaehollandiae	2000	8	1	-	Ś	2
Gull-billed Tern	Gelochelidon nilotica macrotarsa	1978	1	1	-	ĒZ	ω
Hardhead	Aythya australis	2014	51	1	1	Ś	Ч
Hooded Robin	Melanodryas cucullata cucullata	1999	ц	1	-	T	ω
Intermediate Egret	Ardea intermedia	1980	4	I	-	Ē	ω
Lace Monitor	Varanus varius	2016	11	1	1	ΕZ	Ц
Lewin's Rail	Lewinia pectoralis pectoralis	1997	2	1	-	5	2
Little Bittern	Ixobrychus minutus dubius	2014	1	1	-	ĒZ	2

Biodiversity Assessment for the proposed Delburn Wind Farm, Gippsland, Victoria

ecology & heritage

Common Name	Scientific Name	Last Documented Record (VBA)	# Records (VBA)	EPBC Act	FFG ACT	DSE (2013)	Likelihood of occurrence within the study area
Little Egret	Egretta garzetta nigripes	1999	σ	I	-	EZ	2
Masked Owl	Tyto novaehollandiae novaehollandiae	2006	Ъ	I	-	ĒZ	2
Musk Duck	Biziura lobata	2001	23	I	1	Ś	2
Narracan Burrowing Crayfish	Engaeus phyllocercus	2011	1	I	-	EZ	ω
Powerful Owl	Ninox strenua	2013	22	I	–	۲ ا	1
South Gippsland Spiny Crayfish	Euastacus neodiversus	2012	1	I	-	EZ	2
Southern Toadlet	Pseudophryne semimarmorata	1977	6	I	I	۷U	ω
Strzelecki Burrowing Crayfish	Engaeus rostrogaleatus	1999	Ц	I	–	EN	2
Swamp Skink	Lissolepis coventryi	2007	1	I	F	۷U	2
White-bellied Sea-Eagle	Haliaeetus leucogaster	2014	6	I	-	Ś	2
White-browed Treecreeper	Climacteris affinis	2004	1	I	F	٧U	2
White-footed Dunnart	Sminthopsis leucopus	2007	1	I	–	NT	4
White-throated Needletail	Hirundapus caudacutus	2001	64	I	I	۷U	1
	REGIONAL SIGNIFICANCE	ANCE					
Azure Kingfisher	Alcedo azurea	2015	б	1	1	NT	2
Emu	Dromaius novaehollandiae	2000	6	I	I	NT	4
Latham's Snipe	Gallinago hardwickii	2014	11	I	I	NT	1
Nankeen Night Heron	Nycticorax caledonicus hillii	2014	7	1	1	NT	1
Pectoral Sandpiper	Calidris melanotos	1993	1	1	1	NT	4
Pied Cormorant	Phalacrocorax varius	2000	20	ı	1	NT	4
Royal Spoonbill	Platalea regia	2007	13	I	1	N	4
Spotted Harrier	Circus assimilis	2003	2	I	1	N	ω
Spotted Harrier	Circus assimilis	2003	2	1		1	

Biodiversity Assessment for the proposed Delburn Wind Farm, Gippsland, Victoria



Common Name	Scientific Name	Last Documented Record (VBA)	# Records (VBA)	EPBC Act	FFG ACT	DSE (2013)	Likelihood of occurrence within the study area
Spotted Quail-thrush	Cinclosoma punctatum	1979	4	I	I	NT	4
Data source: Victorian Biodiversity Atlas (DELWP 2018a); Protected Matters Search Tool (DAWE 2020a).	Protected Matters Search Tool (DAWE 2020a).						

Taxonomic order: Mammals (Strahan 1995 in Menkhorst and Knight 2004); Birds (Christidis and Boles, 2008); Reptiles and Amphibians (Cogger et al. 1983 in Cogger 1996); Fish (Nelson 1994).



APPENDIX 4 - NATIVE VEGETATION REMOVAL REPORTS



Appendix 4.1 – Scenario 1: Native Vegetation Removal Report

Scenario test - native vegetation removal

This report provides offset requirements for internal testing of different proposals to remove native vegetation. This report DOES NOT support an application to remove, destroy or lop native vegetation under Clause 52.16 or 52.17 of planning schemes in Victoria. A report must be obtained from the Department of Environment, Land, Water and Planning (DELWP).

Date of issue: Time of issue:		Report ID: Scenario Testing
Project ID	EHP10745 Delburn VG94 noBuffer	

Assessment pathway

Assessment pathway	Detailed Assessment Pathway
Extent including past and proposed	15.604 ha
Extent of past removal	0.000 ha
Extent of proposed removal	15.604 ha
No. Large trees proposed to be removed	96
Location category of proposed removal	Location 3 The native vegetation is in an area where the removal of less than 0.5 hectares could have a significant impact on habitat for one or more rare or threatened species. The native vegetation is also in an area mapped as an endangered Ecological Vegetation Class (as per the statewide EVC map).
1. Location map	

Scenario test - native vegetation removal

Offset requirements if a permit is granted

Any approval granted will include a condition to obtain an offset that meets the following requirements:

General offset amount ¹	0.517 general habitat units	
Vicinity	West Gippsland Catchment Management Authority (CMA) or Latrobe City, South Gippsland Shire Council	
Minimum strategic biodiversity value score ²	0.259	
Large trees*	9 large trees	
Species offset amount ³	10.995 species units of habitat for Strzelecki Gum, Eucalyptus strzeleckii	
Large trees*	87 trees	
* The total number of large trees that the offset must protect	96 large trees to be protected in either the general, species or combination across all habitat units protected	

NB: values within tables in this document may not add to the totals shown above due to rounding

Appendix 1 includes information about the native vegetation to be removed

Appendix 2 includes information about the rare or threatened species mapped at the site.

Appendix 3 includes maps showing native vegetation to be removed and extracts of relevant species habitat importance maps



¹ The general offset amount required is the sum of all general habitat units in Appendix 1.

² Minimum strategic biodiversity score is 80 per cent of the weighted average score across habitat zones where a general offset is required

³ The species offset amount(s) required is the sum of all species habitat units in Appendix 1.



Appendix 4.2 – Scenario 2: Native Vegetation Removal Report

Scenario test - native vegetation removal

This report provides offset requirements for internal testing of different proposals to remove native vegetation. This report DOES NOT support an application to remove, destroy or lop native vegetation under Clause 52.16 or 52.17 of planning schemes in Victoria. A report must be obtained from the Department of Environment, Land, Water and Planning (DELWP).

Date of issue: Time of issue:		Report ID: Scenario Testing
Project ID	EHP10745_Delburn_VG94_w17mBuffer	

Assessment pathway

Assessment pathway	Detailed Assessment Pathway
Extent including past and proposed	41.412 ha
Extent of past removal	0.000 ha
Extent of proposed removal	41.412 ha
No. Large trees proposed to be removed	154
Location category of proposed removal	Location 3 The native vegetation is in an area where the removal of less than 0.5 hectares could have a significant impact on habitat for one or more rare or threatened species. The native vegetation is also in an area mapped as an endangered Ecological Vegetation Class (as per the statewide EVC map).
1. Location map	

Scenario test - native vegetation removal

Offset requirements if a permit is granted

Any approval granted will include a condition to obtain an offset that meets the following requirements:

General offset amount ¹	0.509 general habitat units	
Vicinity	West Gippsland Catchment Management Authority (CMA) or Latrobe City, South Gippsland Shire Council	
Minimum strategic biodiversity value score ²	0.265	
Large trees*	6 large trees	
Species offset amount ³	 7.084 species units of habitat for Grey Goshawk, Accipiter novaehollandiae novaehollandiae 32.331 species units of habitat for Strzelecki Gum, Eucalyptus strzeleckii 	
Large trees*	148 trees	
* The total number of large trees that the offset must protect	154 large trees to be protected in either the general, species or combination across all habitat units protected	

NB: values within tables in this document may not add to the totals shown above due to rounding

Appendix 1 includes information about the native vegetation to be removed

Appendix 2 includes information about the rare or threatened species mapped at the site.

.U. 5 /

Appendix 3 includes maps showing native vegetation to be removed and extracts of relevant species habitat importance maps

¹ The general offset amount required is the sum of all general habitat units in Appendix 1.

² Minimum strategic biodiversity score is 80 per cent of the weighted average score across habitat zones where a general offset is required

³ The species offset amount(s) required is the sum of all species habitat units in Appendix 1.