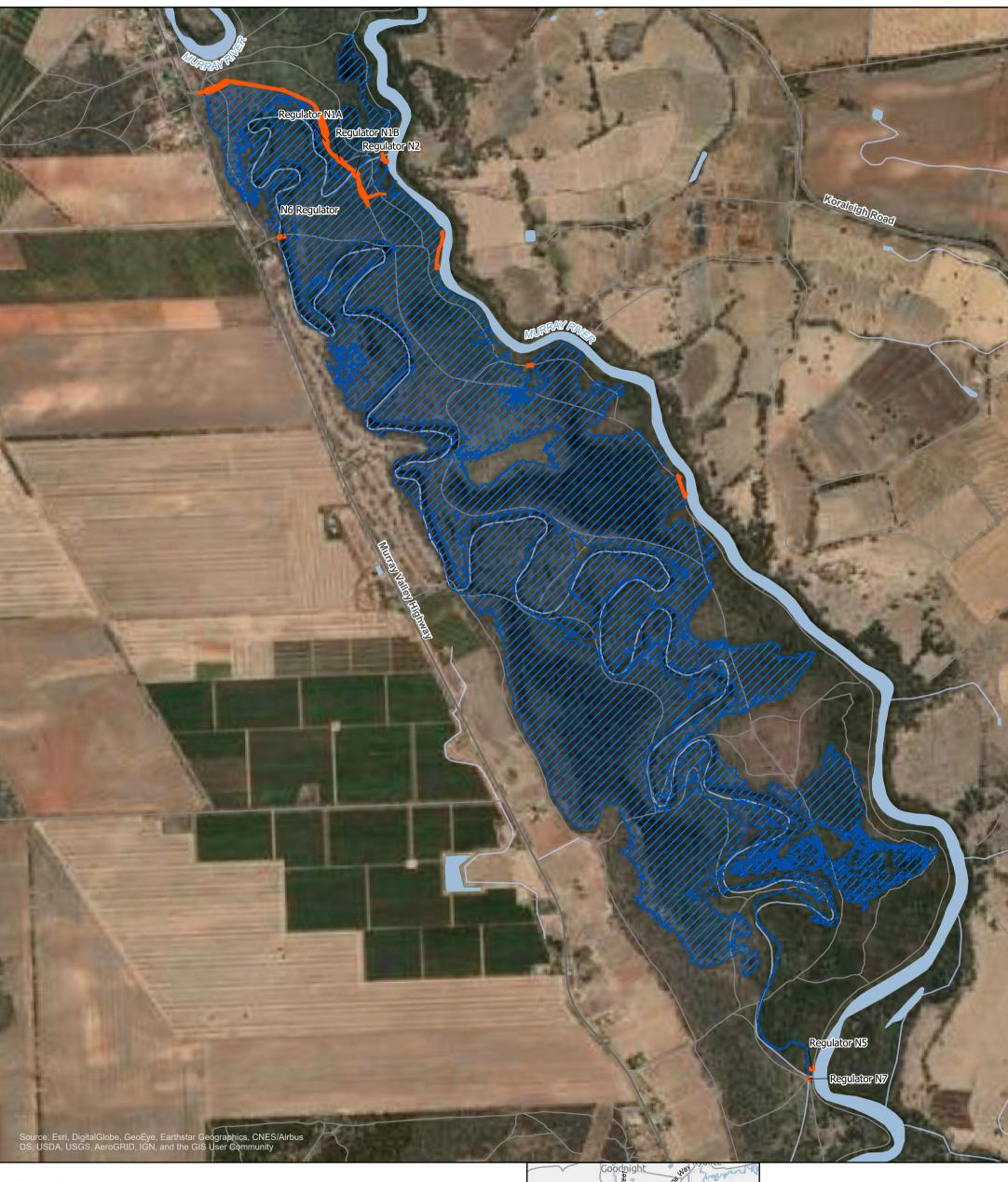
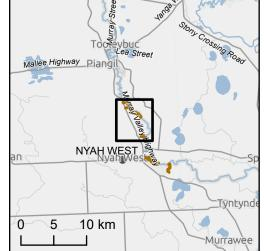

Inundation area VMFRP







66R8



DATA SOURCES
Aerial Image: Credits on Map;
© Commonwealth of Australia (Geoscience Australia) 2006
Geodata Topo 250k Series 3; Vicmap Data © State of Victoria 2019; GHD 2020; Jacobs 2020.

COPYRIGHT: The concepts and information contained in this document are the copyright of Jacobs. Use or copying of the document in whole or in part without the written permission of Jacobs constitutes an infringement of copyright. Jacobs does not warrant that this document is definitive nor free of error and does not accept liability for any loss caused or arising from reliance upon information provided herein.