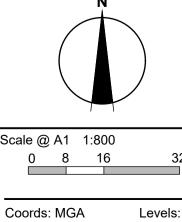
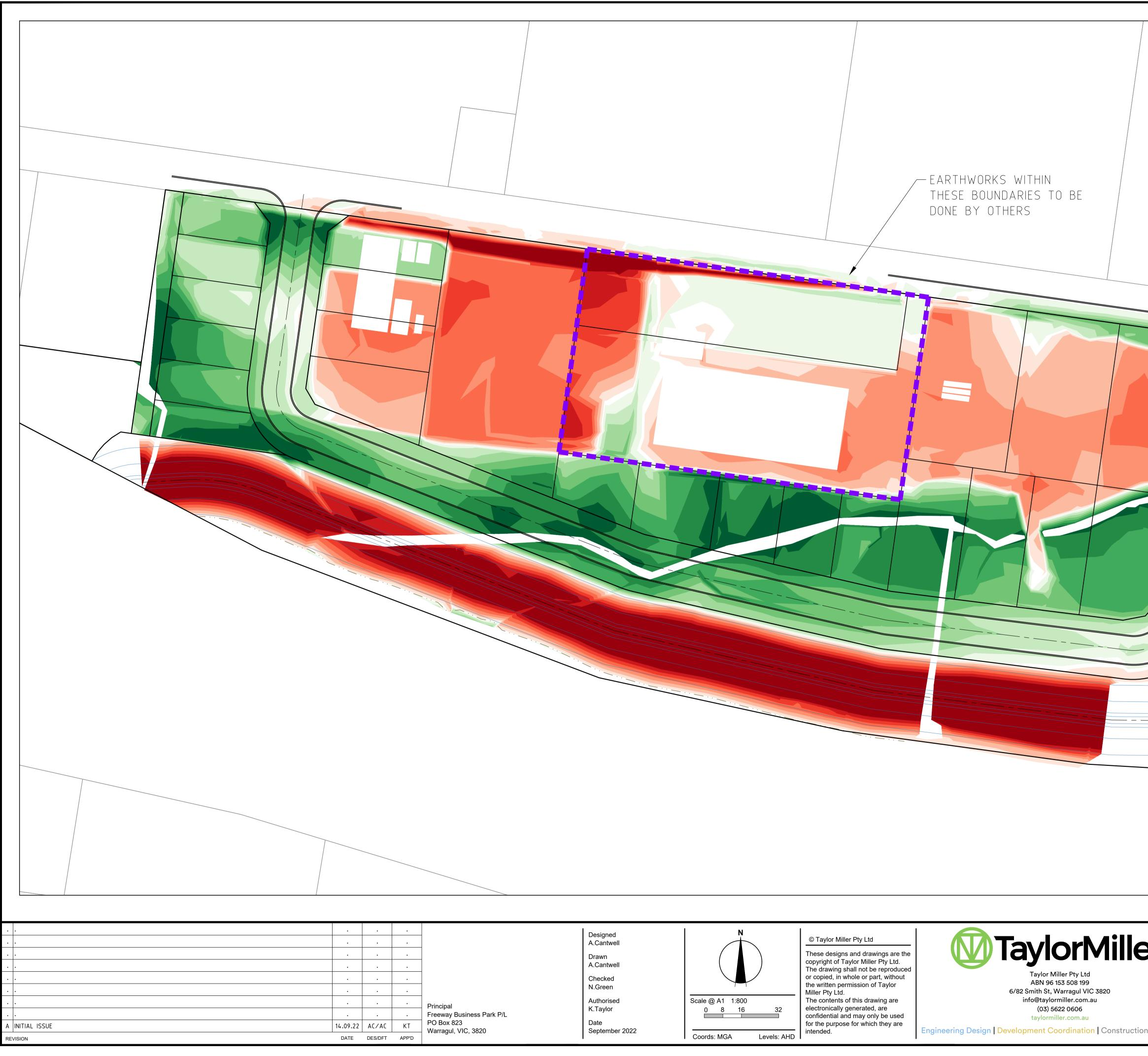


	•	•	•	•	•	
2022	•	•	•	•	•	
· · · ·		•	•	•	•	
	•	•		•	•	Principal
	•	•		•	•	Freeway Busine
	A	INITIAL ISSUE	14.09.22	AC/AC	КТ	Principal Freeway Busine PO Box 823 Warragul, VIC, 3
	RE	VISION	DATE	DES/DFT	APP'D	Wanagai, Vio, (





Designed A.Cantwell Drawn A.Cantwell Checked N.Green		© Taylor Miller Pty Ltd These designs and drawings are the copyright of Taylor Miller Pty Ltd. The drawing shall not be reproduced or copied, in whole or part, without the written permission of Taylor Miller Pty Ltd.	Taylor Miller Pty Ltd ABN 96 153 508 199 6/82 Smith St, Warragul VIC 3820
Authorised	Scale @ A1 1:800	The contents of this drawing are	info@taylormiller.com.au
K.Taylor	0 8 16 32	electronically generated, are	(03) 5622 0606
Date September 2022		confidential and may only be used for the purpose for which they are intended.	taylormiller.com.au Engineering Design Development Coordination Construction Manage
	Coords: MGA Levels: AHD		

COLOUR	RANGE	TYPE
	>3.00 2.50m - 3.00m 2.00m - 2.50m 1.50m - 2.00m 1.00m - 1.50m 0.50m - 1.00m 0.05m - 0.50m 0.05m - 0.50m 0.50m - 1.00m 1.00m - 1.50m	CUT CUT CUT CUT CUT CUT FILL FILL
	1.50m - 2.00m 2.00m - 2.50m 2.50m - 3.00m >3.00m	FILL FILL FILL

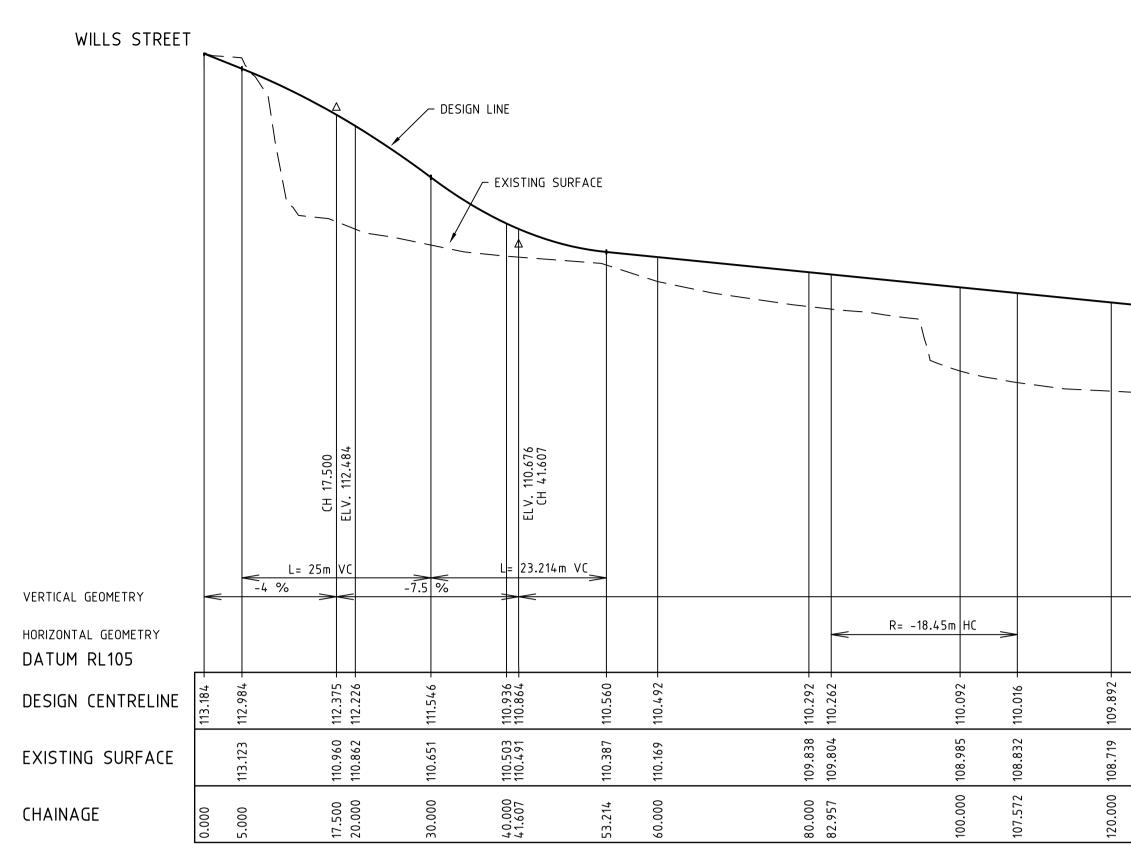
WILLS STREET INDUSTRIAL ESTATE

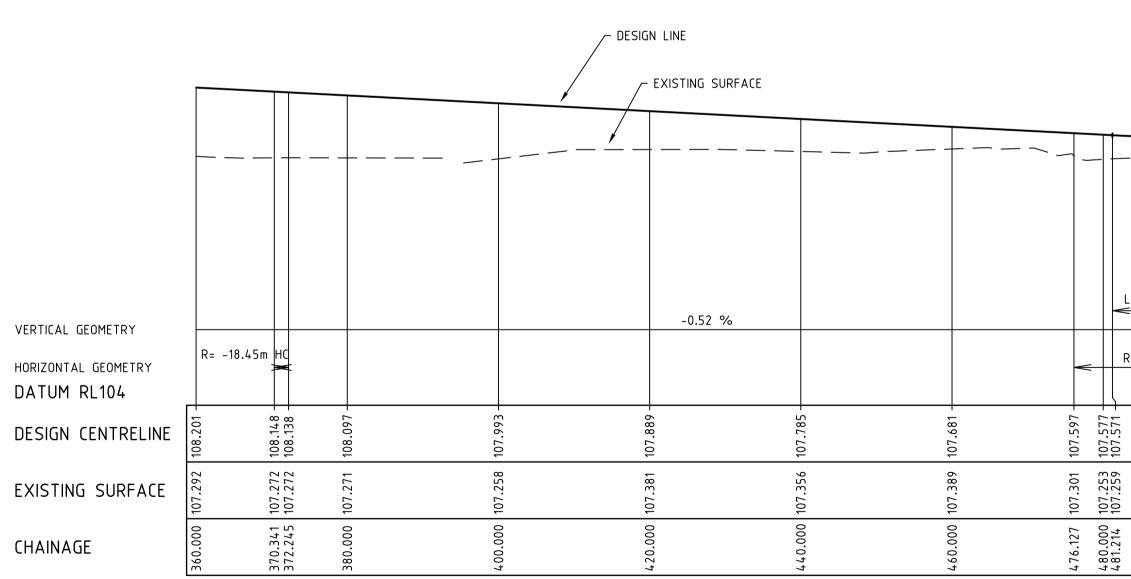
EARTHWORKS BAW BAW SHIRE COUNCIL MASTER PLANNING CUT & FILL PLAN

Drawing No. 19027-MP-LAY2 Sheet No. 02 of 12

on Management

FOR APPROVAL





- wills street, warragul\19027 - general\dwgs\19027-mp

•		•	•	•	
•		•	•	•	
•		•	•	•	
•		•	•	•	
•		•	•	•	
•		•	•	•	
•		•	•	•	Principal
•		•	•	•	Freeway Business Park P/L
А	INITIAL ISSUE	14.09.22	AC/AC	КT	PO Box 823 Warragul, VIC, 3820
RE	VISION	DATE	DES/DFT	APP'D	

I:\work\19027

				212.214	108.970							
				CH				/1/-				
-1 %				>	<			-0.52 %				
							R= -18.45m HC					
- 248.201	109.692 -	6 7.	109.292 -	109.092 -	108.929 -	108.825 -	108.724 - 108.724 - 108.709 - 108.709	108.617 -	108.513 -	108.409 -	108.305 -	108.201 -
108./19	9	м, ·	108.1 2	107.504 107.535	275.701		107.093 107.092 107.121	107.287	107.471	107.243	107.290	107.292
000.021	140.000	0.	180.000	200.000	220.000	240.000	259.524 260.000 262.280	280.000	300.000	320.000	340.000	360.000

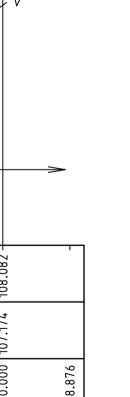
KEN STEPHENS DRIVE LONGITUDINAL SECTION

	CH 496.508 RL 107.531									
					·				~	۲ V
L	= 27.059m VC	~>			0	.4 %				
R	R= -20m HC						R= -20m	HC		
107.571 -	107.532 - 107.531 - 107.533 -	107.555 -	107.602 -	107.682 -	107.762 -	107.842-	107.910 - 107.922 -	107.956 -	108.002 -	108.082 -
107.259	107.250 107.243 107.186	107.121	107.070	106.982	106.689	106.672	106.799	106.701	106.774	107.174
481.214	494.744 495.795 500.000	508.273	520.000	540.000	560.000	580.000	597.093	608.522	620.000	640.000

KEN STEPHENS DRIVE LONGITUDINAL SECTION

Designed A.Cantwell		© Taylor Miller Pty Ltd	
Drawn A.Cantwell		These designs and drawings are the copyright of Taylor Miller Pty Ltd. The drawing shall not be reproduced	
Checked		or copied, in whole or part, without	Taylor Miller Pty Ltd
N.Green		the written permission of Taylor Miller Pty Ltd.	ABN 96 153 508 199 6/82 Smith St, Warragul VIC 3820
Authorised	Scale @ A1 H1:500 V1:50	The contents of this drawing are	info@taylormiller.com.au
K.Taylor	0 5 10 20	electronically generated, are confidential and may only be used	(03) 5622 0606 taylormiller.com.au
Date	0 0.5 1 2	for the purpose for which they are	
September 2022	Coords: MGA Levels: AHD	intended.	Engineering Design Development Coordination Construction

<u>LEGEND</u>
— — — EXISTING SURFACE
DESIGN LINE



WILLS STREET


er.	WILLS STREET INDUSTRIAL ESTATE EARTHWORKS BAW BAW SHIRE COUNCIL MASTER PLANNING KEN STEPHENS DRIVE - LONGITUDINAL SECTION	
	Drawing No. 19027-MP-LS1 Sheet No. 03 of 12	Rev A
ion Management	FOR APPROVAL	

LEGEND — — EXISTING SURFACE — — DESIGN LINE — — FUTURE DESIGN LIN						
EAST		KI	EN STEPHENS DRIVE			
DATUM RL104 DESIGN CENTRELINE EXISTING SURFACE CHAINAGE	-24.950 -23.450 107.523 107.523 107.696 107.696	106.472 106.510 106.588	-12.500 106.662 107.839	-6.100 106.690 107.641 -6.100 106.692 107.751 -6.100	-1.550 106.713 107.979 -0.050 106.457 108.016 0.0000 106.441 108.018 108.018 108.018	5.231 106.829 108.184
DATUM RL104 DESIGN CENTRELINE EXISTING SURFACE CHAINAGE			60.000 109.040 108.300		71.264 109.051 108.300	74.252 109.054 108.499
 			· · · · · ·		Designed A.Cantwell Drawn A.Cantwell	

1\190	· .	•	•	•	
arragul\190		•	•	•	
et, wa			•	•	
- wills stre		•	•	•	Principal
		•	•	٠	Principal Freeway Business Park P/L
work\19027	A INITIAL ISSUE	14.09.22	AC/AC	КT	PO Box 823 Warragul, VIC, 3820
work	REVISION	DATE	DES/DFT	APP'D	

•

0 107.641	3 107.979 7 108.016 7 108.018	9 108.184	.7 108.189	4 108.192	0 108.300	0 108.300	0 108.300 FOR CONTINUATION	
0 106.690 106.691 0 106.692	106.713 106.457 106.441	106.82	106.94	107.864	108.53(108.85(108.950 _0W	
200			C		6	0	BEL	
		CROSS SECTION A		31.261	34.249	40.000	CEE BEL	
	300	<u>ن</u>		498	34.249		600	009
	-1.550	<u>ن</u>		157 108.498	34.249		.160 108.600 (43.500 SEE BEL	.158 108.600
		<u>ن</u>		0.000 109.157 108.498 31.261	34.249	.230 109.149 108.497	109.160 108.600 SEE BEL	115.870 109.158 108.600



Designed A.Cantwell Drawn A.Cantwell Checked N.Green Authorised K.Taylor Date September 2022	Scale @ A1 H1:100 V1:50 0 1 2 4 0 0.5 1 2 Coords: MGA Levels: AHD	© Taylor Miller Pty Ltd These designs and drawings are the copyright of Taylor Miller Pty Ltd. The drawing shall not be reproduced or copied, in whole or part, without the written permission of Taylor Miller Pty Ltd. The contents of this drawing are electronically generated, are confidential and may only be used for the purpose for which they are intended.	Engineering Design Development Coordination Construction Management
---	--	---	--

FOR APPROVAL

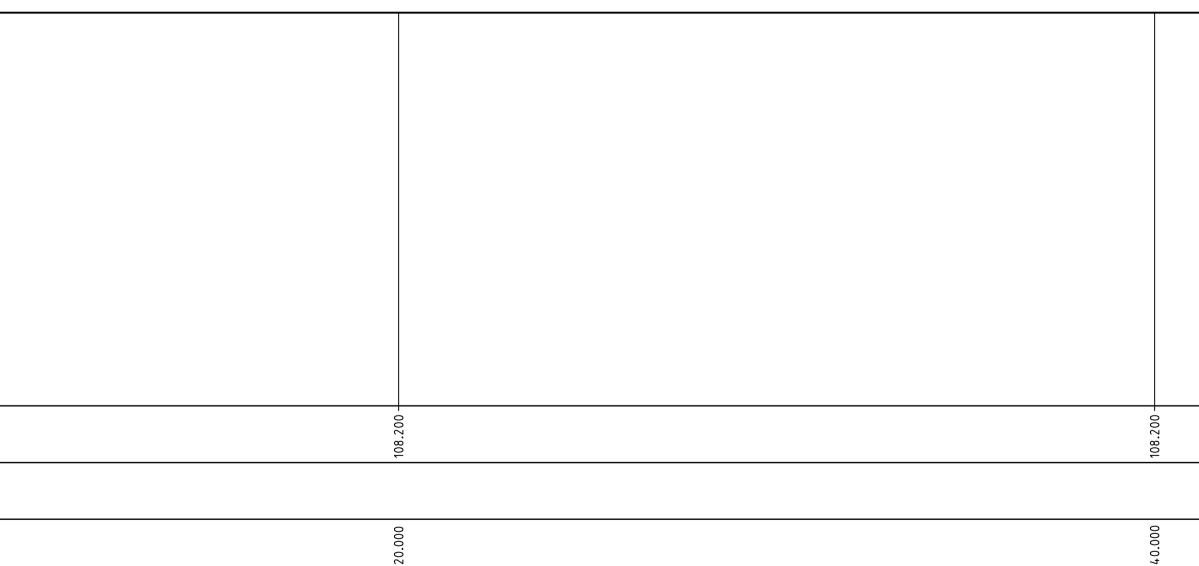
•

LEGEND — — — EXISTING SURFACE — — DESIGN LINE						
FUTURE DESIGN LINE	J 	 			 	
DATUM RL104 DESIGN CENTRELINE	108.600				 	
EXISTING SURFACE	109.158 10 109.158 10				 	
CHAINAGE	115.870 10					
DATUM RL104 DESIGN CENTRELINE	108.200	 		108.200	 	
EXISTING SURFACE	108			108		
CHAINAGE	186.540			200.000		
	~					
•			•	• •		

· · ·		Designed A.Cantwell Drawn A.Cantwell Checked N.Green Authorised K.Taylor Date September 2022	copyright of Taylor	A drawings are the r Miller Pty Ltd. not be reproduced e or part, without usion of Taylor his drawing are erated, are hay only be used has drawing be used has drawing are has drawing
REVISION	DATE DES/DFT APP'D		I Coords: MGA Levels: AHD I	

108 600 -		108.600 -	109.200 -	109.200 -		
676 01		109.262	109.259	109.251		
000 071		156.223	157.337	160.000		
、	_	~	-	~		

CROSS SECTION A




CROSS SECTION A

	180.000	186.540 109.200 109.200 SEE BELOW FOR CONTINUATION
		00 108.200 SHEET 19027-MP-XS3 FOR CONTINUATION
		257.200 108.200 - SEE SHEET 19027-MF
•		
•	WILLS STREET INDUSTRIAL EST EARTHWORKS BAW BAW SHIRE COUNCIL MASTER PLANNING CROSS SECTIONS - 2	

FOR APPROVAL

				/
DATUM RL104				
DESIGN CENTRELINE	109.200 -	109.200 -		
EXISTING SURFACE				
	0	00		
HAINAGE	257.200	260.000		



. .

. .

.

.

.

•

•

•

14.09.22 AC/AC KT DATE DES/DFT APP'D

•

.

•

•

•

•

•

.

.

.

•

•

	•
	•
	•
	•
	•
	•
	INITIAL ISSUE
E	VISION

Principal
Freeway Business Park P/L
PO Box 823
Warragul, VIC, 3820

.

109.200 -	109.200 -	109.200 -
109.544	110.274	110.316
280.000	300.000 110.274	305.147 306.244

109.750	109.750	109.750	109.750	109.750	109.750	110.000
110.383	10.4.48	110.526	110.447	110.609	110.627	110.651
13.36	20.000	33.081	4 0.000	60.000	62.249 1	65.249
ň	m	m	m	 m	36	θ

								DE	KISTING SURFACE ESIGN LINE JTURE DESIGN LINE
/									
							NOI		
							NUATIC		
	.200			.200	.200		CONTII		
	544 109			274 109	316 109		383 109 V FOR		
	000 109.			110.3	14.7 110.3		BELOW		
	280.(300.0	305.2		313.3 SEE		
	CROSS	SECTION A							
									_
									CONTINUATION
									ONTINU
									FOR C
									-XS4
09.750 -	09.750				09.750 -	10.000		10.000	10.000 -
0.526	0.447				0.609 1	0.651		0.836	0.835 190
3.081	0.000				2.249 11	5.249 11		0.000	2.329 110
м м	34	rpnss	SECTION A		36	36		α m	SEE
		CK055							
	Designed A.Cantwell		© Taylor Miller Pty Ltd					ET INDUSTRIAL EST	ATE
	Drawn A.Cantwell		These designs and drawings are the copyright of Taylor Miller Pty Ltd. The drawing shall not be reproduced or copied, in whole or part, without			Miller.	EARTHWORKS BAW BAW SHIRE (
	Checked N.Green		or copied, in whole or part, without the written permission of Taylor Miller Pty Ltd.		Taylor Miller Pty Lt ABN 96 153 508 199 6/82 Smith St, Warragul V	9	MASTER PLANNIN CROSS SECTIONS		
Principal Freeway Business Park P/L	Authorised K.Taylor	Scale @ A1 H1:100 V1:50 0 1 2 4	The contents of this drawing are electronically generated, are		info@taylormiller.com (03) 5622 0606 taylormiller.com.au	n.au	Drawing No. 1902 Sheet No. 06 of 12	27-MP-XS3	Rev A
PO Box 823 Warragul, VIC, 3820	Date September 2022	0 0.5 1 2 Coords: MGA Levels: AHD	confidential and may only be used for the purpose for which they are intended.	Engineering Design D		on Construction Managen		FOR APPROVAL	

•

	LEGEND — — — EXISTING SURFACE — — DESIGN LINE — — — FUTURE DESIGN LINE							
			 			~		
	DATUM RL104							
	DESIGN CENTRELINE	110.000					110.000	
	EXISTING SURFACE	110.835					110.752	
	CHAINAGE	382.329					4 00.000	
	DATUM RL104							
	DESIGN CENTRELINE	110.599	110.598					
	EXISTING SURFACE	110.263 1	 110.004					
	CHAINAGE	451.319 11	460.000 11					
		4	4			CROS	5 SECTION A	
						2.000		
•				•	•	•		
• •				•	•	•		
•				•	•	•		

•	•
•	•
A	INITIAL ISSUE

Principal Freeway Business Park P/L PO Box 823 Warragul, VIC, 3820

•

•

•

.

•

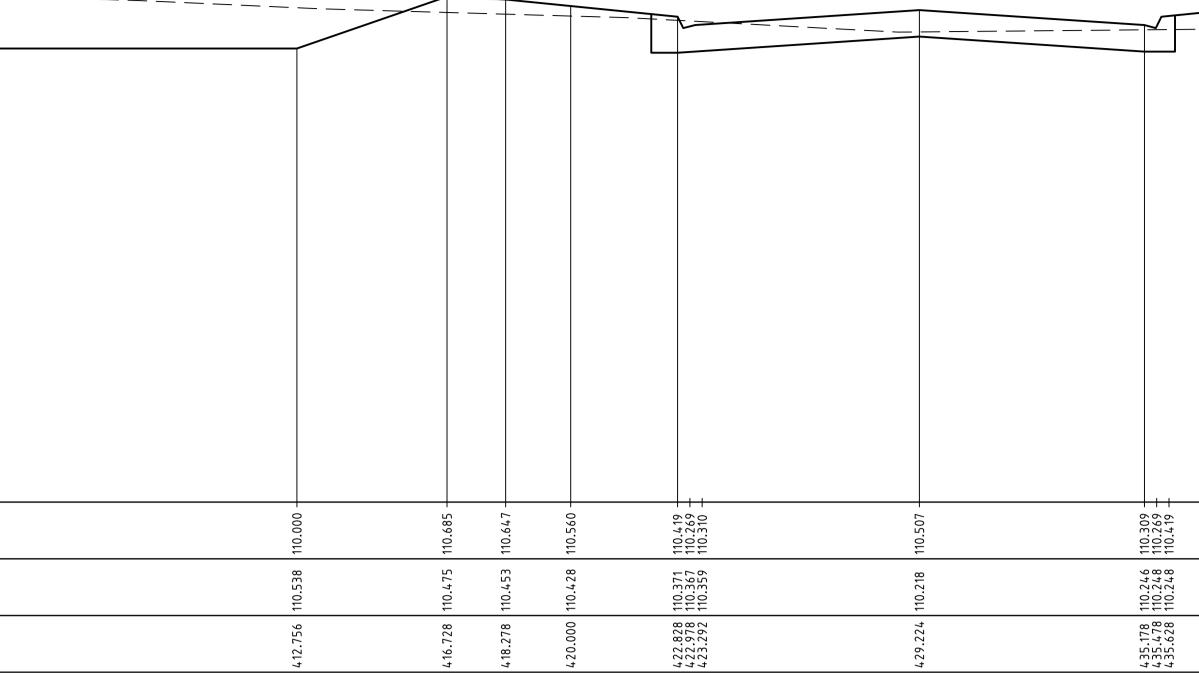
•

DATE DES/DFT APP'D

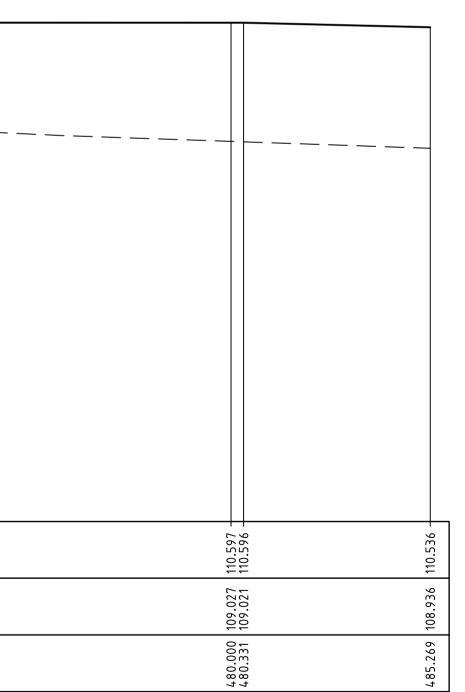
14.09.22 AC/AC KT

REVISION

KEN STEPHENS DRIVE



CROSS SECTION A



Designed A.Cantwell **TaylorMille** © Taylor Miller Pty Ltd ([])These designs and drawings are the copyright of Taylor Miller Pty Ltd. The drawing shall not be reproduced or copied, in whole or part, without the written permission of Taylor Drawn A.Cantwell Taylor Miller Pty Ltd ABN 96 153 508 199 Checked N.Green 6/82 Smith St, Warragul VIC 3820 Miller Pty Ltd. Scale @ A1 H1:100 V1:50 info@taylormiller.com.au The contents of this drawing are Authorised electronically generated, are confidential and may only be used for the purpose for which they are 0 1 2 (03) 5622 0606 K.Taylor 4 taylormiller.com.au 0 0.5 1 Date 2 Engineering Design | Development Coordination | Construction Management September 2022 intended. Coords: MGA Levels: AHD

WEST

110.270			110.263 110.599
		110.289	110.263
440.000	0 7 7 7 7 7 7 7 7 7 7 7 7 7 7 7 7 7 7 7	445.674 110.289	451.319

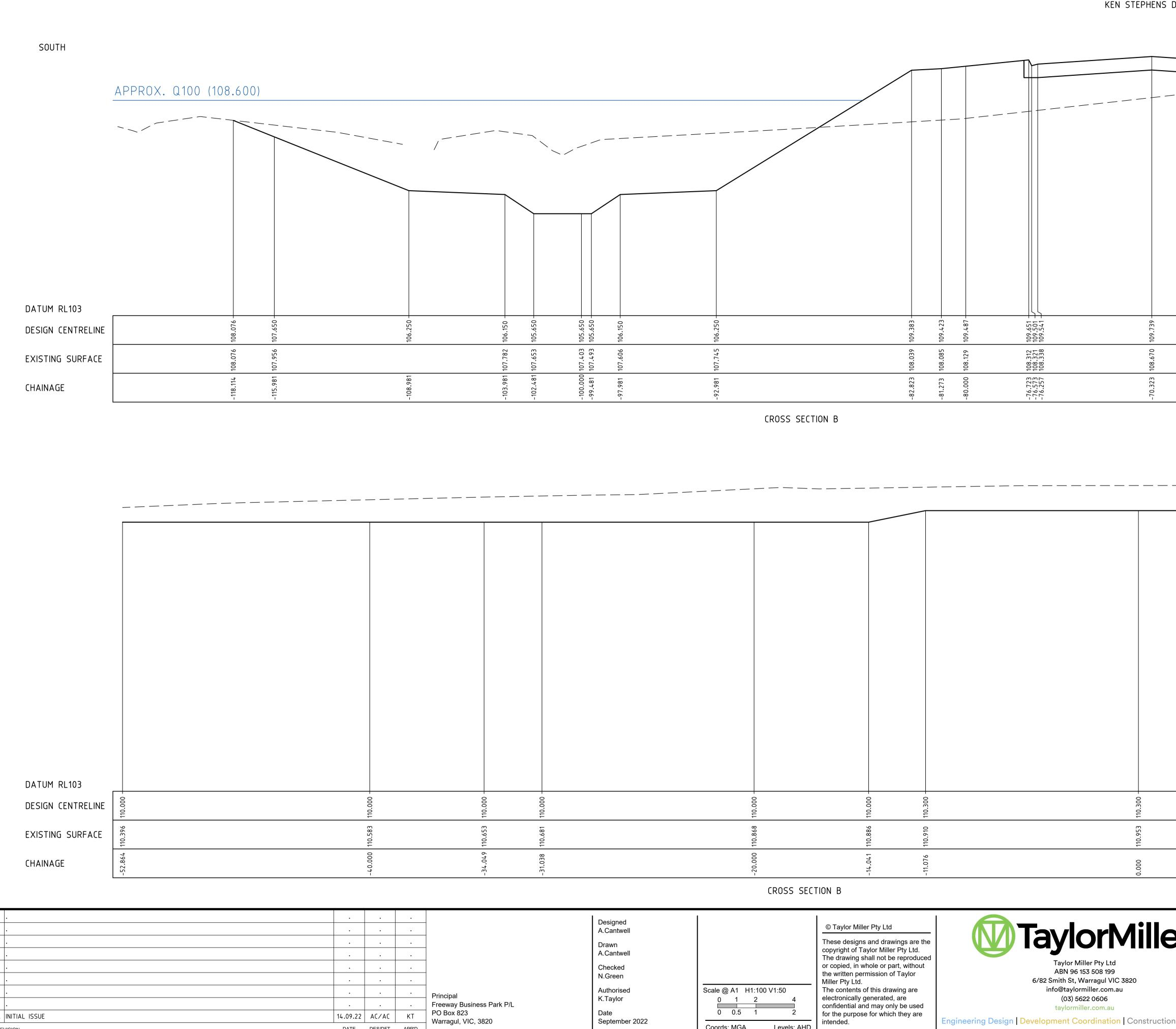
>	

WILLS STREET INDUSTRIAL ESTATE

EARTHWORKS BAW BAW SHIRE COUNCIL MASTER PLANNING CROSS SECTIONS - 4

Drawing No. 19027-MP-XS4 Sheet No. 07 of 12

FOR APPROVAL



14.09.22 AC/AC KT

DATE DES/DFT APP'D

ls str	•	•
7 - wills		•
work\19027	А	INITIAL ISSUE
work	RE	VISION

2			0
	0000.011	2 2	110.300
	10.910		110.953
- 20.000	- 14.04.1	2. 	0.000
	. '	·	-

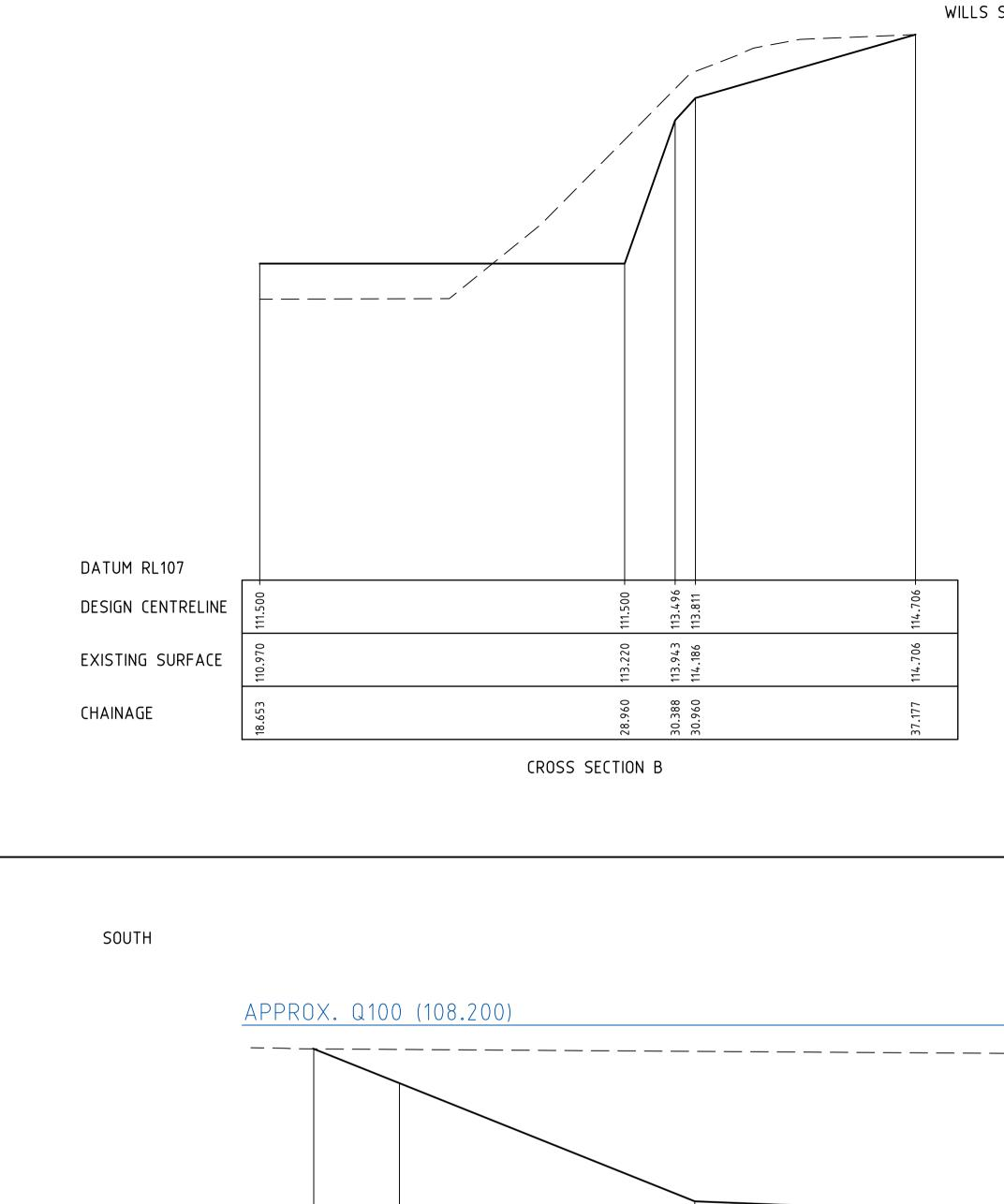
Designed A.Cantwell		© Taylor Miller Pty Ltd	
Drawn A.Cantwell		These designs and drawings are the copyright of Taylor Miller Pty Ltd. The drawing shall not be reproduced	
Checked		or copied, in whole or part, without	Taylor Miller Pty Ltd ABN 96 153 508 199
N.Green		the written permission of Taylor Miller Pty Ltd.	6/82 Smith St, Warragul VIC 3820
Authorised	Scale @ A1 H1:100 V1:50	The contents of this drawing are	info@taylormiller.com.au
K.Taylor	0 1 2 4	electronically generated, are	(03) 5622 0606
Date	0 0.5 1 2	confidential and may only be used for the purpose for which they are	taylormiller.com.au
September 2022	Coords: MGA Levels: AHD	intended.	Engineering Design Development Coordination Construction

-64.384 109.019 109.541 -64.076 109.037 109.501 -63.923 109.047 109.651		-60.000 109.279 109.847 -59.373 109.518 109.878	-57.823 110.165 109.917	-55.765 110.319 110.000	-52.864 110.396 110.000
					3 110.970 111.500
110.300	111.500				111.500
1					110.970
-	-64.384 109.019 -64.384 109.019 -63.923 109.047			-64.384 109.017 -65.3923 109.017 -65.3923 109.017 -65.3923 109.017 -59.373 109.017 -59.373 109.116	

on Management

FOR APPROVAL







107.865 -	107.381 -	105.712 -
107.865	107.857	107.830
-162.419	-160.000	-151.654

612

14

107

.654

112

05.

6

107

<u>د</u>

ഗ

112

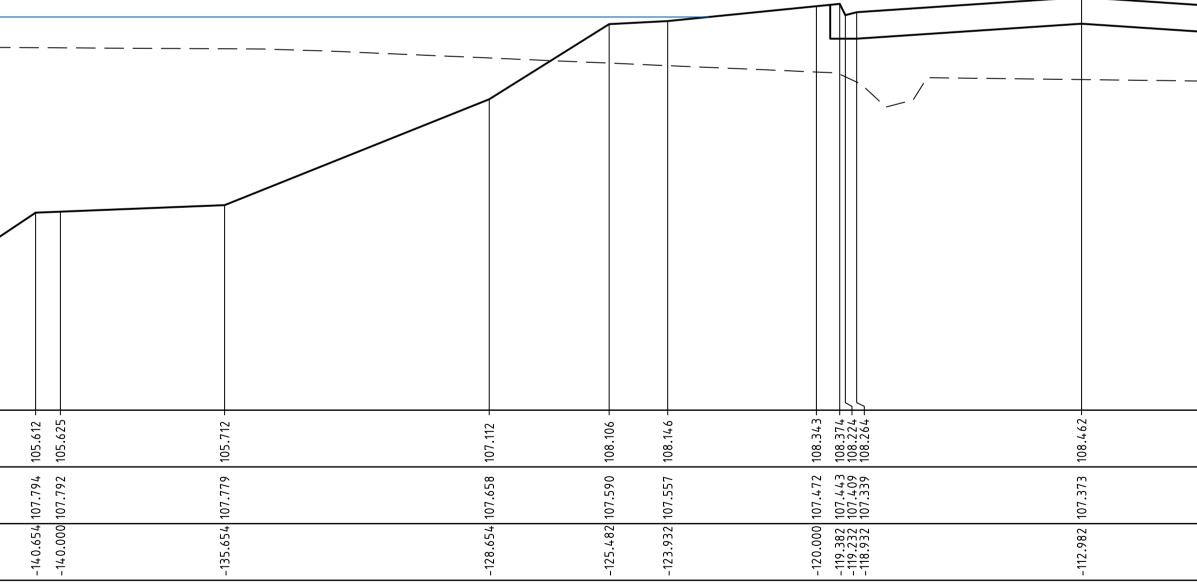
99

07.

Ň

•		•	•	•	
		•	•	•	
•		•	•	•	
•		•	•	•	
•		•	•	•	
•	•		•	•	
•		•	•	•	Principal
•	•	•	•	•	Freeway Business Park P/L
Α	INITIAL ISSUE	14.09.22	AC/AC	КT	PO Box 823 Warragul, VIC, 3820
RE	VISION	DATE	DES/DFT	APP'D	

KEN STEPHENS DRIVE



CROSS SECTION C

Designed A.Cantwell		© Taylor Miller Pty Ltd	
Drawn A.Cantwell		These designs and drawings are the copyright of Taylor Miller Pty Ltd. The drawing shall not be reproduced	TaylorMiller .
Checked		or copied, in whole or part, without	Taylor Miller Pty Ltd ABN 96 153 508 199
N.Green		the written permission of Taylor Miller Pty Ltd.	6/82 Smith St, Warragul VIC 3820
Authorised	Scale @ A1 H1:100 V1:50	The contents of this drawing are	info@taylormiller.com.au
K.Taylor	0 1 2 4	electronically generated, are	(03) 5622 0606
Date	0 0.5 1 2	confidential and may only be used for the purpose for which they are	taylormiller.com.au
September 2022	Coords: MGA Levels: AHD	intended.	Engineering Design Development Coordination Construction Mana

EGEND
– – – EXISTING SURFACE
DESIGN LINE
– – – FUTURE DESIGN LINE

					SHEET 19027-MP-XS7 FOR CONTINUATION
108.264	108.602	108.64.0	100 71E	217.801	(-MP-)
107.336 107.334 107.333	107.280	107.255 107.254 107.237			EET 19.
-107.032 -106.532 -106.582	-102.032	-100.490 -100.482 -100.000	07 / 70	- 70.400 	SEE SH

WILLS STREET INDUSTRIAL ESTATE
EARTHWORKS
BAW BAW SHIRE COUNCIL

MASTER PLANNING CROSS SECTIONS - 6

Drawing No. 19027-MP-XS6 Sheet No. 09 of 12

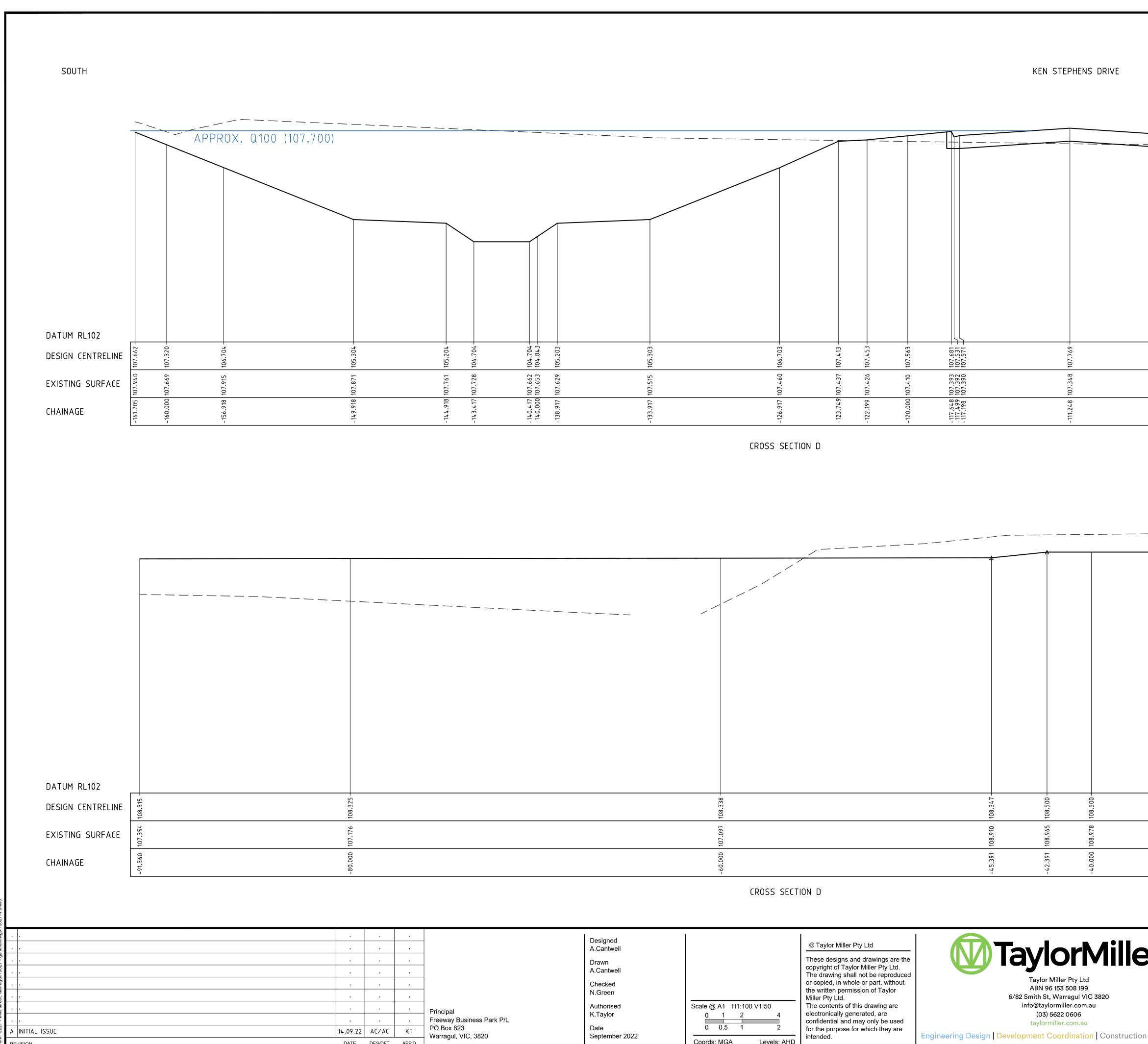
on Management

FOR APPROVAL

LEGEND — — EXISTING SURF. — DESIGN LINE — — FUTURE DESIGN					
					NATON
DATUM RL103		3.715	9.200	.200	CONTIN
EXISTING SURFACE	2	7.228 108	7.705 105	0 2 0	O × FOR
CHAINAGE		80.000 10	66.189 10 60.000 10	4 0.000	25.545 SEE BEL
DATUM RL103					
DESIGN CENTRELINE	4 109.25(0 109.4 0		8 109.40 110.087 6 112.376	
EXISTING SURFACE	6 109.26 00 109.26 00 109.26 00 109.29 00 109.29 00 109.29 00 109.29 00 109.29 00 109.31 00 00 00 00 00 00 00 00 00 00 00 00 00	109.32		0 111.502 3 112.37	
CHAINAGE		و Ross s	SECTION C	20.00	
 . A INITIAL ISSUE 	Image: September 2022 Designed Image: Designed A.Cantwell Image: Designed A.Cantwell Image: Designed Drawn Image: Designed A.Cantwell Image: Designed Checked Image: Designed N.Green Image: Designed Authorised Image: Designed KT	Scale @ A1 H1:100 V1:50 0 1 2 4 0 0.5 1 2 Coords: MGA Levels: AHD	© Taylor Miller Pty Ltd These designs and drawings are the copyright of Taylor Miller Pty Ltd. The drawing shall not be reproduced or copied, in whole or part, without the written permission of Taylor Miller Pty Ltd. The contents of this drawing are electronically generated, are confidential and may only be used for the purpose for which they are intended. © Taylor Miller Pty Ltd ABN 96 153 508 199 6/82 Smith St, Warragul VIC 3820 info@taylormiller.com.au (03) 5622 0606 taylormiller.com.au	MASTER PLANNING CROSS SECTIONS - 7 Drawing No. 19027-MP-XS7 Rev A Sheet No. 10 of 12

	/			
71		109.200		109.200 +
001				109.
		107.705	108.99	
	2	6 	0 0	0
	-07.207	-66.189	- 60.000	-40.000
	,	•	·	1

109.400 -	109.400 -	110.087	112.376	
109.320	109.488	111.502		
000.	7.712	0.000	. (653	2



REVISION

DATE DES/DFT APP'D

/				
108.338 -	108.347 -	108.500 -	108.500 -	
107.097	108.910	108.965	108.978	
-60.000	-45.391	-42.391	-40.000	

Designed A.Cantwell		© Taylor Miller Pty Ltd	
Drawn A.Cantwell		These designs and drawings are the copyright of Taylor Miller Pty Ltd. The drawing shall not be reproduced	
Checked		or copied, in whole or part, without	Taylor Miller Pty Ltd
N.Green		the written permission of Taylor	ABN 96 153 508 199 6/82 Smith St, Warragul VIC 3820
Authorised	Scale @ A1 H1:100 V1:50	Miller Pty Ltd. The contents of this drawing are	info@taylormiller.com.au
K.Taylor	0 1 2 4	electronically generated, are	(03) 5622 0606
Date	0 0.5 1 2	confidential and may only be used	taylormiller.com.au
September 2022	Coords: MGA Levels: AHD	for the purpose for which they are intended.	Engineering Design Development Coordination Construction

		DES	ISTING SURFACE SIGN LINE
		FU ⁻	TURE DESIGN LINE
80,00		<u>د</u>	15
-105.298 107.335 107.570 -104.998 107.335 107.570 -104.848 107.335 107.680	-100.298 107.337 107.907 -100.000 107.338 107.915 -98.748 107.223 107.946 -98.588 107.266 107.961	-94.747 107.348 108.315	-91.360 107.354 108.315
			-21.265 107.900 108.500
er.	WILLS STREET INDUSTR EARTHWORKS BAW BAW SHIRE COUNCIL MASTER PLANNING CROSS SECTIONS - 8	(IAL EST	ATE
ion Management	Drawing No. 19027-MP-XS8 Sheet No. 11 of 12 FOR APPR		Rev A

•

FOR APPROVAL

DATUM RL102					
DESIGN CENTRELINE	108.500	108.500			
EXISTING SURFACE	107.900	109.084			
CHAINAGE		-20.000			


.

		•	•	
		•	•	
	· ·	•	•	
		•	•	-
		•	•	-
		•	•	-
	· ·	•	•	Principal
	· ·	•	•	Freeway Business Park P/L
A INITIAL ISSUE	14.09.22	AC/AC	КT	PO Box 823 Warragul, VIC, 3820
REVISION	DATE	DES/DFT	APP'D	

	×	
108 500	108.500	108.500
108 RE2	108.333 108	107.994 108
	20.000	23.608

Designed A.Cantwell Drawn A.Cantwell Checked N.Green Authorised K.Taylor Date September 2022	Scale @ A1 H1:100 V1:50 0 1 2 4 0 0.5 1 2 Coords: MGA Levels: AHD	© Taylor Miller Pty Ltd These designs and drawings are the copyright of Taylor Miller Pty Ltd. The drawing shall not be reproduced or copied, in whole or part, without the written permission of Taylor Miller Pty Ltd. The contents of this drawing are electronically generated, are confidential and may only be used for the purpose for which they are intended.	Image: Construction of the system Taylor Miller Pty Ltd ABN 96 153 508 199 6/82 Smith St, Warragul VIC 3820 Info@taylormiller.com.au (03) 5622 0606 taylormiller.com.au Construction Market
---	---	---	---

_	
	LEGEND
	— — — EXISTING SURFACE
· ·	DESIGN LINE
· ·	



er.

WILLS STREET INDUSTRIAL ESTATE EARTHWORKS

BAW BAW SHIRE COUNCIL MASTER PLANNING CROSS SECTIONS - 9

Drawing No. 19027-MP-XS9 Sheet No. 12 of 12

Management

FOR APPROVAL