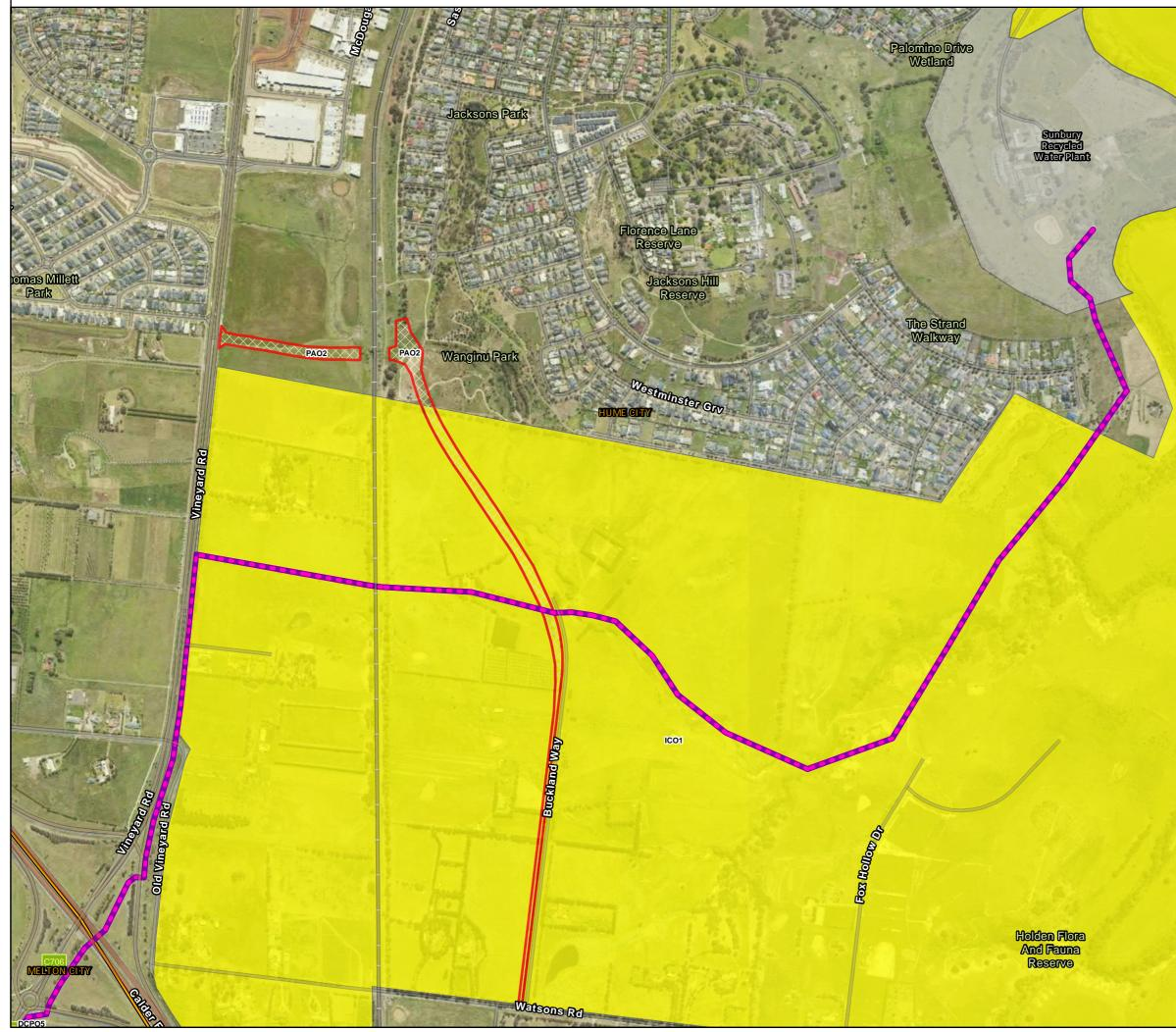
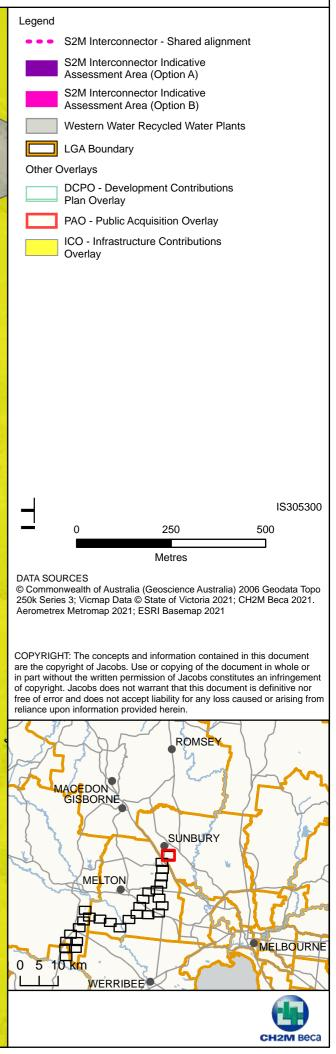
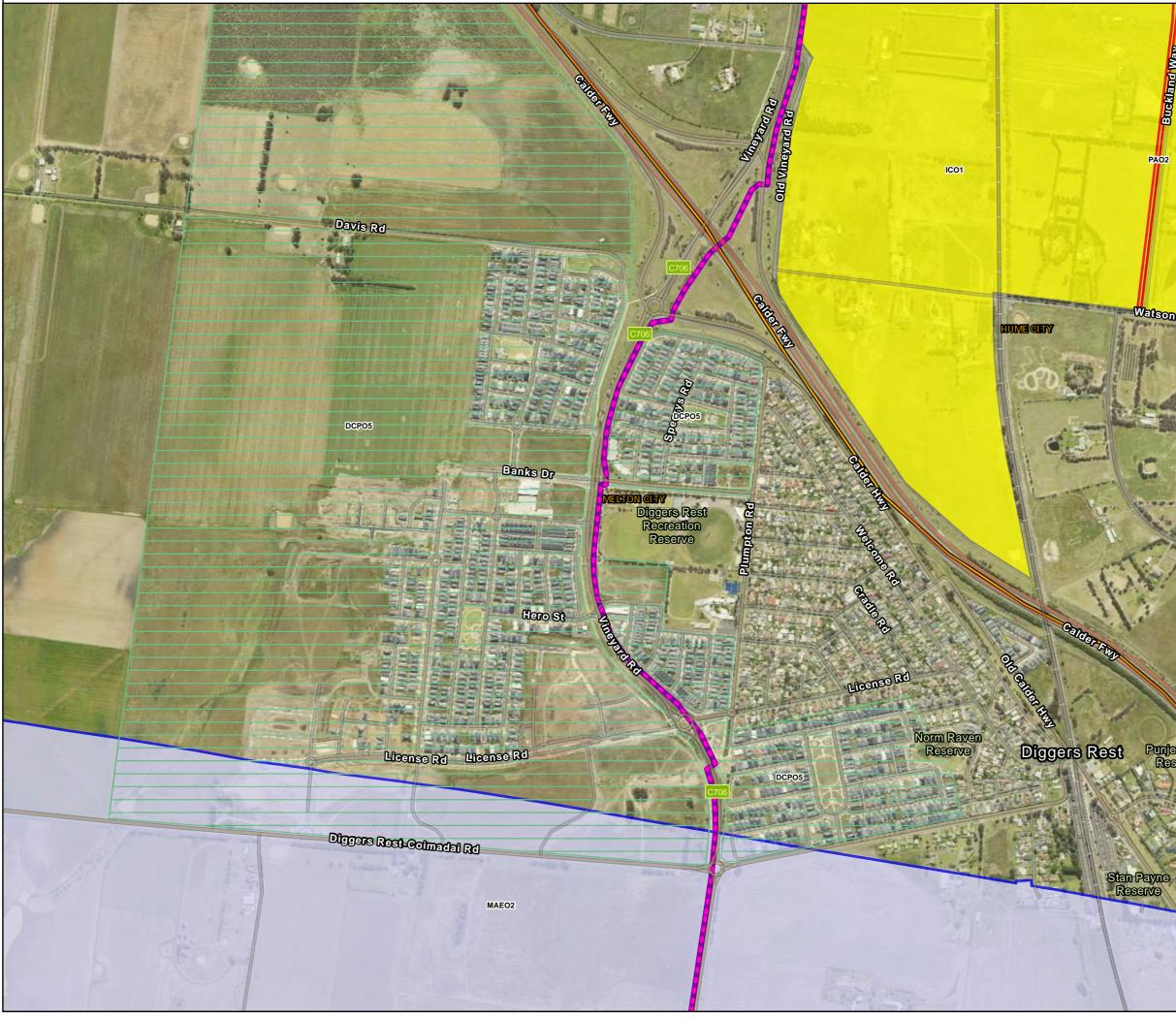
## Other Overlays: Map 1 of 28




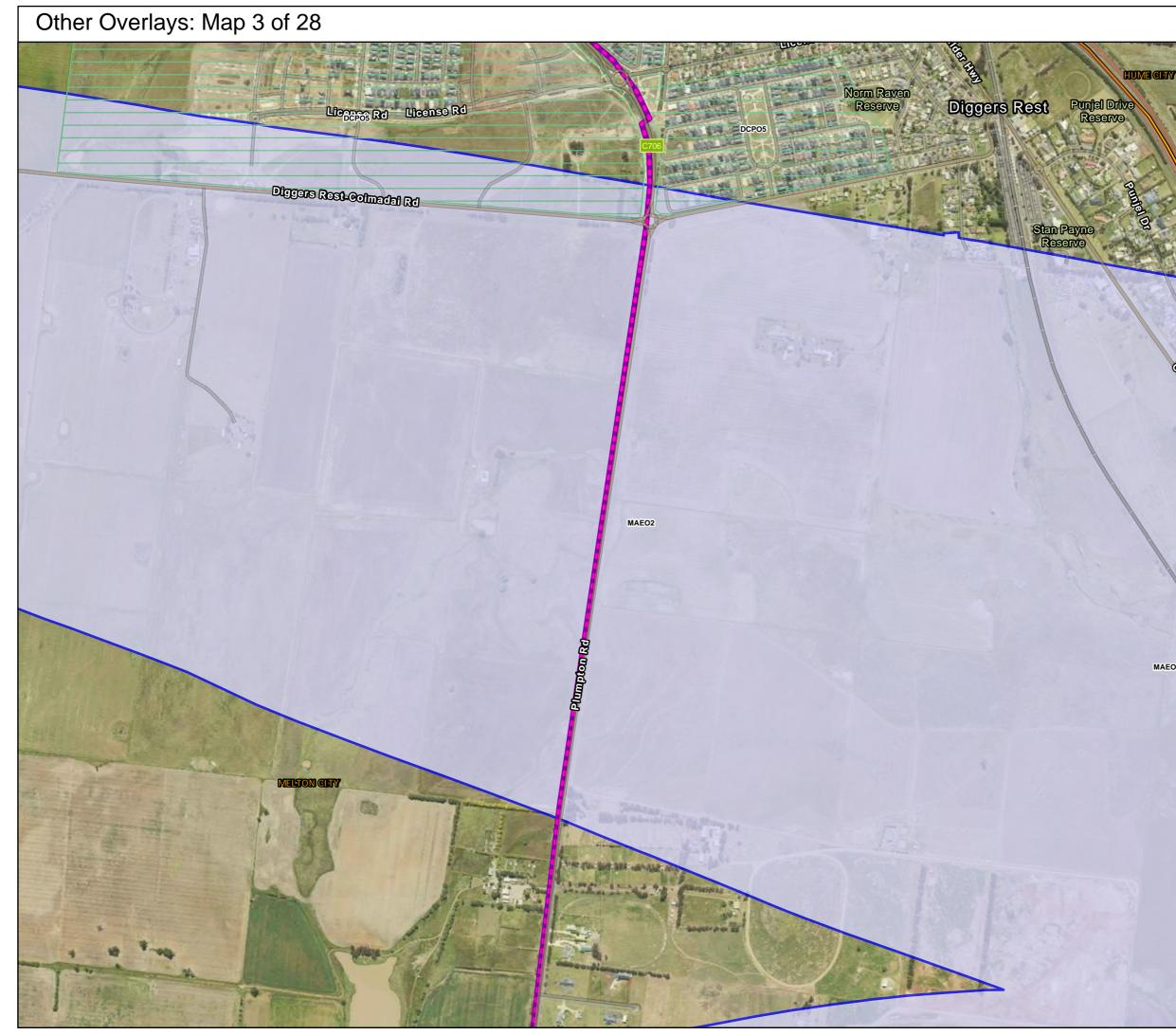


## Other Overlays: Map 2 of 28

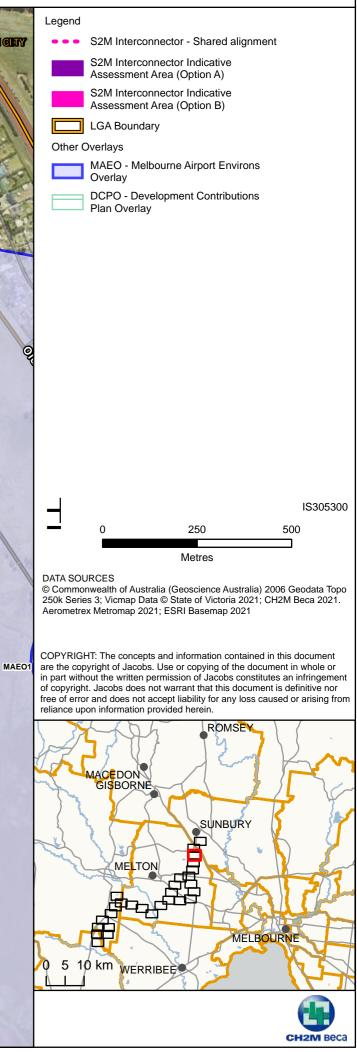


 $Path: J: IE\Projects\03\_Southern\IA314600\WIN\Spatial\ArcPro\IA3146XX\_WIN\_Working\IA314600\_WIN\_Working.aprx$ 

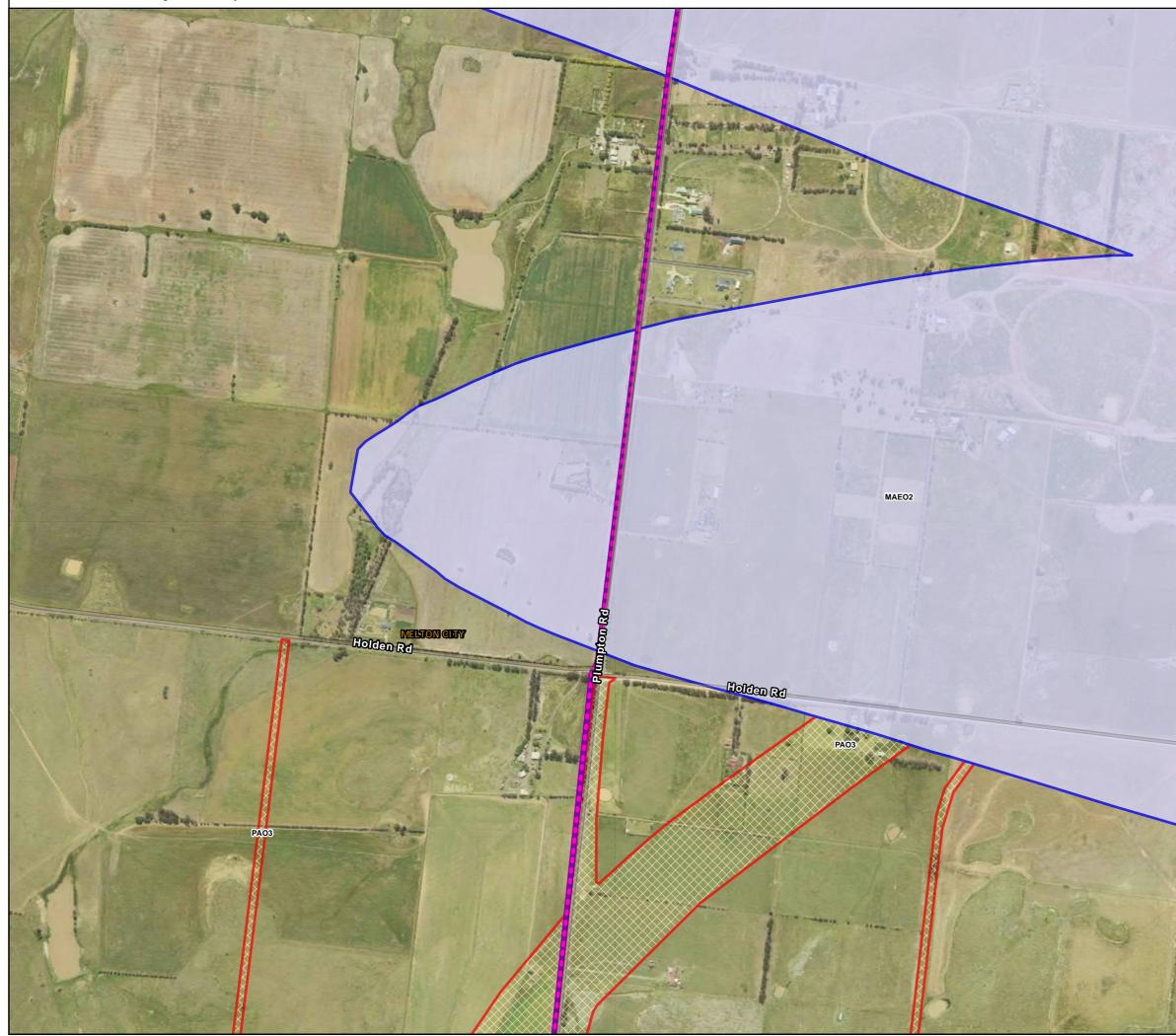




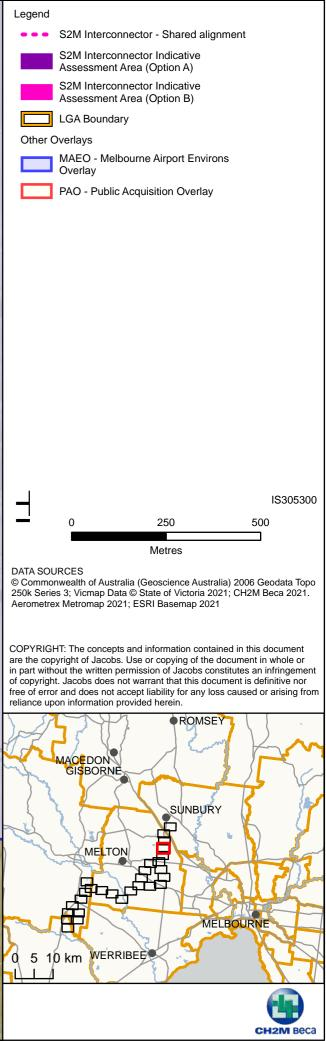
 $Path: J: \label{eq:point} Path: J: \label{$ 



Other Overlays: Map 4 of 28



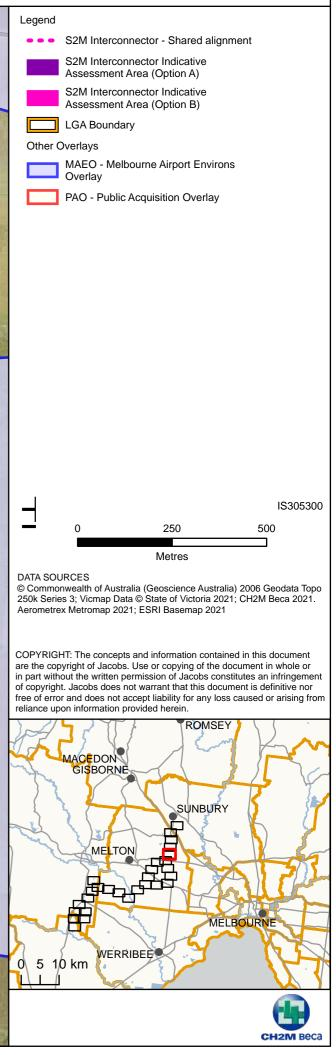
Path: J:\/E\Projects\03\_Southern\IA314600\WIN\Spatial\ArcPro\IA3146XX\_WIN\_Working\IA314600\_WIN\_Working.aprx



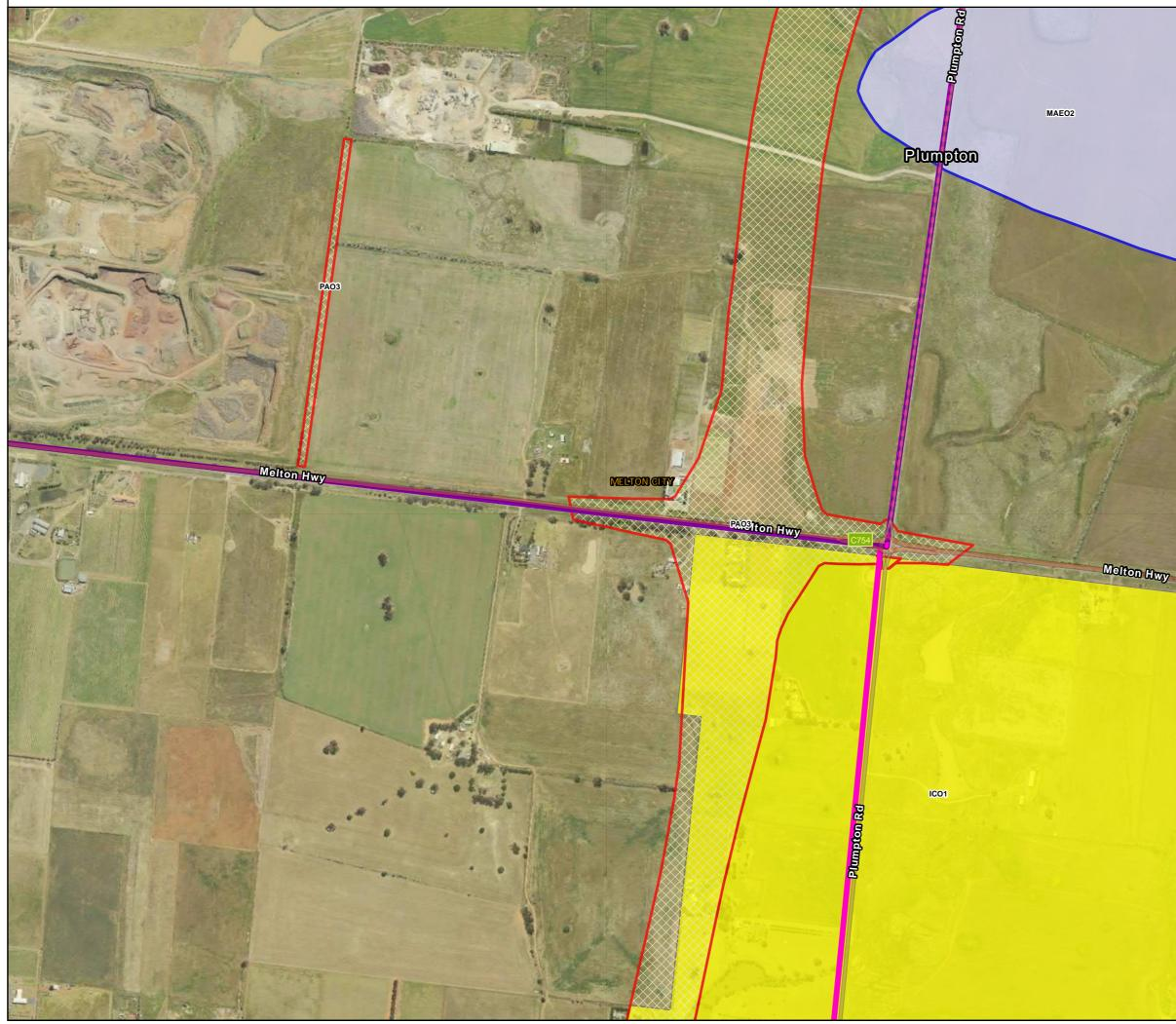
## Other Overlays: Map 5 of 28



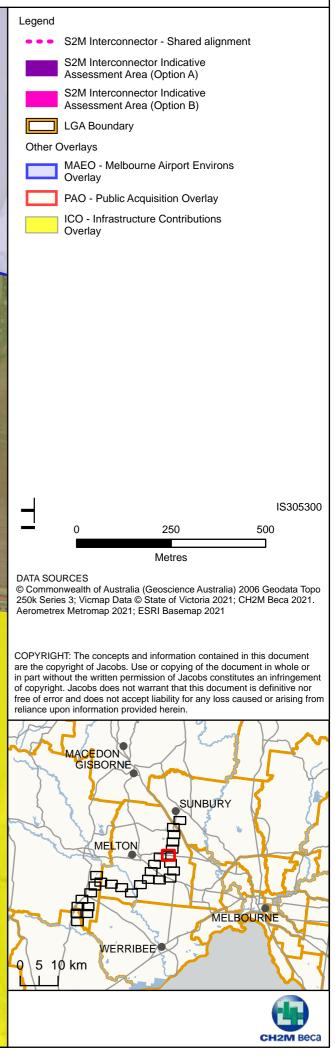
 $Path: J: \label{eq:likelihood} Path: J: \label{eq:likelihood} Southern \label{eq:likelihood} WIN \label{eq:likelihood} Southern \label{eq:likelihood} VIN \label{eq:likelihood} Southern \label{eq:likelihood} Southern \label{eq:likelihood} VIN \label{eq:likelihood} Southern \label{eq:likelihood} Southern \label{eq:likelihood} VIN \label{eq:likelihood} Southern \label{eq:likelihood} Souther$ 



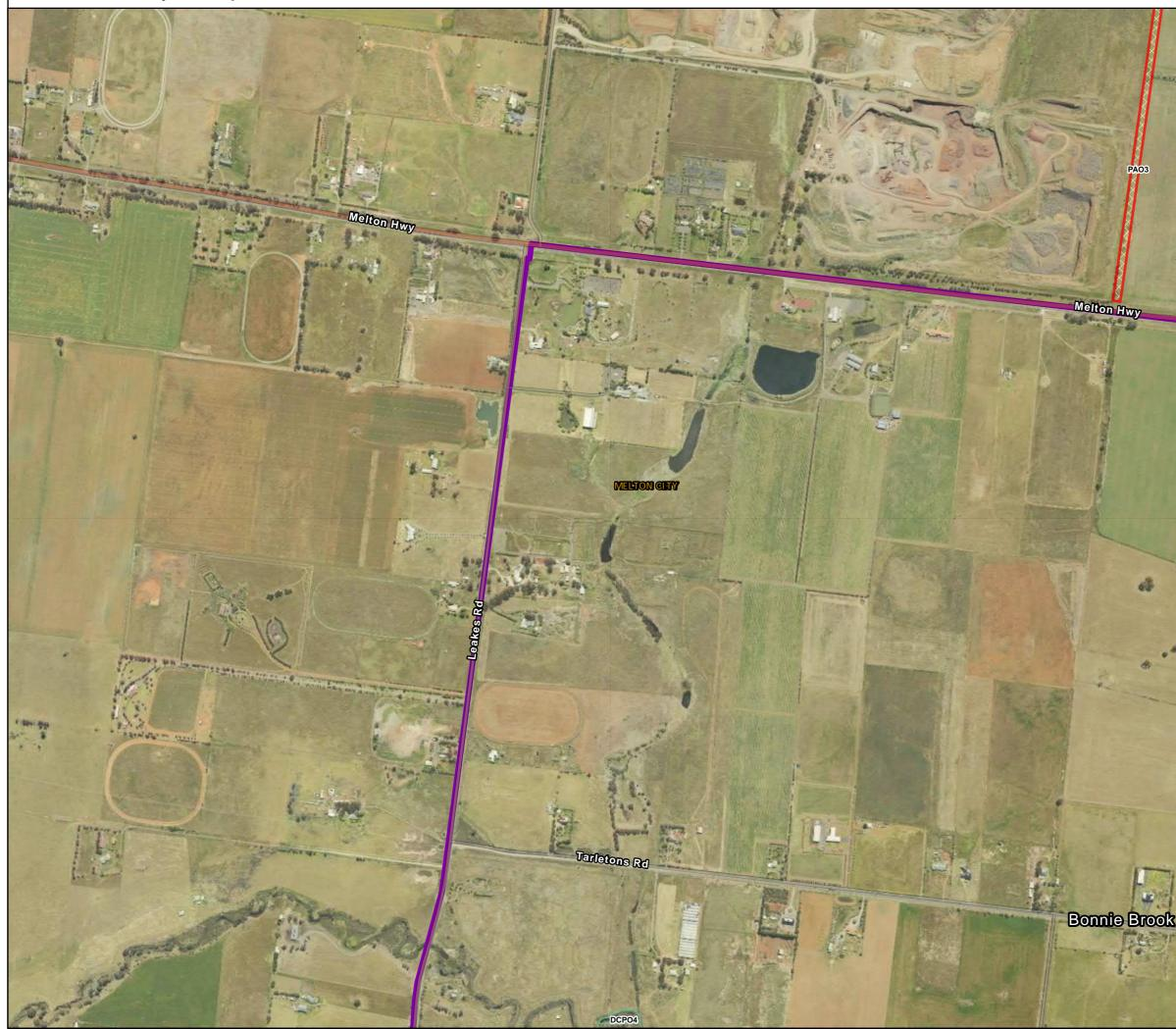
## Other Overlays: Map 6 of 28



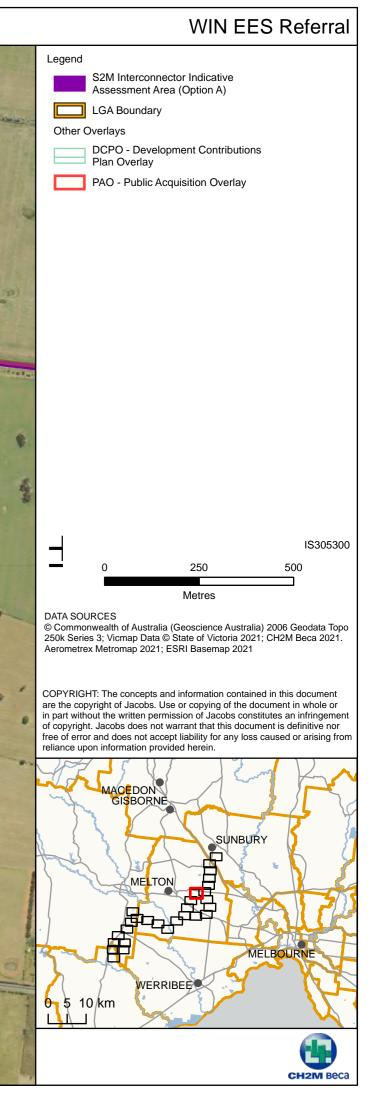
 $Path: J: IE\Projects\03\_Southern\IA314600\WIN\Spatial\ArcPro\IA3146XX\_WIN\_Working\IA314600\_WIN\_Working\arx$ 



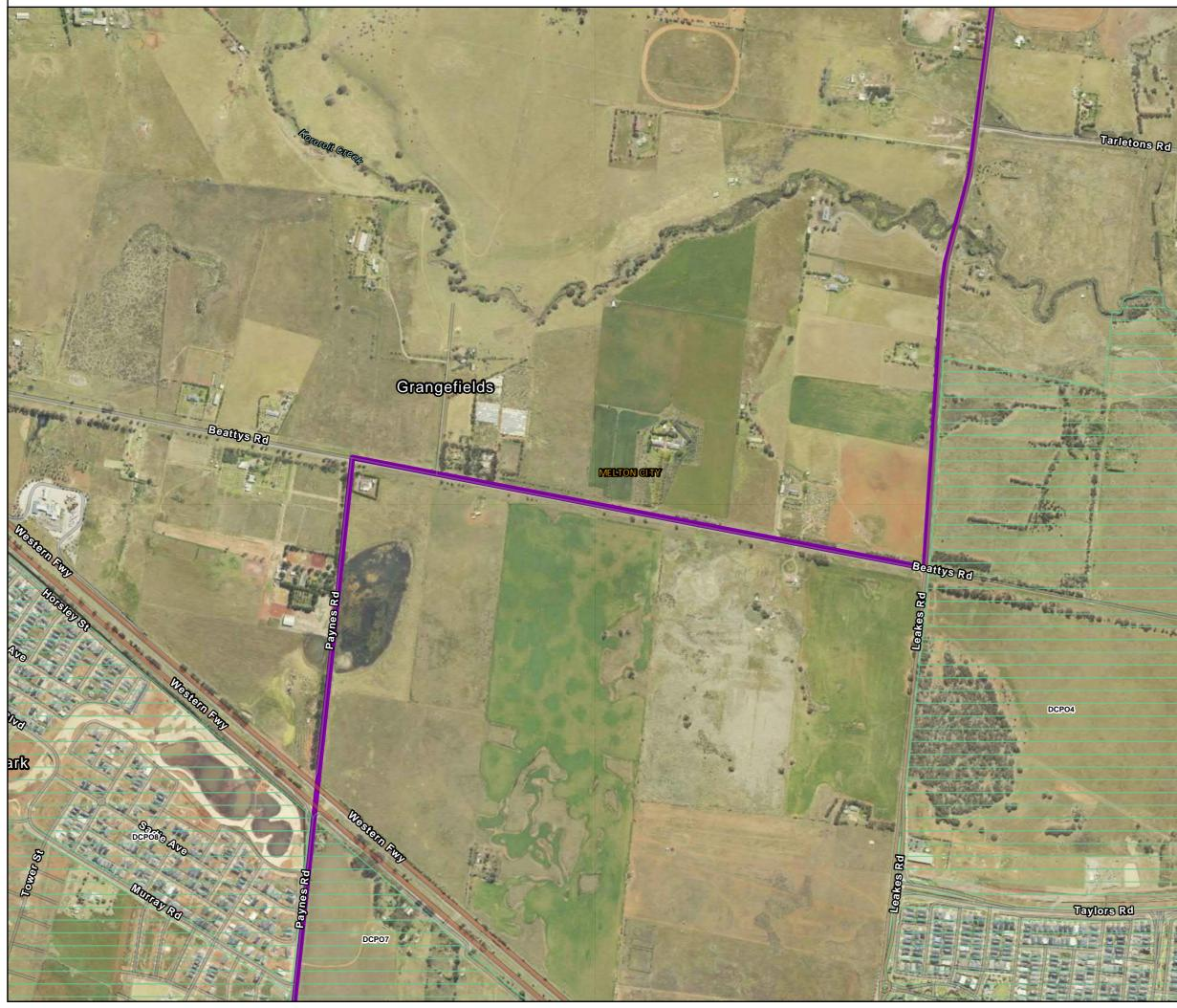
Other Overlays: Map 7 of 28



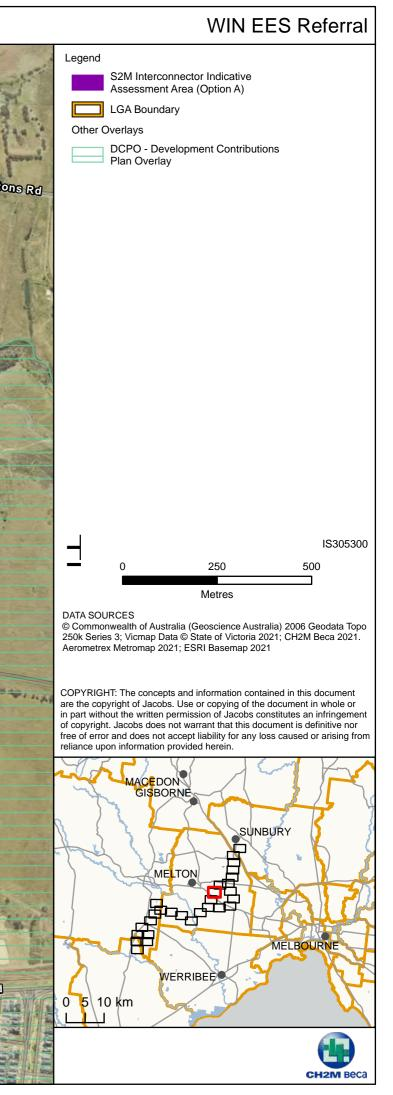
 $Path: J: IE\Projects\03\_Southern\IA314600\WIN\Spatial\ArcPro\IA3146XX\_WIN\_Working\IA314600\_WIN\_Working\arx$ 



## Other Overlays: Map 8 of 28



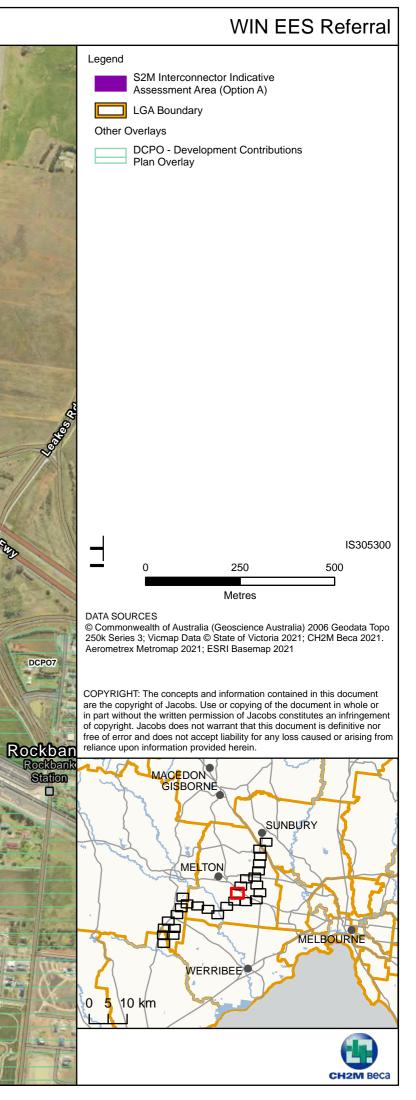
Path: J:\IE\Projects\03\_Southern\IA314600\WIN\Spatial\ArcPro\IA3146XX\_WIN\_Working\IA314600\_WIN\_Working.aprx



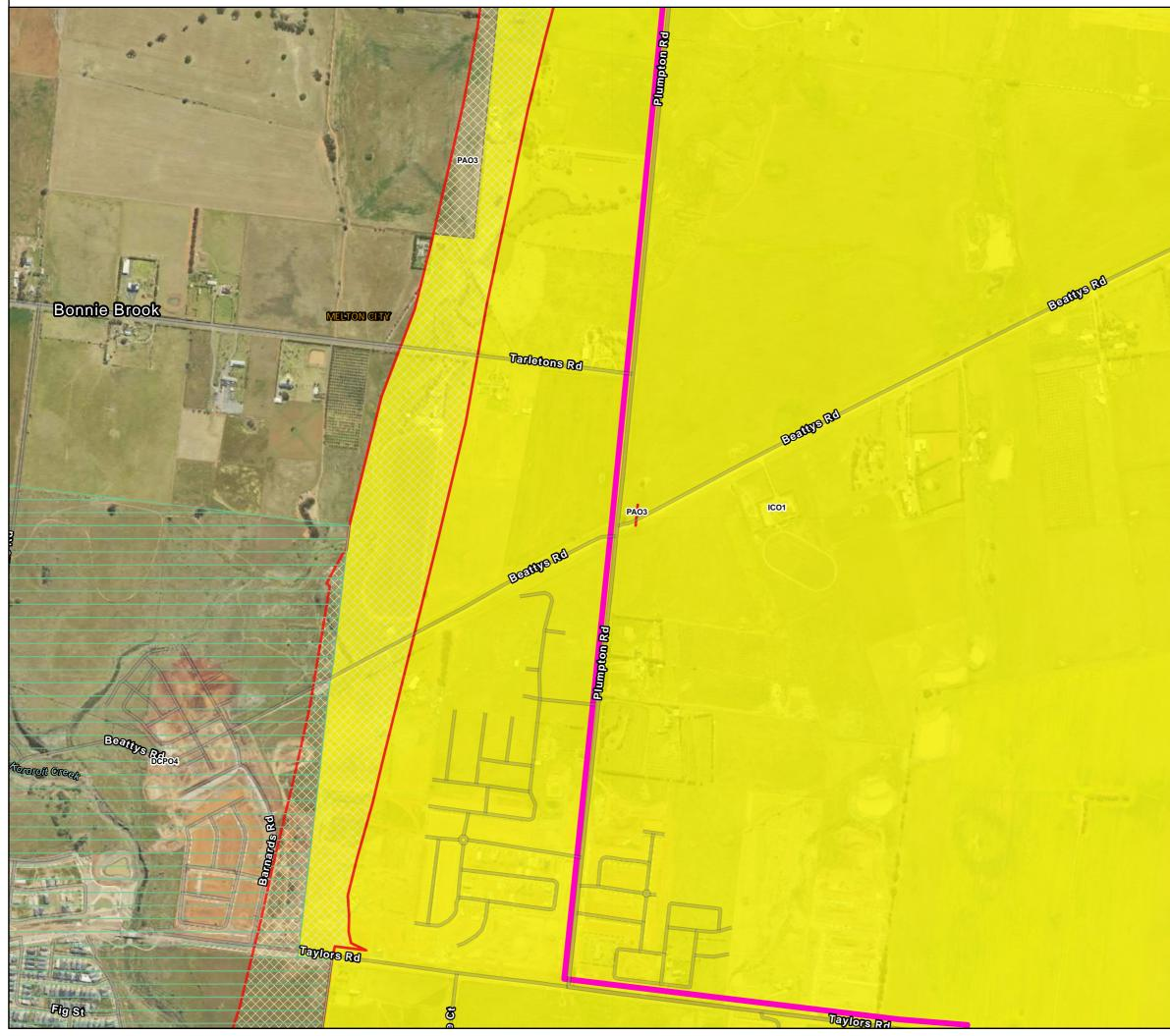




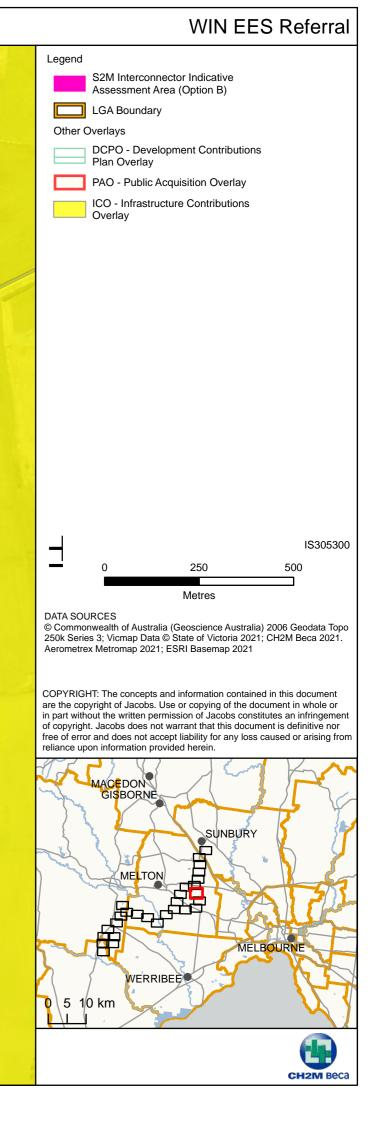
Path: J:\IE\Projects\03\_Southern\IA314600\WIN\Spatial\ArcPro\IA3146XX\_WIN\_Working\IA314600\_WIN\_Working.aprx

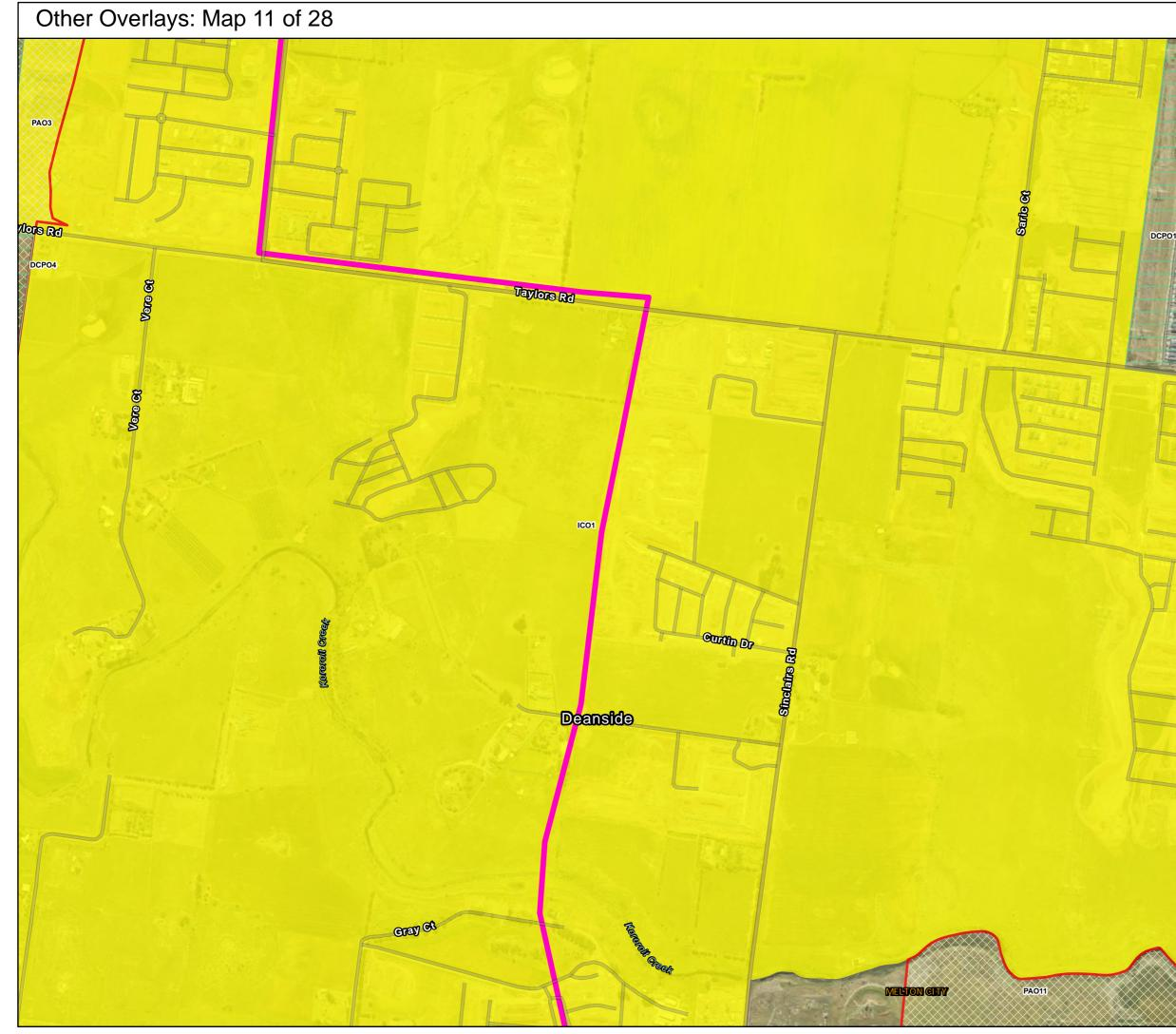


## Other Overlays: Map 10 of 28

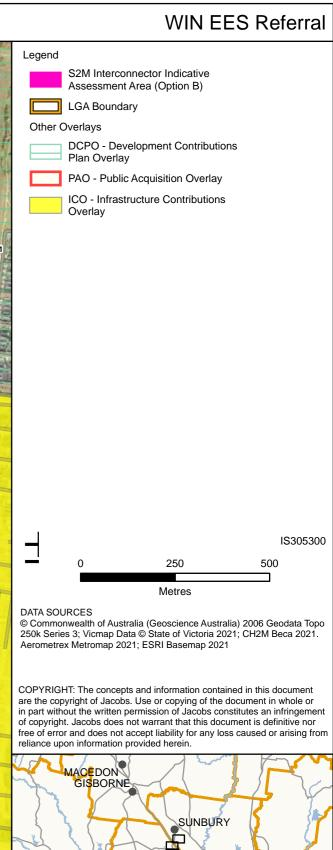


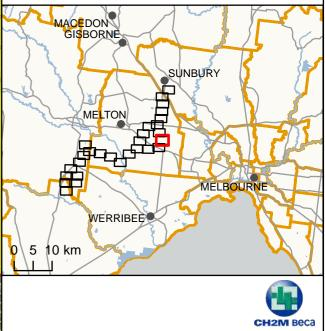
 $Path: J: IE\Projects\03\_Southern\IA314600\WIN\Spatial\ArcPro\IA3146XX\_WIN\_Working\IA314600\_WIN\_Working.aprx$ 





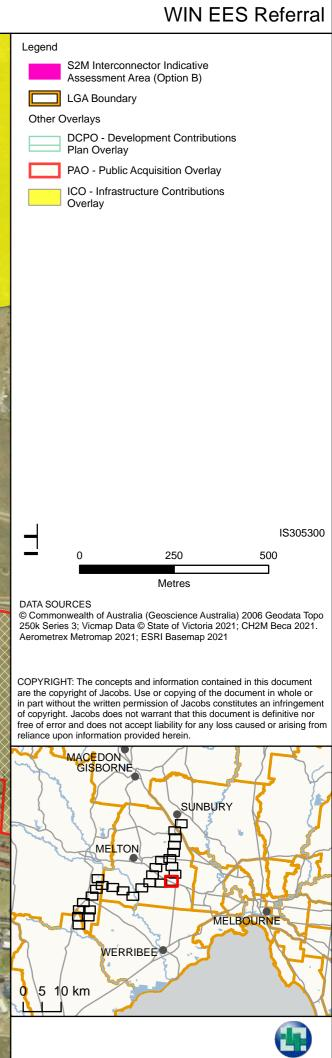
 $Path: J: \label{eq:likelihood} Path: J: \label{eq:likelihood} Southern \label{eq:likelihood} WIN \label{eq:likelihood} Southern \label{eq:likelihood} VIN \label{eq:likelihood} Southern \label{eq:likelihood} Southern \label{eq:likelihood} VIN \label{eq:likelihood} Southern \label{eq:likelihood} Southern \label{eq:likelihood} VIN \label{eq:likelihood} Southern \label{eq:likelihood} Souther$ 



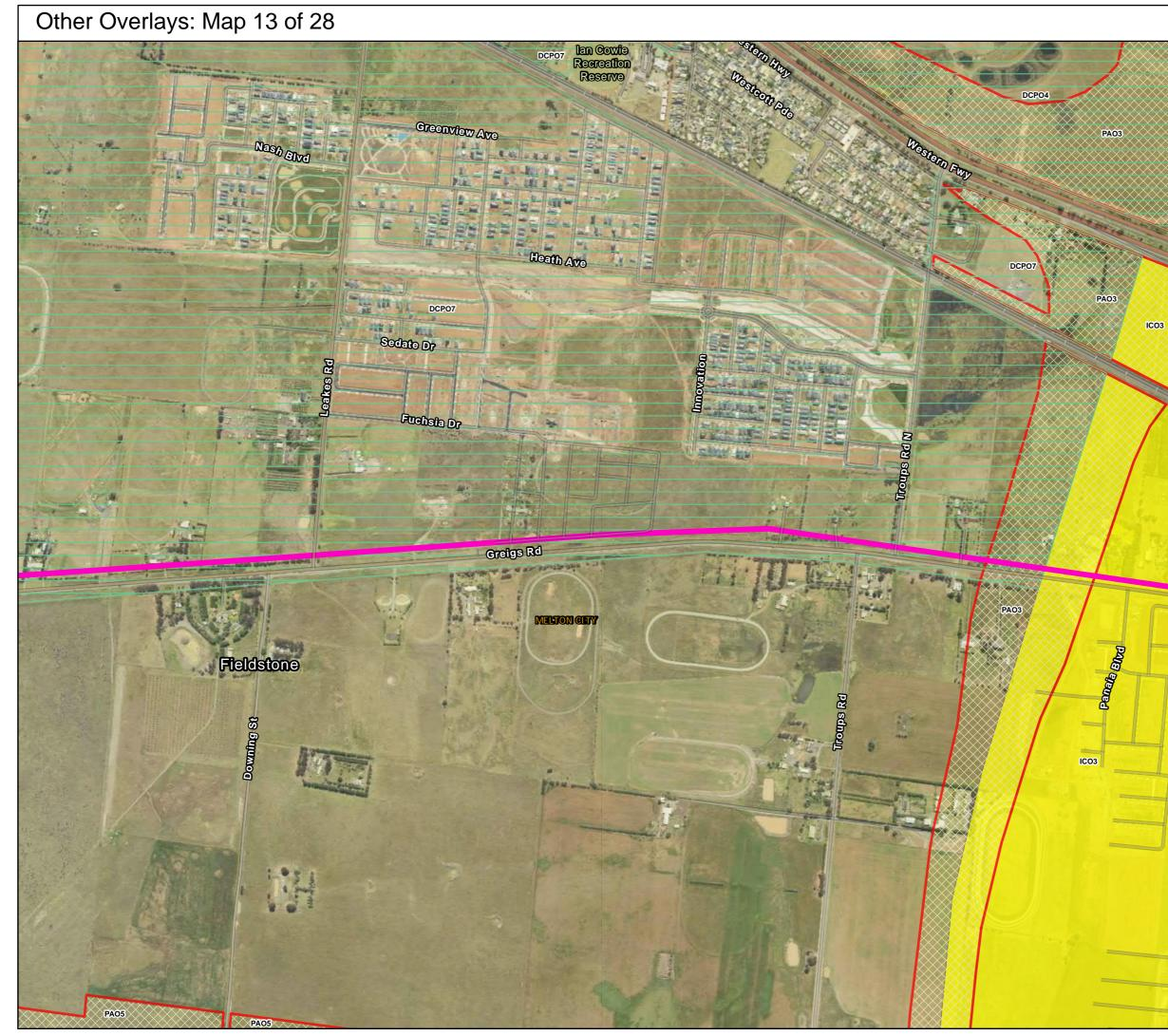


## Other Overlays: Map 12 of 28






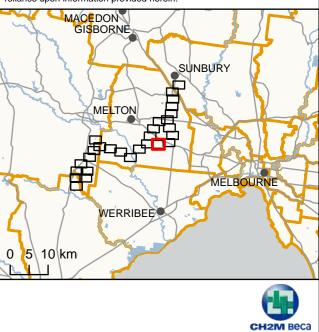
СН2М Веса



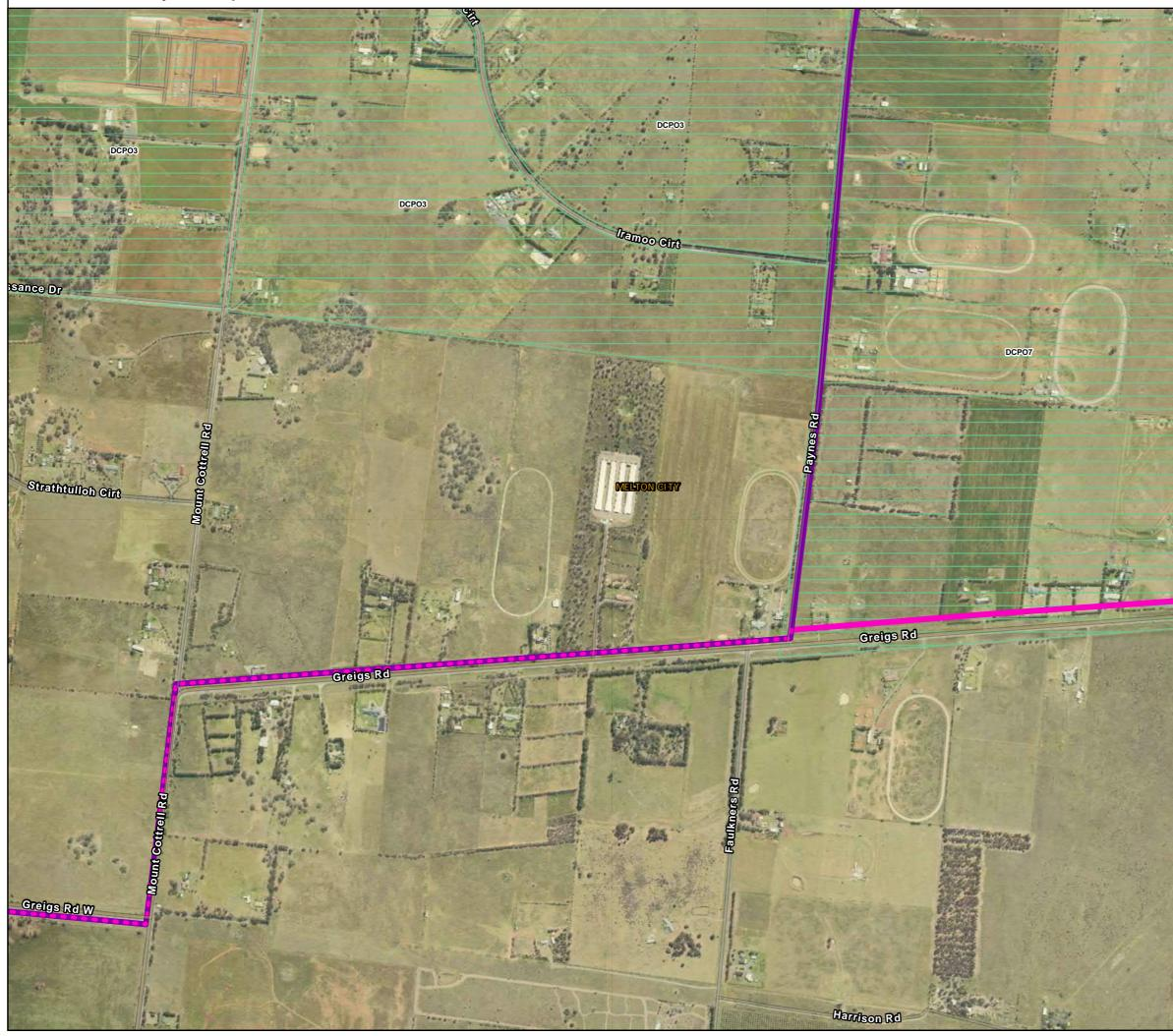
 $Path: J: IE\Projects\03\_Southern\IA314600\WIN\Spatial\ArcPro\IA3146XX\_WIN\_Working\IA314600\_WIN\_Working\arx$ 




COPYRIGHT: The concepts and information contained in this document are the copyright of Jacobs. Use or copying of the document in whole or in part without the written permission of Jacobs constitutes an infringement of copyright. Jacobs does not warrant that this document is definitive nor free of error and does not accept liability for any loss caused or arising from reliance upon information provided herein.



Other Overlays: Map 14 of 28



Path: J:\IE\Projects\03\_Southern\IA314600\WIN\Spatial\ArcPro\IA3146XX\_WIN\_Working\IA314600\_WIN\_Working.aprx



1

