Attachment 1 Maps

Figure 1 Kerang Lakes general locatiion



Figure 2 Kerang Lakes – local setting



Figure 3Kerang Lakes – aerial oblique showing general features (looking north)

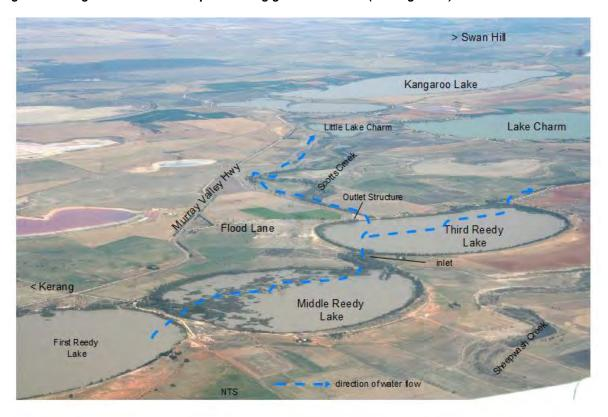


Figure 4 Third Reedy Lake – main features of proposal



Figure 5 Third Reedy Lake – area inundated at 74.56 (full), 74.0 (full phase 2), 73.2



Third Reedy Lake Area inundated (approx) purple 74.56 mAHD Yellow 74.0 mAHD Orange 73.2 mAHD

Figure 6 Kerang Lakes - land use

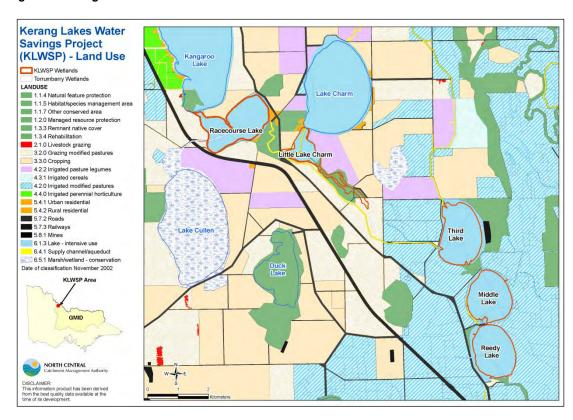


Figure 7: Gannawarra Planning Scheme - PCRZ Overlay around Third Reedy Lake

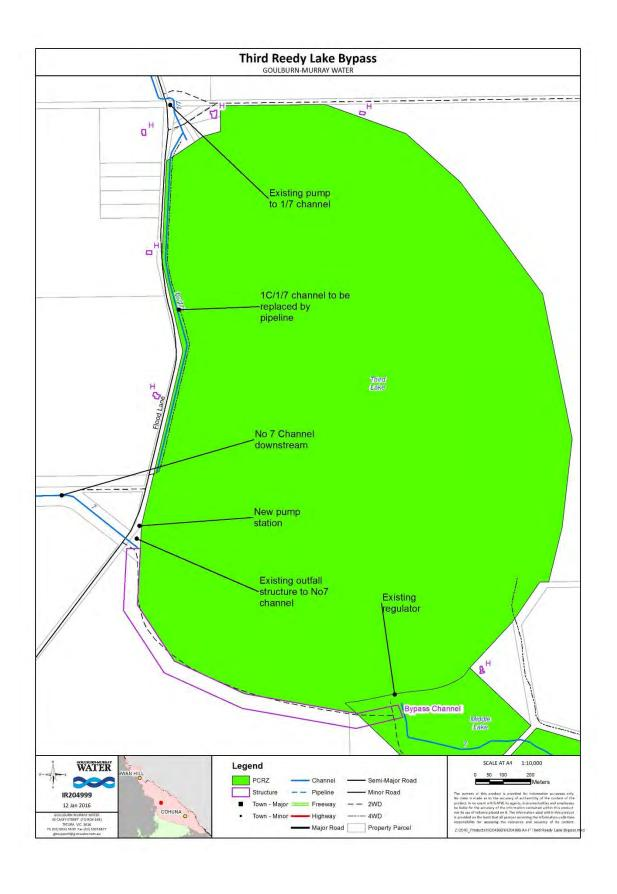


Figure 8: Gannawarra Planning Scheme – Environmental Significance Overlay (ESO3) around Third Reedy Lake



Figure 9: Gannawarra Planning Scheme – Land Subject to Inundation Overlay (LSIO) around Third Reedy Lake

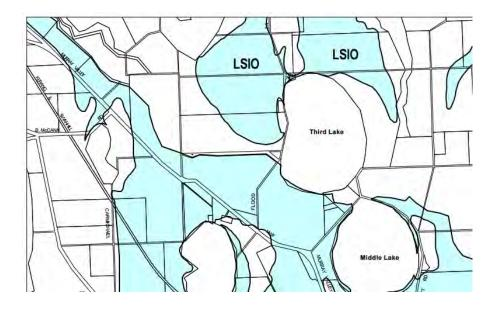


Figure 10: Gannawarra Planning Scheme – Rural Floodway Overlay (RFO) around Third Reedy Lake

